

URBAN FORESTRY BOARD Agenda

520 E. Cascade Avenue - PO Box 39 - Sisters, Or 97759 | ph.: (541) 549-6022 | www.ci.sisters.or.us

Monday, February 12, 2024 – 3:00 P.M.

The Urban Forestry Board (UFB) is accessible to the public in person in the City Council Chambers at 520 E. Cascade Avenue, Sisters, OR 97759 and via the following Zoom link:

https://us02web.zoom.us/j/86583783172?pwd=d2crUUFqUXZnT0lBemhKdjQ4RG5NUT09

Passcode: 140324

- 1. CALL TO ORDER & ROLL CALL
- 2. NEW BOARD MEMBER INTRODUCTIONS
- 3. DETERMINATION OF VICE CHAIR
- 4. APPROVAL OF MINUTES
 - A. December 11, 2023 Regular Meeting
- 5. VISITOR COMMUNICATION If speaking in-person, please use the Visitor Communication Sign-In form at the meeting. Written communication can be submitted for the record to jdumanch@ci.sisters.or.us. Written communication and requests to speak via Zoom must be received by 1:00 PM on the day of the meeting.

6. BOARD BUSINESS

- A. Consideration of recommendation to remove storm damaged Ponderosa Pine at East Portal. City Forester
- **B.** Consideration of recommendation to remove two dead Ponderosa Pines at East Portal. City Forester
- 7. OTHER BUSINESS Miscellaneous Issues or For the Board's Information (FYI only) and Specific to Trees in Public Rights-of-Way and Parks. City Forester's Use of Their Professional Authority/Discretion.
 - A. 325 S Ash St Leaning and Decayed Cottonwood (emergency removal).
 - **B.** 385 E Jefferson Ave, Ponderosa Pine Fork, Lean, and Decline.
 - C. Leaning Ponderosa Pines at 325 and 540 S Pine St.
 - **D.** Leaning Ponderosa Pine near 275 N Cedar St.
 - **E.** Dead Ponderosa Pine near 1001 E Cascade Ave.

This agenda is also available via the Internet at www.ci.sisters.or.us. The meeting location is accessible to persons with disabilities. Requests for an interpreter for the hearing impaired or for other disability accommodations should be made at least 48 hours before the meeting by contacting Kerry Prosser, City Recorder at kprosser@ci.sisters.or.us Pursuant to ORS 192.640, this agenda includes a list of the principal subjects anticipated to be considered at the above referenced meeting; however, the agenda does not limit the ability of the Council to consider or discuss additional subjects. This meeting is subject to cancellation without notice.

November 14, 2022 Page 2

8. BOARD MEMBER COMMENTS

9. ADJOURN

Pursuant to ORS192.460, this agenda includes a list of the principal subjects anticipated to be considered at the above referenced meeting; however, the agenda does not limit the ability of the Urban Forestry Board to consider additional subjects. Meetings are subject to cancellation without notice.

This meeting is open to the public and interested citizens are invited to attend. This is an open meeting under Oregon Revised Statutes, not a community forum; audience participation is at the discretion of the Board. The meeting may be audio taped. The meeting place is handicapped accessible. Those needing assistance should contact the City Recorder two (2) days in advance of the meeting.

Executive Sessions are not open to the public: however, members of the press are invited to attend.

The City of Sisters is an Equal Opportunity Provider

Urban Forestry Board (UFB)

Regular Meeting Minutes Monday, December 11, 2023

Board Members Present:

Patrick Burke, Chair Marcus Peck, Vice Chair Therese Kollerer

Staff Present:

Paul Bertagna, Public Works Director Dan Galecki, City Forester Jackson Dumanch, Public Works Project Coordinator

Absent:

Rebecca Green Gary Ross, Councilor

1. Call to Order & Roll Call

Chair Burke called the Monday, December 11, 2023, regular meeting to order at 3:02 PM. Staff confirmed a quorum was present.

2. Approval of Minutes

Chair Burke directed the Board to the November 13, 2023, draft meeting minutes. Board Member Peck made a motion to approve. Board Member Kollerer noted one typo, Project Coordinator Dumanch made the correction. Board Member Kollerer made a motion to approve the minutes as adjusted. Vice Chair Peck seconded. Motion passed unanimously, 3-0.

3. Visitor Communications

Chair Burke note there was no visitor communication.

4. Board Business

A. Consideration of recommendation to remove dead Ponderosa Pine near intersection of N Pine St and W Barclay Dr.

Chair Burke read the agenda item into the record. City Forester Galecki reviewed their report noting that the tree is in decline and beyond saving, recommending removal. Chair Burke asked for comments from the Board, there were none. Burke mentioned trees having been removed in the development, anticipates more trees being lost due to the nearby construction, and wondered how many trees are in the right-of-way surrounding the development. Vice Chair Peck asked if an autopsy could be performed on the tree. Galecki stated that no blue stain could be found during his inspection and suggested he be contacted if the arborist removing the tree notices any symptoms. Director Bertagna noted a utility crossing in one of the images near the tree and suggested that could have contributed to the tree's decline. Peck made a motion to remove the tree, Board Member Koller seconded. Motion passed, 3-0.

Chair Burke mentioned the decline of several trees in the development. Galecki stated that the developer had a good initial plan for saving trees, however the construction results in declining trees and commended them for their efforts in preserving trees. Burke mentioned a large tree that had been removed near a construction site. Kollerer noted that the tree was supposed to have been preserved. Kollerer stated they visited the site after the tree had been removed and measured a section of the tree that remained and measured a diameter of 42 inches. Kollerer continued by providing background information, stating that the developer was working with the City on preserving the tree, but the tree had been removed. Kollerer asked if an age of between 200 and 300 years was accurate for that tree, stating it may have been one of the five oldest trees in the development. Burke stated they were unaware of the communication between City and developer. Kollerer noted that the tree was marked on plans to be preserved, but the developer was concerned over the vicinity of the tree to the foundation and the settling that could occur if the tree should die. Kollerer stated they contacted the developer regarding the removed tree, adding the developer apologized for the removal but provided reasons for removal. Peck added that the tree was not in the public right-of-way. Kollerer added that there is another private tree that is very large and marked for preservation but has concerns over the developer's ability to preserve the tree. Galecki added that preserved trees have green flagging and those with blue flagging could potentially be preserved, those without flagging are planned for removal. Galecki asked if the removed tree was originally marked for removal. Bertagna stated that it was marked green. Galecki was surprised. Bertagna added that the developer was fined \$500.00 by Code Enforcement because they did not have permission to remove the tree. Galecki wished that a conversation could have been had. Bertagna stated that they were bound by the Development Code. Galecki stated they would have liked to have been involved. Bertagna stated that the City would have liked to have been involved.

B. Consideration of recommendation to remove dead Lodgepole Pine at 296 E Tyee Dr.

Chair Burke read the agenda item into the record. City Forester Galecki reviewed their report noting the tree is in a cluster of live and healthy Ponderosa Pines. Galecki suspected pine beetle. Galecki also noted that removal may be technical due to the tight cluster of trees. Chair Burke asked if the tree would have to be climbed. Galecki did not think climbing would be required nor safe, but some control would be required. Burke asked if the estimated cost would be for another organization to perform the removal, Galecki confirmed that to be the case. Board Member Kollerer stated they visited the site and agreed that the tree should be removed. Kollerer made a motion to remove the tree, Board Member Peck seconded. Motion Passed, 3-0.

C. Declining Ponderosa Pine at 725 E Coyote Springs Rd. Chair Burke read the agenda item into the record before asking City Forester Galecki to update the Board on the condition of the tree. Galecki stated that the tree was alive, but the top was dead, and no sign of blue stain was found. Galecki added that the tree has a slight lean to it. Galecki stated that though topping of trees is sometime recommended, he did not recommended that treatment for this tree. Galecki noted sap holes indicating insects. Galecki recommended removal considering the existing conditions. Board Member Kollerer and Chair Burke stated they would defer to Galecki's judgement. Director Bertagna added that the tree has shown further signs of decline since Galecki had visited the tree. Vice Chair Peck made a motion to remove the tree. Board Member Kollerer seconded. Motion passed, 3-0.

5. Other Business

A. Tree City 2023 review - Staff

Project Coordinator Dumanch directed the Board to the informational page provided in the packet regarding the City's Tree City 2023 recognition year application. Dumanch reviewed the four requirements for gualification. Dumanch reviewed the City's 2023 expenditures for urban forestry, noting that the City exceeded the minimum requirement of \$2 per capita, spending \$27 per capita. Dumanch added that much of that was due to the Hazardous Fuels Reduction Project and that if one were to not consider that project the ratio would have been \$7 per capita. Dumanch then highlighted the number of trees planted and removed during the 2023 calendar year, which the City is required to provide in the annual application. Dumanch stated that 167 trees were planted, 24 trees removed by Board approval, and 300 trees removed as part of the Hazardous Fuels Reduction Project. Dumanch concluded by stating that the 2023 recognition year application had been submitted. Dumanch asked if there were any questions from the Board. Board Member Kollerer stated that it was great to have the summary and asked about the community tree ordinance and how that related to the recent ordinance concerning private trees. Dumanch stated that the ordinance that satisfied that requirement was the ordinance relating to public trees. Kollerer asked for more clarification, Dumanch stated they would verify. Director Bertagna suggested it the recent ordinance might not qualify as it would be difficult to verify activity concerning private trees. Bertagna added that the trees removed for the fuels reduction project were mostly small trees. Kollerer asked about the number of planted trees. Bertagna stated that the number included trees planted by the City and developments in the public right-of-way or on public property. Bertagna asked Dumanch about the Management costs and if that reflected the work done by City Forester Galecki. Dumanch stated they would have to investigate the specifics and added they believed it was indeed concerning the City Forester. Bertagna added that the City does not factor City staff time in the budgetary breakdown of urban forestry. Chair Burke asked if the City tracks tree removal performed by staff. Bertagna stated that such situations are few and not tracked in that regard rather by departments such as streets and water and added that most approved removals are performed by the City's contracted arborist. Burke asked about the cost of removals regarding the fuels reduction project. Bertagna stated that the cost of removals for the fuels reduction project was separate from the Board-approved removals. Dumanch stated that Ordinance 516 was the ordinance he referenced as being required for Tree City and that it related to the Urban Forestry Board and public trees.

6. Board Member Comments

Chair Burke asked for comments from the Board. There were none.

7. Adjourn

Chair Burke adjourned the meeting at 3:28 PM.

RE:	East Portal Park Storm Damaged Ponderosa Pine, 1/17/2024
	Jackson Dumach, Public Works Project Coordinator
COPY:	Paul Bertagna, Public Works Director
	Forester
FROM:	Dan Galecki, Spindrift Forestry Consulting, SAF CF, City of Sisters Urban
TO:	Urban Forestry Board

INTRODUCTION:

An observation has been made about one severely damaged Ponderosa Pine near the pedestrian path and Hwy 20 ROW

BACKGROUND & FINDINGS:

A large sized 40 inch damaged Ponderosa Pine has been found at the East Portal Park. A significant portion of the forked upper bole has fallen near the pedestrian path and the ROW of Hwy 20, on the north edge of the park.



Photos show the hidden defects within the fork. Interior rot has weakened the area near the forked top, and caused the catastrophic failure.



FISCAL IMPACT: Loss of urban ROW trees depletes the overall forested city-scape. Estimated cost of removal is between \$1000 and \$1250 for the pine.

ACTION REQUESTED / RECOMMENDATION:

Recommendation is to entirely remove this particular tree. The proximity near the path and Hwy, and the hazardous state of the remaining rot and weakness in the fork is not sustainable or acceptable.

Collaborative efforts and additional outreach to ODOT is recommended because of questionable ROW ownership based on the location. Furthermore, traffic closure and clean up is technical and will have to be organized.



Urban Forestry Board
Dan Galecki, Spindrift Forestry Consulting, SAF CF, City of Sisters Urban
Forester
Paul Bertagna, Public Works Director
Jackson Dumach, Public Works Project Coordinator

RE: East Portal Park Two Dead Ponderosa Pines, 1/17/2024

INTRODUCTION:

An observation has been made about two dead Ponderosa Pines near the southwest portion of the East Portal Park

BACKGROUND & FINDINGS:

Two large sized dead Ponderosa Pines has been found at the East Portal Park.



The attached maps show GPS location of the two dead trees. The first is 42 inches, and the next is a double stem with 17 and 30 inch diameters.


FISCAL IMPACT: Loss of urban ROW trees depletes the overall forested city-scape. Estimated cost of removal is between \$1200 and \$1350 for each of these pines.

ACTION REQUESTED / RECOMMENDATION:

Recommendation is to entirely remove these particular trees. They have been dead for some time. The standing dead boles are not candidates for wildlife trees, and are too big, and the proposed public use will demonstrate that it is not a safe situation.

1/15/24, 5:41 PM

ArcGIS - My Map

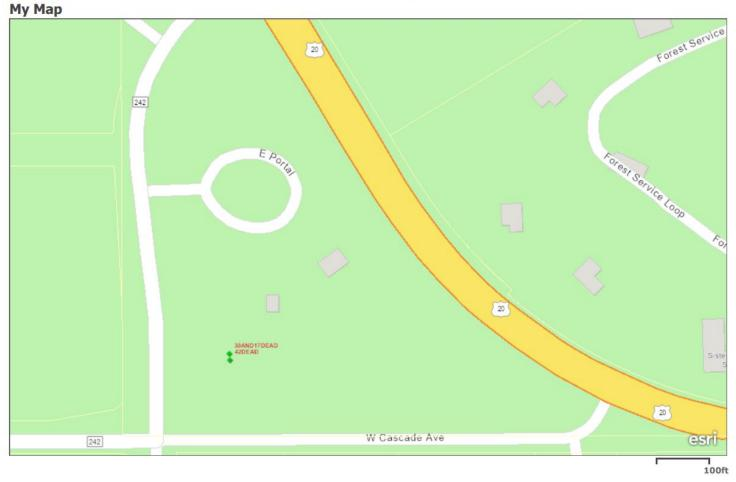


60ft

Deschutes County - Assessor's Office | Maxar, Microsoft | Esri Community Maps Contributors, Oregon State Parks, State of Oregon GEO, © OpenStreetMap,

1/15/24, 5:44 PM

ArcGIS - My Map



Deschutes County - Assessor's Office | Esri Community Maps Contributors, Oregon State Parks, State of Oregon GEO, © OpenStreetMap, Microsoft, Esri,

TO: Urban Forestry Board

FROM: Dan Galecki, Spindrift Forestry Consulting, SAF CF, City of Sisters Urban

Forester

COPY:Paul Bertagna, Public Works DirectorJackson Dumach, Public Works Project Coordinator

RE: 325 S Ash St. Leaning and Decayed Cottonwood, 1/17/2024


INTRODUCTION:

An observation has been made about a compromised 19 inch cottonwood in the ROW facing W Washington Ave, at the address of 325 S Ash St.

BACKGROUND & FINDINGS:



Photos show that a double stem cottonwood has split, and one portion has fallen into the ROW of W Washington Ave. Additionally, there is rot present near the base of the existing leaning 19 inch cottonwood.



FISCAL IMPACT: Loss of urban ROW trees depletes the overall forested city-scape. Estimated cost of removal is between \$800 and \$1000 for the cottonwood. Traffic control will be needed.

ACTION REQUESTED / RECOMMENDATION:

Recommendation is to entirely remove the leaning cottonwood. The combination of discovered rot at the base, and existing lean is not sustainable.

TO: Urban Forestry Board

FROM:Dan Galecki, Spindrift Forestry Consulting, SAF CF, City of Sisters Urban
ForesterCOPY:Paul Bertagna, Public Works Director
Jackson Dumanch, Public Works Project Coordinator

RE: 385 E Jefferson Ave, Ponderosa Pine Fork , Lean, and Decline 2/02/2024 INTRODUCTION:

Two trees have been noticed at 385 E Jefferson Ave that have defects or decline.

BACKGROUND & FINDINGS:

One large Ponderosa Pine has been noticed with a defective top and also an established lean into the intersection of E Jefferson Ave. and S Larch Str.



The location of the tree is in city ROW.

Both the lean and the forked multi-top appear to be sound. The condition has been present for long period of time. Only extreme ice load and wind could topple this particular tree.

Additionally, another large Ponderosa Pine is in a state of decline closer to the commercial lodging building at 385 E Jefferson Ave. This is also a ROW tree.




FISCAL IMPACT: Loss of urban ROW trees depletes the overall forested city-scape. Estimated cost of removal of theses pine is between \$900 and \$1100 each.

FINAL RECOMENDATIONS: Both trees are alive and reasonably healthy. This particular small neighborhood block has experienced insect damage and defective trees recently. Both trees should be observed for additional degradation. Close inspection of the defect fork in the leaning tree is highly recommended.



Leaning Ponderosa Pine near 275 N Cedar St



Dead Ponderosa Pine at 1001 E Cascade Ave



Sisters Heritage Trees candidates

				Sisters	
#	Location	Туре	DBH	inventory #	Height
1	221 S Ash St. Corner of Ash & Hood	Ponderosa Pine	42"	A0097	121'
2	N Pine at W Sisters Park Dr, between new pedestrian walkway and Pine St.	Ponderosa Pine	40"	?	
3	Creekside Park: Campsite 64, close to paved walking path	Ponderosa Pine	45"	?	
4	Creekside Park: Adjacent to playground, near end of wooden fence, east side of playground	Ponderosa Pine	36.5"	?	
5	Village Green, adjacent to main shelter & light pole; close to Jefferson St	Ponderosa Pine	31"	?	
6	Jefferson St near intersection of Jefferson & S Fir, across street from Village Green shelter	Juniper	28.5"	?	
7	Village Green, corner of E Washington & S Fir, near curb/sidewalk	Juniper	37.5"	?	
8	Fire Station, 301 S Elm, corner S Elm & W Washington	Ponderosa Pine	39.5"	?	
9	The Belfry, 302 E Main Ave, left Cottonwood, closest to entry	Cottonwood 1	35.5"		
10	The Belfry, 302 E Main Ave, right Cottonwood	Cottonwood 2	36.25"		
11	The Belfry, 302 Emain St	Juniper	41"		
12	Cottonwood Café, 403 E Hood Ave,courtyard	Cottonwood	49"		

10	183 E Hood - corner of E Hood and S Fir,			
13	Sisters Apothecary	?	33.5"	F0130?

Comments

Easy to view

Easy to view. Some old damage to lower 15' of tree, healed on slope. Some stressed branches.

perfect fork, splits into 2, healthy

Easy to view. Some old damage to lower 15' of tree, healed appears to be on city right of way, in front of high wooden fence. Healthy. split trunk at DBH measurement unsure if DBH measurement then accurate

likely a private tree. Severely pruned. likely a private tree. One large branch severely pruned

likely a private tree - healthy

Private tree. Huge!

Draft by: Therese Kollerer 2/12/2024