



**FILE #:** TA 24-01

**APPLICANT:** Ernie Larrabee - Lake House Inn, LLC

**LOCATION:** All of Sun Ranch Tourist Commercial District Including the Following Properties:

Address: 69013 Camp Polk Road / Tax Map and Lot: 15-10-4 1101 Address: 575 E. Sun Ranch Drive / Tax Map and Lot: 15-10-4BD 1900

Address: Unaddressed / Tax Map and Lot: 15-10-4BD 1901

**REQUEST:** Text Amendments to the Sisters Development Code Chapter 1.3 - Definitions and Chapter

2.12 - Sun Ranch Tourist Commercial District. The purpose is to expand and clarify the types of uses allowed in the Sun Ranch Tourist Commercial District and other edits for consistency with the Sisters Development Code. No land use is proposed with these amendments. Any subsequent land use is subject to the land use review process required

by the Sisters Development Code.

**APPLICABLE** 

**CRITERIA:** Sisters Development Code:

Chapter 1.3 - Definitions

Chapter 2.12 – Sun Ranch Tourist Commercial District Chapter 4.1 – Types of Applications and Review Procedures Chapter 4.7 – Land Use District Map and Text Amendments

City of Sisters Urban Area Comprehensive Plan

Oregon Statewide Land Use Goals

PLANNING COMMISSION

**HEARING DATE:** April 18, 2024

**STAFF:** Matthew Martin, Principal Planner

#### I. FINDINGS OF FACT:

**ZONING:** The properties are zoned Sun Ranch Tourist Commercial District (TC) and Airport Overlay (AO).

**COMPREHENSIVE PLAN DESIGNATION:** The properties have a Comprehensive Plan designation of Commercial (C).

**SITE DESCRIPTION:** The TC District is located in the northeast portion of the City of Sisters at the intersection of E. Barclay Drive and Camp Polk Road (see Figure 1) and includes:

- The entirely of the following property:
  - o Lot #1: Address: 69013 Camp Polk Road / Tax Map and Lot: 15-10-4 1101
- A portion of the following properties:
  - Lot #2: Address: 575 E. Sun Ranch Drive / Tax Map and Lot: 15-10-4BD 1900
  - Lot #3: Address: Unaddressed / Tax Map and Lot: 15-10-4BD 1901



Figure 1. TC District and vicinity. (Source: Deschutes DIAL)

The TC District encompasses approximately 6.20 acres and is generally rectangular in shape. Both E. Barclay Drive and Camp Polk Road are classified as collector streets by the City's Transportation System Plan (TSP). Lot #1 is developed with a building in disrepair that was intended for use as a restaurant, but not completed, and previously used as a bed and breakfast along with multiple accessory structures and associated improvements. Lot #2 is developed with a distillery and associated improvements. Lot #3 is undeveloped.

**SURROUNDING LAND USES:** The property directly west of the southern half of the district is developed with a mini-storage facility. Directly west of the north portion of the district is vacant land within the Runway Protection Zone associated with the Sisters Eagle Airport. The properties to the east, across Camp Polk Road, are developed with single-family dwellings and located outside the city limits of Sisters. The property to the south, across E. Barclay Drive, is vacant and zoned Downtown Commercial.

**PROPOSAL:** The applicant requests text amendments to Sisters Development Code Chapter 1.3 - Definitions and Chapter 2.12 - Sun Ranch Tourist Commercial District. Many of the proposed amendments propose reformatting the TC District chapter for consistency the majority of the other zone district chapters of the Sisters Development Code that are not substantive in nature. The substantive text amendments proposed are directed towards expanding and clarifying the types of uses permitted in the district and the district specific development standards including setbacks and design standards. The proposed text amendments include but are not limited to the following key items:

- Define the term "Lodging Establishment" in Chapter 1.3 of the SDC.
- Update the Purpose Statement in Chapter 2.12 (TC).

File No. TA 24-01 Page 2 of 18

- Add new uses permissible in Chapter 2.12 (TC) including Hostel, RV Park including caretaker's residence, and Park.
- Remove several permitted uses listed in the TC District, as those uses would qualify as "Accessory uses," which is an allowed use in the TC. Examples of this include "Saunas", "Laundry establishment focusing on providing for the needs of guests", and "Multi-use trails and paths."
- Remove special standards for neighborhood market, laundry establishment, and cottages.
- Remove the 1900s Rural Farm/Ranch House design theme and by default, implement the City's Western Frontier Architectural Design Theme.
- Format the SRTC in a manner more like the rest of the SDC including introduction of a table format for development requirements.

The original application materials submitted were submitted on January 25, 2024, and later supplemented on March 4, 2024, and March 14,2024. Staff notes the submittal on March 4 was duplicated in the Application Addendum 1 submitted March 14. Staff also notes Exhibits A and B of the submittal on March 14 replace Exhibits A and B of the original submittal. Planning Commission and the public should focus on the specific amendments identified in Exhibit B of Application Addendum 1 with the removed text identified by strikethrough and added text identified by underline.

Staff has prepared an Amendment Summary Matrix (Staff Report Attachment A) to assist in the evaluation process. The matrix includes the following categories:

- Code Section Identifies the section of the Sisters Development Code being amended.
- **Proposed Amendment** Provides a brief description of the proposed amendment to complement the specific amendment provided in Exhibit A of Application Addendum 1.
- **Applicant Explanation for the Amendment** Provides the applicants reason and justification for the amendment.
- Staff Comment Identifies each amendment as what staff would consider to be "SUBSTANTIVE" and "NOT SUBSTANTIVE" to highlight the changes with policy implications. It also provides additional supporting information and perspective regarding each amendment.

The role of the Planning Commission in reviewing these legislative amendments is to determine if these changes represent good policy for the city. This begins with an initial assessment of the proposed changes to the allowed uses. If the changes to the allowed uses is determined to be good policy, then the next step is to evaluate if the changes to development and design standards represent good policy. This evaluation should be done in accordance with the applicable review criterion laid out by staff later in the report. As legislative amendments, the recommendation the Planning Commission makes to the City Council can vary from rejection of the proposal as drafted, adoption as drafted, adoptions of part, or adoption with amendments. Adoption with amendment can include a variety of revisions, such as size limits or development standards, but must remain generally consistent with the scope of the proposal. Staff notes the applicant has expressed willingness to consider modifications of the proposal to address issues or concerns of the Planning Commission.

One example of potential revisions for the Planning Commission to consider is related to the proposed "RV Park" use. If the Planning Commission recommends the addition of "RV Park" as a permitted use, staff suggests consideration of additional special use standards to address length of stay, provided amenities, and the intensity and scale of such a use if there is concern with compatibility and off-site visual, noise, light, or other impacts of such a use in the TC District.

File No. TA 24-01 Page 3 of 18

#### II. BACKGROUND:

The applicant provided the following background of the subject properties and TC District:

The subject property enjoys a long history in the Sisters community. The site once had a schoolhouse on it. The old residential structure onsite was originally constructed in 1947. That house was used as the home of the Hitchcock family and then the Conklin family. The house was used as a bed and breakfast from the 1980s through the early 2000s.

In 2004/2005, the previous owner of the subject property purchased this property and the 35+/- acres adjacent to the north and west. That owner worked with the City to create the Sun Ranch Industrial Park, Sun Ranch Residential District, and the Sun Ranch Tourist Commercial zone. These zoning districts were planned cohesively to leverage uses within the various districts for the benefit of residents and workers within those districts. For instance, the industrial district was planned to provide jobs for people who may live in the residential district. The Tourist Commercial district was planned to provide amenities such as eating and drinking establishments or overnight accommodations for the benefit of the residents of the residential zone or workers in the industrial park. That interplay is still very much a goal for the subject property. The zone was also planned to invite tourists as well as other Sisters community members. The proposed text amendments seek to expand and clarify the permissible uses on site with those objectives in mind.

The SRTC district was created around a specific vision for the property. The uses permissible were tightly tailored to that vision. From 2004 through 2007, the previous owner worked with the city to create the entirety of the Sun Ranch concept. The bed and breakfast structure was meant to be a centerpiece of the SRTC zone. Remodeling of the bed and breakfast commenced to house a high-end restaurant about 2006/2007. The restaurateur that was heading the effort abandoned the project. The structure that was mid-renovation has sat unfinished since that time and is boarded up for safety reasons.

The vision for the SRTC zone in the mid-2000s is outdated at this point. Sisters was a different place at the time that the TC zoning district was created. For instance, Five Pine was still in initial phases of development. The housing stock in Sisters was extremely limited. There were fewer eating and drinking establishments in Sisters.

In 2007, the population of Sisters was 1,825 per the Portland State University Population Research Center statistics. PSU's Population Research Center estimates that the population of Sisters in 2025 will be 3,890. Since the economic recovery following the Great Recession, the Sun Ranch area has developed with a variety of businesses and residential units. This reality creates an opportunity to create a set of regulations that permit various uses in keeping with the intent of attracting tourists and locals alike. The vision for the property still includes overnight accommodations and food & beverage establishments but in different forms. This new vision includes higher end RV spaces that cater to the "vanlife" market and things like food carts, a tap house, corn hole, pickleball, small concert stage and other items that attract local and tourist visitors.

Currently, the purpose of the TC zone, as stated in SDC 2.12.100 is:

The purpose of the Sun Ranch Tourist Commercial district is to establish landmark lodging, dining, and recreation destinations and gathering places for business travelers, tourists and the residents of the area. The district is for commercial properties in transition areas between residential, light

File No. TA 24-01 Page 4 of 18

industrial and commercial areas. This district establishes commercial uses to complement adjacent mixed-use light industrial and residential districts. Special design standards apply to create a rural ranch setting separate from, but compatible with, the 1880s Western Frontier Architectural Design Theme. Another purpose of this district is to provide flexibility for expansion of lodging facilities and improve accessory components of the commercial lodging establishment such as meeting facilities, restaurant, bar, neighborhood market, etc.

The proposed, new language still aims to provide various tourism related uses to attract locals and tourists and to provide community gathering spaces.

"The purpose of the Sun Ranch Tourist Commercial district is to establish a variety of uses associated with tourism such as options for overnight accommodations, dining, entertainment, and recreation and to provide gathering space and uses that attract business travelers, tourists and members of the Sisters community alike."

Uses such as cabins for overnight rental are not as high in demand as other types of overnight accommodation. Food carts, tap rooms and recreational opportunities create places where people gather. The proposed text amendments seek to expand and clarify the types of uses on site but still honor the purpose of the district in its relationship to the community and the traveling public. Further, based on feedback from City staff, the proposed text amendments will put the SRTC zoning district into a format that is more consistent with the rest of the Sisters Development Code.

#### **III. PROJECT RECORD:**

The project record is attached to this report as Attachment B as detailed at the end of this report. Staff notes the majority of the public comments are directed specifically at the potential development of an RV Park on the property. No specific development proposal is included with these text amendments. Further development of the properties will be subject to land use review and applicable development standards at that time.

#### **IV. CONCLUSIONARY FINDINGS:**

Sisters Development Code (SDC) Chapter 4, Table 4.1.200 lists a code amendment as a Type IV decision, regulated by Chapter 4.7 (Land Use District Map and Text Amendments). Section 4.7.200 states that legislative amendments are policy decisions made by the City Council and shall be reviewed using the Type IV procedure found in SDC Section 4.1.600 and shall conform to SDC section 4.7.600 Transportation Planning Rule compliance.

Pursuant to the SDC Section 4.1.600, the City may approve with modifications, approve with conditions, deny the proposed change or recommend an alternative to the code text amendments based on the criteria in SDC 4.1.600.E. Decision-Making Considerations. The following are staff's conclusionary findings for each of the applicable criteria:

### **CHAPTER 4.1 – TYPES OF APPLICATION AND REVIEW PROCEDURES**

#### 4.1.100 Purpose

File No. TA 24-01 Page 5 of 18

The purpose of this chapter is to establish standard decision-making procedures that will enable the City, the applicant, and the public to reasonably review applications and participate in the local decision-making process in a timely and effective way.

**Staff Finding:** Staff finds that this provision is advisory.

#### 4.1.200 Description of Permit/Decision-Making Procedures

All land use and development permit applications, except building permits, shall be decided by using the procedures contained in this Chapter. General provisions for all permits are contained in Section 4.1.700. Specific procedures for certain types of permits are contained in Section 4.1.200 through 4.1.600. The procedure "type" assigned to each permit governs the decision-making process for that permit. There are four types of permit/decision-making procedures: Type I, II, III, and IV. These procedures are described in subsections A-D below. In addition, Table 4.1.200 lists all of the City's land use and development applications and their required permit procedure(s).

•••

D. Type IV Procedure (Legislative). Type IV procedures apply to legislative matters. Legislative matters involve the creation, revision, or large-scale implementation of public policy (e.g., adoption of land use regulations, zone changes, and comprehensive plan amendments which apply to entire districts). Type IV matters are considered initially by the Planning Commission with final decisions made by the City Council and appeals possible to the Oregon Land Use Board of Appeals.

**Staff Finding:** The applicant is proposing text amendments to the Sisters Development Code. The amendments propose a revision to adopted land use regulations, thereby requiring compliance with Type IV procedure.

A. Notice of all Type III and IV hearings will be sent to public agencies and local jurisdictions (including those providing transportation facilities and services) that may be affected by the proposed action. Affected jurisdictions could include ODOT, the Department of Environmental Quality, the Oregon Department of Aviation, and neighboring jurisdictions.

**Staff Finding:** Partner organizations and agencies staff identified as having a particular interest in the proposal were notified of the proposal and invited to participate.

#### 4.1.600 Type IV Procedure (Legislative)

- A. Application requirements. See 4.1.700.
- B. Notice of Hearing.
  - 1. Required hearings. A minimum of two hearings, one before the Planning Commission and one before the City Council, are required for all Type IV applications, except annexations where only a hearing by the City Council is required.
  - 2. Notification requirements. Notice of public hearings for the request shall be given by the Community Development Director or designee in the following manner:

...

**Staff Finding:** Staff will provide notice in accordance with 4.1.600(B) at least 14 days prior to the public hearing before the Planning Commission hearing, scheduled for April 18, 2024, at 5:30pm. A second hearing is required and will be held by the City Council. Notice will again be provided in compliance with this section.

•••

File No. TA 24-01 Page 6 of 18

- E. Decision-Making Considerations. The recommendation by the Planning Commission and the decision by the City Council shall be based on consideration of the following factors:
  - 1. Approval of the request is consistent with the Statewide Planning Goals;

Staff Finding: Staff has outlined review of compliance with the Statewide Planning Goals below.

#### Goal 1 – Citizen Involvement.

**Staff Finding:** During the text amendment process, public notice of the proposal has been provided through published notice in The Nugget newspaper, mailed to owners of property in the TC District, mailed to participants of record, and posted at City Hall. The City will hold public hearings before the Planning Commission and City Council. In addition, the applicant voluntarily held a public meeting prior to submittal of the application. These opportunities for public involvement satisfy Goal 1.

### Goal 2 - Land Use Planning.

**Staff Finding**: Staff is following the prescribed procedure for a text amendment to ensure adequate review of the proposed text amendment. Staff finds Goal 2 is met.

#### Goals 3 and 4, Agricultural and Forest Lands

**Staff Finding**: These Goals are not applicable as the proposed text amendments will not have any known impact on either Agricultural or Forest Lands.

#### Goal 5 – Natural Resources, Scenic and Historic Areas, and Open Spaces.

**Staff Finding**: Staff finds Goal 5 is not applicable because the proposed text amendments will not have any known impact on inventoried natural resources, scenic and historic areas, and open spaces. While the house on the property may be older and associated with significant past Sisters residents, it does not have any specific historic status or protections.

#### Goal 6 – Air, Water and Land Resources Quality.

**Staff Finding:** Staff finds Goal 6 is not applicable because the proposed text amendments, including the new uses, are not associated with the types of pollution, contaminants, or industrial byproducts that this goal addressed.

#### Goal 7 - Areas Subject to Natural Hazards.

**Staff Finding**: Staff finds Goal 7 is not applicable because the subject properties do not contain and are uniquely susceptible to any natural hazards.

### Goal 8 - Recreational Needs.

**Staff Finding**: The proposed text amendments propose adding "Park" use that could provide for additional recreational opportunities for visitors and residents. The applicant indicates, and staff agrees, the size of the subject properties will not introduce facilities that will overburden existing recreational resources or the public facilities within the City of Sisters that serve the subject property. Staff finds Goal 8 is met.

#### Goal 9 - Economic Development.

**Staff Finding**: The City has adopted an Economic Opportunities Analysis (EOA) that identifies economic land needs, target industries, and other local policies aimed at assuring economic opportunities within Sisters. The City has identified a continued focus on tourism related industries and expansion of those types of uses to attract tourism activity in the shoulder season. The proposed text amendments will expand the types of uses permissible within the TC District that will specifically or indirectly attract tourists year-round. Staff finds Goal 9 is met.

File No. TA 24-01 Page 7 of 18

#### Goal 10 – Housing.

**Staff Finding**: Staff finds Goal 10 is not applicable because the proposed text amendments do not address the housing needs of the city. Staff would note that the currently allowed uses in the TC District, as well as the proposed added uses, such as RV park, are intended to be temporary living accommodations and not intended to provide long term housing.

#### Goal 11 - Public Facilities and Services

**Staff Finding**: Agency comments received did not express concern with the adequacy of public facilities and services to accommodate the uses and standards as proposed. Further, review of development for adequacy of public facilities and services remains unchanged with the proposed amendments. Staff finds that the amendments comply with Goal 11.

### **Goal 12 – Transportation**

**Staff Finding**: The City adopted an updated Transportation System Plan (TSP) in December 2021. The TC District is bound on E. Barclay Avenue and Camp Polk Road, both classified as collector streets in the TSP. Improvements to Barclay Avenue are planned and improvements to Camp Polk Road will be contemplated as part of future any development proposals.

The applicant submitted a Trip Generation and Transportation Planning Rule (TPR) Analysis memo from Melissa Webb, PE with Lancaster Mobley Engineers (Application Exhibit F). The study reviewed the morning peak hour, evening peak hour, and average daily trip generation potential of the site under both the existing allowable land uses and the proposed additional allowable land uses. The study concluded that the proposed text amendments would not degrade the performance of any existing or planned transportation facility. Accordingly, the TPR is satisfied, and no mitigation is necessary or recommended in conjunction with the proposed text amendment. Comments received from the City Transportation Engineer express agreement with the assessment presented by Lancaster Mobley and the opinion that, as outlined, the proposed text amendments remain compliant with the TPR and noted the types of uses allowed with the amendments are lower in intensity than those already permitted within the zoning. Any future development on the property may be required to submit an updated traffic study to look at specific traffic impacts and necessary mitigation measures.

Based on this information, staff finds the proposal complies with Goal 12.

#### Goal 13 - Energy Conservation

Staff Finding: No impact on energy conservation is anticipated. Therefore, This provision does not apply.

#### Goal 14 – Urbanization

**Staff Finding**: The proposed text amendments apply only to properties located within the current city limits. Therefore, staff finds Goal 14 is not applicable.

#### Goals 15 through 19.

**Staff Finding**: Goals 15, 16, 17, 18 and 19 are not applicable because they only pertain to areas outside of Central Oregon.

### 2. Approval of the request is consistent with the Comprehensive Plan; and

**Staff Finding:** The Comprehensive Plan contains Goals and Policies for land use and development within the City. In turn, the Development Code implements the Goals and Policies of the Comprehensive Plan.

File No. TA 24-01 Page 8 of 18

Any amendments to the Development Code must be consistent with the applicable Goals and Policies of the Comprehensive Plan. Findings specific to applicable Goals and Policies are provided below:

# Sisters Comprehensive Plan Section 1: Public Involvement

#### Goal 1

Offer a wide variety of traditional and contemporary tools and opportunities that enable and empower a diverse population of residents, business owners, private organizations, and partner agencies located inside and outside City limits to participate in all land use processes.

#### **Objective 1.1**

To maintain an effective Citizen Involvement Program and recognize an official body; a Committee for Citizen Involvement (CCI) will be responsible for overseeing and regularly reviewing the effectiveness of the program in order to grow public awareness and participation.

#### **Policies:**

1.1.1 The Citizen Involvement Program will be directed by the City's Planning Commission, sitting as the Committee for Citizen Involvement. The Planning Commission shall seek multiple methods to support and cultivate additional, new, and ever-expanding citizen involvement opportunities including working directly with private organizations to amplify opportunities for involvement.

**Staff Finding:** The proposed amendments will be reviewed at Planning Commission and City Council meetings via public hearings, which are open to the public with opportunities for public involvement. The amendment proposal has followed the notice requirements in Chapter 4.1, including mailed and published notice of the public hearing. Staff finds the review process for the proposed text amendments complies with the policy.

### Objective 1.2

To recognize the need to use a variety of traditional and contemporary communication tools and channels in the Citizen Involvement Program, including communication methods that will reach diverse audiences and drive greater awareness and participation in all phases of planning processes.

#### **Policies:**

...

1.2.2 The City shall ensure that information about planning activities and notices of upcoming meetings are maintained on the City's website and distributed via a variety of outlets and methods, including non-traditional methods that might be more successful at reaching underrepresented or less frequently involved members of the public such as greater use of social media pages, email list servs, or partnerships with local community organizations.

**Staff Finding:** Notice of the public hearing was published in the Nugget newspaper, emailed to the subscriber list of the City's Planning Commission listserv, mailed to owners of property in the TC District and participants of record, and posted at City Hall. Staff finds the review process for the proposed text amendments complies with this policy.

1.2.3 The City shall provide information about planning activities and notices of upcoming meetings in clear, understandable language and will include information about relevant City processes and procedures. This will include brief descriptions of items that City Council and Planning Commission will be discussing.

File No. TA 24-01 Page 9 of 18

**Staff Finding:** Notice of the public hearing includes information about relevant City processes and procedures in clear, understandable language, with a listed contact person in the event an individual needs additional information. Staff finds the review process for the proposed text amendments complies with this policy.

...

1.2.6. The City shall provide options for community members to view and participate in all official City meetings remotely in order to reduce barriers to participation.

**Staff Finding:** The public meetings will include use of the Zoom online meeting app to provide opportunity for remote participation. A contact person is listed on the notice of public hearing for individuals that may need to request special accommodations prior to the hearing in order to reduce barriers to participation. Staff finds the review process for the proposed text amendments complies with this policy.

...

1.3.1 The City shall provide information necessary to reach policy decisions at City Hall, on the City's website, and via other avenues as appropriate.

**Staff Finding:** The project record is available at City Hall for inspection. In addition, a project specific page of the City of Sisters website has been created to provide information relevant to this project<sup>1</sup>.

Sisters Comprehensive Plan Section 2: Land Use

#### Goal 2

Continue to implement a Land Use Planning process and policy framework as a basis for all decisions and actions related to the use of land; ensure an adequate factual base for such decisions and actions are consistent with the policy framework, other Comprehensive Plan policies, and the implementing planning documents.

#### **Policies:**

...

2.1.2 The City of Sisters shall continue to maintain, enhance, and administer land use codes and ordinances that are based on an adequate factual basis, the goals and policies of this Comprehensive Plan, and applicable local, state, and federal regulations.

**Staff Finding:** The applicant addressed this policy with the following:

The proposed text amendments are geared towards updating and clarifying the permissible uses within the Tourist Commercial zone. Comprehensive Plans and Development Codes are living documents that require routine updates based on changes in federal and state law, local policy direction, and response to changing market conditions. In this instance, the applicant is proposing text amendments to the Tourist Commercial zone that will contribute to many of the goals and policies of the Comprehensive Plan and supporting documents as discussed below. Identifying the applicable Comprehensive Plan policies and explaining how the amendments are consistent with and will contribute to various policy ambitions provides the factual basis needed to support the changes. Changes that have occurred since the SRTC zone was adopted on the subject property, within the

File No. TA 24-01 Page 10 of 18

<sup>&</sup>lt;sup>1</sup> Project webpage: <a href="https://www.ci.sisters.or.us/community-development/page/text-amendments-sun-ranch-tourist-commercial-district-%C2%A0">https://www.ci.sisters.or.us/community-development/page/text-amendments-sun-ranch-tourist-commercial-district-%C2%A0</a>

Sisters community and amongst travel behavior of tourists that also support these proposed amendments.

The applicant also notes the changes in the community, the district, and travel behavior that warrant consideration of the proposed amendments.

As detailed in the application narrative, the applicant contends, "As documented in the City's Comprehensive Plan, the City's EOA and the Sisters Country Vision, tourism has been and will continue to be an economic driver for the community. The EOA explains that uses that attract tourists provide desirable amenities for locals as well." Staff agrees with this opinion.

Based on this information, and as discussed throughout this report, staff finds the proposed amendments are based on factual information, the goals and policies of this Comprehensive Plan, and applicable local, state, and federal regulations and the proposed text amendments complies with this policy.

•••

2.1.4 The City shall notify and engage partner organizations, residents, property owners, and businesses as part of processes to update and amend the City's Comprehensive Plan and Development Code.

**Staff Finding:** Notice of the public hearing was provided consistent with the City Development Code and Oregon State Law. Partner organizations and agencies staff identified as having a particular interest in the proposal were notified of the proposal and invited to participate. Owners of property in the TC District were identified to be affected by the proposed amendments, so Measure 56 notice was provided to these owners. Notice of the public hearing was posted in a variety of methods as previously listed. Staff finds the review process for the proposed text amendments complies with this policy.

2.1.7 The City shall continue to explore opportunities to incorporate new regulatory approaches and other best practices to implement the Comprehensive Plan in a manner that can be administered effectively and efficiently.

**Staff Finding:** The applicant argues the text amendments allow property owners within the TC District to respond to changing market conditions and travel behavior is an effective way to adjust the city's development code to deliver on the tourism economic development policy ambitions in the City's Comprehensive Plan, EOA, and the Sisters Country Vision. Staff finds the amendments represent an evolution in the regulatory approach for uses and development standards in the TC District. Further, staff finds the proposed amendments that incorporate basic formatting and development standards similar to other commercial district chapters of the Sisters Development Code provide consistency and ease of use and implementation. Based on this information, staff finds this policy is met.

•••

Sisters Comprehensive Plan Section 4: Livability

### Goal 4

Maintain and enhance the livability of Sisters as a welcoming community with a high quality of life and a strong community identity.

File No. TA 24-01 Page 11 of 18

# **Objective 4.1: Community Identity**

To promote projects, programs, and initiatives that strengthen the community's identity, including historic resources, scenic views, trees, artisanal activities, and inclusive attitude towards all community members.

#### **Policies:**

4.1.1 The City shall recognize and conserve the environment and natural resources that enhance the community's identity, including open spaces, natural landscapes, outdoor recreation areas, historic structures, architectural styles, and public art.

**Staff Finding:** The proposed amendments remove the TC District specific 1900s Rural Farm/Ranch Design Theme standards. This results in the 1880s Western Frontier Design Theme being applicable to the TC District along with all other commercial districts. The proposed amendments do not have a greater impact on conservation of the environment and natural resources than those uses already allowed in the TC District. Based on this information, staff finds the proposed text amendments comply with this policy.

#### **Objective 4.2: Neighborhood Design**

To facilitate development and redevelopment of neighborhoods to support community members' economic, social, and cultural needs, and promote health, well-being, universal access, and innovative design.

#### **Policies:**

•••

4.2.3 The City shall encourage transitions between residential and nonresidential areas through the use of buffers, screening, or other methods to improve compatibility and reduce impacts to residential neighborhoods.

Staff Finding: The TC District is located adjacent to the North Sisters Business Park District and Airport District to the north, the North Sisters Business Park and Light Industrial Districts to the west, the Downtown Commercial District to the south. These zones are primarily intended to provide for commercial and industrial uses with limited opportunities for residential uses in the North Sisters Business Park and Downtown Commercial District resulting in a mixed-use environment. The properties to the east are located outside the city limits, zoned Rural Residential, and comprised of primarily larger acreage with limited residential development. Based on this information, staff does find these districts and existing development do not constitute a residential neighborhood.

Comments received expressed concern with noise, light, and other negatives associated with an RV Park use may have on adjacent residential use. Staff notes the special use standards applicable to RV Parks in SDC 2.15.1700(G) state, "Screening. The recreational vehicle park shall be enclosed by a fence, wall, landscape screening, berms, or by other designs approved by the Hearings Body which will complement the landscape and assure compatibility with the adjacent environment." This standard provides the opportunity to require project specific screening at the time of development review to address such impacts.

Based on this information, staff finds the proposal complies with this policy. With that said, if the Commission finds this area constitutes an area of transition between residential and nonresidential areas, the Commission may consider additional development or design requirements to improvement compatibility and reduce impacts on residential neighborhoods.

File No. TA 24-01 Page 12 of 18

•••

### Sisters Comprehensive Plan Section 7: Parks, Recreation, And Open Space

**Staff Finding:** Staff has reviewed this section and did not identify any policies that are applicable to this proposal. With that said, staff acknowledges that "Park" is included in the proposal as permitted use. The policies will be considered applicable when or if a park use is contemplated on property in the district.

**Sisters Comprehensive Plan Section 8: Economy** 

#### Goal 8

Provide adequate opportunities for a variety of economic activities vital to the health, welfare, and prosperity of the City's community.

#### **Policies:**

8.1 The City shall maintain and enhance the appearance and function of the Commercial Districts by providing a safe and aesthetically pleasing pedestrian environment, encouraging mixed use development and unique design using the City's Western Frontier Architectural Design Theme.

**Staff Finding:** The proposed text amendments will remove the TC District specific 1900s Rural Farm/Ranch Design Theme thereby applying the City's 1880s Western Frontier Architectural Design that is applicable in all commercial districts. Staff finds the proposed text amendments comply with this policy.

•••

8.3 The City shall promote pedestrian scale developments in the commercial zones. Auto-oriented developments such as restaurants with drive-up windows will be discouraged, limited or prohibited in the Downtown area; in other areas, they shall be limited and managed to minimize their impacts.

**Staff Finding:** Auto-oriented developments is not a defined term in the Sisters Development Code or the Merriam-Webster Dictionary. With that said, Staff acknowledges the definitions section of SDC 1.3.300 includes a definition for "Auto-dependent use" and uses this definition in addressing this policy. Currently, The TC District prohibits "auto-oriented uses and drive-through facilities." The applicant proposes to change the terminology used from "auto-oriented" to "auto-dependent" to match the defined term. Staff notes such a use will continue to be prohibited in the district.

The applicant is proposing RV Park as a new use in the TC District, a commercial zone. RVs by design require the use of a vehicle. However, based on the definition of "auto-dependent use," staff finds RV Park is no such use because the use does not service motor vehicles. Instead, staff finds the relationship of an RV Park to vehicles is similar to that of a hotel in that hotels typically serve the traveling public that arrive by motor vehicle.

Based on this information, staff finds this policy is met.

8.4 The City shall assure development contiguous to commercial and residential zones is designed and built in a manner that is consistent and integrates with the character and quality of those

File No. TA 24-01 Page 13 of 18

<sup>&</sup>lt;sup>2</sup> SCD 1.3.300 "Auto-dependent use – The use services motor vehicles and would not exist without them, such as vehicle repair, gas station, quick lube/service facilities, car wash, auto and truck sales."

zones, including minimizing potential adverse impacts related to noise, odor, or light from commercial or industrial uses. Building shall be constructed in an attractive and inviting manner, without disrupting operations.

**Staff Finding:** The definition section of SDC 1.3.300 includes a definition for "Abutting." Based on the definition, the TC District is not contiguous to any residential zones and is contiguous to the Downtown Commercial District. In addition, while the North Sisters Business Park District is not by name a commercial zone, staff finds it is commercial in nature and compliance with this policy is applicable.

This policy is directed at the designed and built environment. The applicant is proposing new uses and reduced setbacks. The proposed setbacks are generally consistent with the setback standards of the other commercial districts in the city. In addition, the applicant is proposing to remove the district specific 1900s Rural Farm/Ranch Design Theme resulting in implementing the City's 1880s Western Frontier Architectural Design Theme that is applicable in all commercial districts.

In addition to the design standards and the development standards of the district, new development will be subject to the applicable site plan review criteria of SDC 4.2, design standards of SDC Chapter 3, and special use standards of SDC 2.15.

As previously discussed, comments received expressed concern for the impacts created by RV Park use in the district.

Based on this information, staff finds the proposal complies with this policy. With that said, if the Commission finds additional development or design standards are warranted, the Commission may consider additional requirements to address this policy.

...

8.7 The City shall implement development standards such as buffers, setbacks, landscaping, sign regulation and building height restrictions, to minimize the impacts of commercial and industrial uses on adjacent residential areas, including those related to noise, odor, or excessive lighting. Such standards will be applied in light-industrial parks and other transition areas.

**Staff Finding:** As previously discussed, Staff finds the TC District is not adjacent to residential areas based the definition of "Abbutting" as specified in the Sisters Development Code. Based on this information, staff finds this policy is not applicable to this proposal.

3. The property and affected area is presently provided with adequate public facilities, services and transportation networks to support the use, or such facilities, services and transportation networks are planned to be provided concurrently with the development of the property. The applicant must demonstrate that the property and affected area shall be served with adequate public facilities, services and transportation networks to support maximum anticipated levels and densities of use allowed by the District without adversely impacting current levels of service provided to existing users; or applicant's proposal to provide concurrently with the development of the property such facilities, services and transportation networks needed to support maximum anticipated level and density of use allowed by the District without adversely impacting current levels of service provided to existing users.

File No. TA 24-01 Page 14 of 18

<sup>&</sup>lt;sup>3</sup> SDC 1.3.300 "Abutting – Two or more lots or features (such as buildings) joined by a common boundary line or point. It shall include the terms adjacent, adjoining and contiguous."

**RESPONSE:** The TC District currently has adequate public facilities, services, and transportation networks to support the proposed uses and is anticipated to continue to provide adequate service with the maximum anticipated levels and uses allowed by the amendments. They are not anticipated to have a significant impact on existing or planned transportation and public facilities for the following reasons.

#### **SEWER:**

The city adopted the Wastewater System Capital Facilities Plan in 2016. The plan analyzed the ability to provide necessary sewer service based on development that could occur within the existing zoning districts and forecasted population growth. The sewer system was found to be sized appropriately to accommodate commercial level flows from the property. The proposed text amendments do not include new uses that are anticipated to exceed sewer capacity needs of the uses currently allowed in the TC District. No comments were submitted by Public Works or the City Engineer that expressed concern with serving the new uses proposed. Staff notes actual impacts on the system will be evaluated at the time land use review of future development.

#### WATER:

The city adopted the Water Capital Facilities Plan Update in 2018. The plan analyzed the ability to serve the community with water based on the existing zoning districts and forecasted population growth. This analysis included the SRTC zoning for the property. While the plan identifies maintenance and capital projects to meet the needs of to accommodate future growth, the plan identified adequate capacity to serve the TC District. No comments were submitted by Public Works or the City Engineer that expressed concern with serving the new uses proposed. Staff notes actual impacts on the system will be evaluated at the time land use review of future development.

#### TRANSPORTATION:

The City adopted an updated Transportation System Plan (TSP) in 2021. Figure 4-3 from the TSP shows that the subject property has frontage on two collector roads, E. Barclay Drive to the south and Camp Polk Road to the east. Per figure 3-3 from the TSP, Camp Polk Road contains a bicycle lane. Planned improvements to E. Barclay Drive, including bicycle and pedestrian facilities, along with existing street connectively will accommodate multiple modes of transportation and trip distribution.

The transportation impacts resulting from the proposed text amendments are analyzed in the submitted Trip Generation & Transportation Planning Rule Analysis by Melissa Webb, PE with Lancaster Mobley transportation engineers (Application Exhibit F). Based on the trip generation analysis, the proposed new and clarified uses will not generate more trips than can be developed under the current zoning. As previously noted, comments received from the City Transportation Engineer express agreement with the assessment presented by Lancaster Mobley and the opinion that, as outlined, the types of uses allowed with the amendments are lower in intensity than those already permitted within the zoning.

Comments received expressed concern with traffic impacts associated with RV Park use of the property. However, these comments were anecdotal in nature and did not provide fact-based analysis to rebut the findings of the information provided by the applicant and affirmed by the City Transportation Engineer.

Based on this information, staff finds this policy is met.

### 4. Compliance with 4.7.600, Transportation Planning Rule (TPR) Compliance

File No. TA 24-01 Page 15 of 18

Staff Finding: Compliance with SDC 4.7.600 is addressed below.

#### **CHAPTER 4.7 – LAND USE DISTRICT MAP AND TEXT AMENDMENTS**

#### 4.7.100 Purpose

The purpose of this Chapter is to provide standards and procedures for legislative and quasi-judicial amendments to this Code and the Land Use District map. These amendments will be referred to as "map and text amendments." Amendments may be necessary from time to time to reflect changing community conditions, needs and desires, to correct mistakes, or to address changes in the law.

**Staff Finding:** Staff finds that this provision is advisory.

#### 4.7.200 Legislative Amendments

Legislative amendments are policy decisions made by City Council. They are reviewed using the Type IV procedure in Chapter 4.1, Section 600 and shall conform to Section 4.7.600, as applicable.

**Staff Finding:** The proposal is for legislative changes to the Development Code through a text amendment application. Accordingly, this review is using the Type IV procedure in Chapter 4.1.600 and is required to conform to Section 4.7.600 (as applicable). Discussion regarding Chapter 4.1.600 is reviewed above.

...

### 4.7.600 Transportation Planning Rule Compliance

- A. When a development application includes a proposed comprehensive plan amendment or land use district change, the proposal shall be reviewed by the City to determine whether it significantly affects a transportation facility, in accordance with Oregon Administrative Rule (OAR) 660-012-0060. Significant means the proposal would:
  - 1. Change the functional classification of an existing or planned transportation facility. This would occur, for example, when a proposal is projected to cause future traffic to exceed the capacity of "collector" street classification, requiring a change in the classification to an "arterial" street, as identified by the Transportation System Plan; or
  - 2. Change the standards implementing a functional classification system; or
  - 3. Allow types or levels of land use that would result in levels of travel or access what are inconsistent with the functional classification of a transportation facility; or
  - 4. The effect of the proposal would reduce the performance standards of a public utility or facility below the minimum acceptable level identified in the Transportation System Plan.
- B. Amendments to the Comprehensive Plan and land use standards which significantly affect a transportation facility shall assure that allowed land uses are consistent with the function, capacity, and level of service of the facility identified in the Transportation System Plan. This shall be accomplished by one of the following:
  - 1. Limiting allowed land uses to be consistent with the planned function of the transportation facility; or
  - 2. Amending the Transportation System Plan to ensure that existing, improved, or new transportation facilities are adequate to support the proposed land uses consistent with the requirement of the Transportation Planning Rule; or,
  - 3. Altering land use designations, densities, or design requirements to reduce demand for automobile travel and meet travel needs through other modes of transportation.

File No. TA 24-01 Page 16 of 18

# CITY OF SISTERS

# **Planning Commission**

Staff Finding: The Trip Generation and Transportation Planning Rule Analysis provided by Melissa Webb, PE with Lancaster Mobley Engineers found that the trip generation potential from the existing zoning district language would produce a much higher volume of trips than the trips produced if the site were developed exclusively with the proposed new uses. Therefore, the analysis concluded the proposal will not "degrade the performance of any planned or existing transportation facility. Accordingly, the TPR is satisfied, and no mitigation is necessary or recommended in conjunction with the proposed text amendment." Comments received from the City Transportation Engineer express agreement with the assessment presented by Lancaster Mobley and the opinion that, as outlined, the proposed text amendment remains compliant with the Transportation Planning Rule.

As previously noted, comments received expressed concern with traffic impacts associated with RV Park use of the property but did not provide fact-based analysis to rebut the findings of the information provided by the applicant and affirmed by the City Transportation Engineer.

Based on this information, staff finds this criterion is met.

#### V. ATTACHMENTS

- A. Amendment Summary Matrix
- B. Project Record
  - Application 1-25-24 Master Planning Application Form
  - Application 1-25-24 Title Report
  - Application 1-25-24 Burden of Proof Narrative
  - Application 1-25-24 Exhibit A (Proposed Text Amendment Chapter 2.12 Mark Up)
  - Application 1-25-24 Exhibit B 1 (Proposed Text Amendment Chapter 2.12 Clean)
  - Application 1-25-24 Exhibit B 2 (Proposed Text Amendments Chapter 1.3 Clean)
  - Application 1-25-24 Exhibit C (Neighborhood Meeting Notice)
  - Application 1-25-24 Exhibit C (Neighborhood Meeting Sign In Sheet)
  - Application 1-25-24 Exhibit D (RVIA Oregon Annual Impact))
  - Application 1-25-24 Exhibit E (Visitor Opportunity Study)
  - Application 1-25-24 Exhibit F (Lancaster Mobley Trip Generation and Transportation Planning Rule Analysis)
  - Public Comment 2-8-24 Anderson Email
  - Public Comment 2-8-24 Davis Email
  - Public Comment 2-8-24 Gardner (Morgridge) Email
  - Public Comment 2-8-24 Gardner Email
  - Public Comment 2-8-24 Hallenberg Email
  - Public Comment 2-8-24 Lamb Email
  - Public Comment 2-8-24 Pfeiffer Email
  - Public Comment 2-8-24 Riede Email
  - Public Comment 2-8-24 Rullman Email
  - Public Comment 2-8-24 Snyder Email
  - Public Comment 2-8-24 Stevens Email
  - Public Comment 2-9-24 Hamerly Email
  - Public Comment 2-9-24 Pfeiffer Email
  - Public Comment 2-12-24 Davis Email
  - Public Comment 2-13-24 Gardner Email
  - Public Comment 2-13-24 Newman Email

File No. TA 24-01 Page 17 of 18

### **CITY OF SISTERS**

# **Planning Commission**

- Public Comment 2-14-24 Nicol Email
- Notice 2-14-24 Staff Email Notice of Application to Agencies / Request for Comment
- Notice 2-15-24 Email Confirmation of DLCD Notice
- Agency Comment 2-16-24 Scheid (DSBSD) Email
- Agency Comment 2-20-24 Perkins (CEC) Email
- Agency Comment 2-29-24 Pike (ODA) Email
- Application 3-4-24 Skidmore (Applicant) Email
- Staff Report 3-7-24 Planning Commission Workshop
- Notice 3-8-24 Affidavit of Mailing PC Measure 56 Notice of Public Hearing
- Notice 3-8-24 Affidavit of Mailing PC Notice of Public Hearing
- Notice 3-14-24 Staff Email PC Notice of Public Hearing Cancelation
- Application 3-14-24 Skidmore (Applicant) Email Application Addendum 1
- Agency Comment 3-14-24 Bessman (Transportation Engineering) Email
- Notice 3-15-24 Affidavit of Mailing PC Notice of Public Hearing Cancelation
- Public Comment 3-16-24 Warnholtz Email
- Public Comment 3-21-24 Stephens Email
- Staff Report 3-21-24 Planning Commission Workshop
- Notice 3-29-24 Affidavit of Publication Notice of Public Hearing
- Notice 4-4-24 Affidavit of Mailing PC Measure 56 Notice of Public Hearing
- Notice 4-4-24 Affidavit of Mailing PC Notice of Public Hearing

File No. TA 24-01 Page 18 of 18

Code Section	Proposed Amendment	Applicant Explanation for Amendment	Staff Comment
1.3.300 Definitions	sleeping accommodations to the public for charge."	The applicant has proposed amending the Sisters Development code to add the term "Lodging Establishment" to provide a consistent, defined term for overnight accommodations in various zoning districts. This definition provides for various approaches to overnight accommodations – from individual cabins to more traditional hotel type structures to "Glamping" options. Other sections of the Sisters Development Code list "Hotel" and "Motel" as permitted uses. However, those terms are not defined in the Sisters Development Code. In initial conversations with staff, there was recognition that a consistent, defined term would be a benefit in the administration of the Sisters Development Code.	Staff finds the addition of this term is <b>SUBSTANTIVE</b> .  This will expand the allowed overnight accommodation options in the TC District. With that said, it is not needed to facilitate the primary intent of the amendments and could be removed if determined to have unintended consequence or it too broad. If removed, the recommendation should consider inclusion of "hotel" and "motel" as alternatives to allow the intended overnight night accommodations. This terminology would be consistent with other commercial zone districts.  Defining the term "Lodging establishment" in Chapter 1.3 is technically applicable to the entirety of the SDC where used. However, the term will only be used and be applicable in the TC District unless adoption for other districts as part of a separate amendment process.  Staff notes "Hotel," "Motel," and "Resort" are not defined in the SDC. As such, SDC 1.3.100 indicated the commonly accepted definition used in Webster's Third New International Dictionary of the English Language, Unabridged, shall be considered the standard reference <sup>1</sup> . "Building" and "Structure" are defined in the SDC as specified in SDC 1.3.300 <sup>2</sup> . These terms can include a wide range of improvements.
2.12.100 Purpose	The purpose of the Sun Ranch Tourist Commercial district is to	The purpose statement was edited to highlight the focus on tourism-based uses to attract the traveling public and also highlight the focus on creating gathering space for locals as well. The reference to the early 1900s Rural Farm/Ranch House special design standards was removed as the applicant is seeking to revert back to the 1880s Western Design Theme for any built structures.	Staff finds the changes to the purpose statement are SUBSTANTIVE.  The amendment is warranted to reflect the amendments as proposed and the renewed vision for the TC District.
2.12.200 Applicability		The applicability section is not needed to define where the standards of the Sun Ranch Tourist Commercial district apply. Chapter 2.1 Land Use District Administration of the Sisters Development Code explains how regulations apply within the various zoning districts. This was done for consistency with the remainder of the Sisters Development Code. As a result, the numbering protocol for the remaining sections has changed (ie, 2.1.200 is proposed to be the section for "Uses.")	Staff finds this amendment is <b>NOT SUBSTANTIVE.</b> Most other zone districts do not include an applicability section. Staff concurs with the statement by the applicant's explanation of the amendment and emphasizes the point that most zone district chapters do not include an applicability section based on applicability criteria in SDC 2.1.  Staff further highlights that removal of this section triggers necessary changes to the numbering protocol of remaining sections.
2.12.300 Permitted Uses		This section is now 2.12.200 versus 2.12.300 due to deletion of the Applicability section. The word "Permitted" was removed from the title for consistency with the rest of Sisters Development Code. The use-	Staff finds this amendment is <b>NOT SUBSTANTIVE</b> .  This formatting provides consistency with the formatting of the majority

¹ Webster's Third New International Dictionary of the English Language, Unabridged, defines "Hotel: an establishment that provides lodging and usually meals, entertainment, and various personal services for the public," "Motel: : an establishment which provides lodging and parking and in which the rooms are usually accessible from an outdoor parking area," and "Resort (2)(c)(2): : a place designed to provide recreation, entertainment, and accommodation especially to vacationers : a community or establishment whose purpose or main industry is catering to vacationers."

<sup>&</sup>lt;sup>2</sup> SDC 1.3.300 defines "Building – Any structure used or intended for supporting or sheltering any use or occupancy," and "Structure- Any object constructed in or on the ground. Structure includes buildings, decks, fences, towers, flag poles, signs, and other similar objects. Structure does not include uncovered paved areas or vegetative landscaping materials."

Code Section	Proposed Amendment	Applicant Explanation for Amendment	Staff Comment				
		table was retitled as 2.12.1 as it is the first table in this section of the zoning district and was changed to contain the correct reference.	of the SDC.				
Table 2.12.300 (New Table 2.12.1)		Removed the "Cottages" use. When the SRTC was initially proposed, the cottages were meant to be units of overnight accommodation. The City now has a specific definition for cottages that refers to small houses used as accessory dwelling units or in master planned cottage developments. The Hotel & Lodging Establishments use is proposed to allow various types of structures to be used for overnight accommodations - including cottage structures or others as explained below.	Staff finds this amendment is <b>SUBSTANTIVE</b> .  Overnight accommodation in the TC District are currently limited to cottages as specified. Staff concurs with the applicant that this use would be accommodated under the "hotel" and "Lodging Establishment" uses proposed and thereby making "cottages" as a permitted use unnecessary.				
	Add "Hotel & Lodging Establishments" as permitted use.	Code. The applicant proposes the "Hotel & Lodging Establishments" term to provide for the broad range of lodging options that the "Lodging Facilities" term sought to cover including things like traditional hotel structures, cabins, "glamping" type facilities and other types of lodging.	Staff finds the addition of this use category is <b>SUBSTANTIVE</b> .  The inclusion expands the allowed overnight accommodation uses beyond the current "cottage" use.  "Hotel" and "Lodging Establishment" were previously discussed in detail. Staff notes the terms "cabin" and "glamping" are not defined in the SDC.				
		The proposed code language deletes the "Office" use as it was initially envisioned to be an accessory use to a lodging establishment or other permitted use. Offices in conjunction with permitted uses will still be permitted as an "Accessory Use." The zone was never intended to permit stand-alone office buildings. In keeping with the inter-related nature of the Sun Ranch area, office buildings and similar would be in the Sun Ranch Business Park [North Sisters Business Park].	Staff finds the removal of "office" as permitted use is <b>SUBSTANTIVE</b> . An office building is currently permitted but would not be as proposed but is not substantive in the resulting development potential. The outcome of allowing office as accessory use is consistent with how such accessory uses are accommodated in other zone districts in the SDC.				
		and was considered to be covered by the Lodging Facilities use. However, "Hostel" is a defined use in the Sisters Development Code and is therefore added as a separate use.	Staff finds the addition of this use category is <b>SUBSTANTIVE</b> .  The inclusion expands the allowed overnight accommodation uses beyond the current "cottage" use.  Staff notes the terms "cabin" and "glamping" are not defined in the SDC.				
		with other sections of the Sisters Development Code. The City has	Staff finds this amendment is <b>NOT SUBSTANTIVE</b> .  It simply provides consistency with the formatting of the majority of the SDC.				
	Remove "Saunas, steam rooms, hot tubs, exercise equipment facilities and other spa-related uses" as a permitted use.		Staff finds this amendment is <b>NOT SUBSTANTIVE</b> .  It is consistent with how such accessory uses are accommodated in other zone districts.				
	Replace "Amusement Use" with "Retail sales establishment limited to 1000 square feet."	The Amusement Uses was intended to allow for facilities that would appeal to guests of the property - bike rentals, etc. Most amusement uses envisioned for the SRTC are Accessory Uses - like fire pits or seating areas. The retail sales establishment use was proposed to permit a smaller retail use that would appeal to visitors and would allow for rental and sales of recreational or other items.	Staff finds this amendment is <b>SUBSTANTIVE</b> .  "Amusement Use" is a defined term in the SDC <sup>3</sup> that encompasses a variety uses. This amendment will instead allow small scale retail uses.				

<sup>&</sup>lt;sup>3</sup> SDC 1.3.300 defines "Amusement use – A building or site that provides a means of entertainment that is not otherwise defined (arcade, bowling alley, billiard parlor, etc)."

Code Section	Proposed Amendment	Applicant Explanation for Amendment	Staff Comment				
		The change proposed is to delete the reference to section 2.12.1000 which contained specific regulations for such uses such as hours of operation and special setbacks. The proposed language deletes that section of the code and ties the use back to its definition in Section 1.3 of the Sisters Development Code.	Staff finds this amendment is <b>SUBSTANTIVE</b> .  This amendment changes how "Neighborhood Markets <sup>4</sup> " are permitted to operate in the TC District. Removing the special use standards of SDC 2.12.1000 will result in no restriction of the hours operation or the 1,000 square feet maximum, thereby providing the potential for market that is a maximum of 6,000 square feet.				
	Remove "Laundry Establishment…"	The initial proposed use is a usual and customary accessory use associated with Hotel and Lodging Establishments, Hostels, and RV Parks.	Staff finds this amendment is <b>NOT SUBSTANTIVE</b> .  It is consistent with how such accessory uses are accommodated in other zone districts in the SDC.				
	Remove "Multi-use trails and paths."	Lodging Establishments, Hostels, RV Parks and commercial zones in	Staff finds this amendment is <b>NOT SUBSTANTIVE</b> .  It is consistent with how such accessory uses are accommodated in other zone districts in the SDC.				
		Hotel & Lodging Establishments, Eating and Drinking Establishments	Staff finds this amendment is <b>NOT SUBSTANTIVE</b> .  It is consistent with how such accessory uses are accommodated in other zone districts in the SDC. With that said, the recommendation may consider such a use is viable as a standalone primary use and not only as an accessory use.				
	Remove "Decks, docks,"	ponds onsite. The property possesses certificated water rights. These	Staff finds this amendment is <b>NOT SUBSTANTIVE</b> . It is consistent with how such accessory uses are accommodated in other zone districts in the SDC.				
	center" as a Conditional Use with "Community Centers and similar uses" as a Permitted Use.	portions of and is defined within the Sisters Development Code. The Conditional Use review is proposed to be removed as community centers are not required to be reviewed through a conditional use process in other commercial districts.	Staff finds this amendment is <b>SUBSTANTIVE</b> only in changing the use from Conditional Use to Permitted use.  Staff recognizes the applicant is correct in noting that Community Centers are allowed as a permitted use, not conditional, in the Public Facility and Institutional, Downtown Commercial, and Highway Commercial Districts. In contrast, Community Center is a conditional use in the Residential and Multi-Family Residential Districts.  Staff finds the current reference to "Special events/meeting facility" and "reception hall" is not needed as such uses are included in the more general "community center and similar uses" use category.				
		accommodations that cater to that growing segment of the tourism market and has the potential for providing a year-facility.	Staff finds the addition of this use category is <b>SUBSTANTIVE</b> .  SDC 2.15.1700 includes standards specific to RV Parks.  Staff suggests consideration of additional special use standards to address length of stay, provided amenities, and the intensity and scale of such a use if there is concern with compatibility and off-site visual, noise, light, or other impacts of such a use in the TC District.				
	Add "Park" as permitted use.	"Park" use is proposed as a permissible use which allows the property owner to consider development of a dog park area or pickleball court	Staff finds the addition of this use category is <b>SUBSTANTIVE</b> .  "Park" is a defined term in the SDC <sup>5</sup> . As indicated in the definition, a				

<sup>&</sup>lt;sup>4</sup> SDC 1.3.300 defines "Neighborhood Market – A small grocery store, 6,000 square feet or smaller."

<sup>5</sup> SDC 1.3.300 defines "Park – Public or privately owned land set apart and devoted to the purposes of pleasure, recreation, ornament, light and air for the general public. Parks may include picnic areas, playgrounds, indoor recreation facilities, athletic fields, courts, amphitheatres and open space."

Code Section	Proposed Amendment	Applicant Explanation for Amendment	Staff Comment
			park can include a variety of amenities of increasing intensity and scale.  Staff suggests consideration of special use standards if there is concern with the potential intensity and scale of such a use in the TC District.
	Add reference to SDC 4.8 that is applicable to similar use code interpretation review process.	The applicant did not provide specific explanation for removing the requirements of this section.	Staff finds this amendment is <b>NOT SUBSTANTIVE</b> .  The change provides reference to the code interpretation section that is applicable such similar use rulings.
	Remove "Utility service lines" as permitted use.	property. There is no reason to call this out as a permissible use nor	Staff finds this amendment is <b>NOT SUBSTANTIVE</b> .  Staff concurs with the applicant's conclusion that such utility service lines are part of development of a property and, thereby, not a standalone use.
	Reformat and replace "Auto-oriented uses and drive-through uses with "auto-dependent uses and drive-through facilities."	The Prohibited Uses section of Table 2.12.1 was updated to be consistent with the Use table in the Downtown Commercial District. The existing SRTC zone prohibits "Auto-oriented uses and drive-through uses." Those terms are not defined. The Prohibited Uses section of table 2.12.1 now contains "auto-dependent uses and drive-through uses" both of which are defined in the Sisters Development Code.	Staff finds this amendment is <b>NOT SUBSTANTIVE</b> .  It provides consistency with the formatting of the majority of the SDC and use of the defied "auto-dependent use". "Auto-oriented use" is not a defined term.
		If the use isn't contained in the permissible uses section of Table 2.12.1 it isn't permissible.	Staff finds this amendment is <b>NOT SUBSTANTIVE</b> .  This opinion is based on the fundamental code construct that if the use is not identified as a permissible use in a zone and is allowed in a different zone then the use, by default, is not permitted in the TC District.
2.1.400 Lot Requirements (New Table 2.12.2)	Change Section from 2.12.400 to 2.12.300, replaced "Lot Requirements" with "Development Standards," reworded introductory statement, as reformatted development standards of sections 2.7.500-900 into new Table 2.12.2.	The language was edited to be more concise. The regulations contained in sections 2.12.400 through 2.12.900 are now contained in proposed table 2.12.2.	Staff finds this amendment is <b>NOT SUBSTANTIVE</b> .  It provides consistency with the formatting of the majority of the SDC.
2.1.500 Height Regulations (New Table 2.12.2)	Added to new Table 2.12.2. No change to requirement.	The language was edited to be more concise. The Runway Protection Zone regulations are now referenced as such in the Comments/Other Requirements column: "Compliance with the requirements of the Runway Protection Zone is required (See section 2.11)." The regulations contained in sections 2.12.400 through 2.12.900 are now contained in table 2.12.2.	Staff finds this amendment is <b>NOT SUBSTANTIVE</b> .  It provides consistency with the formatting of the majority of the SDC.
2.1.600 Setbacks and Buffering (New Table 2.12.2)	Added to new Table 2.12.2. See also the proposed Table 2.12.2 for the various setback and buffering standards.	regulations about what portions of structures are subject to setbacks. There is no need to reference the variance process here or elsewhere in the Sun Ranch Tourist Commercial district. The regulations contained in sections 2.12.400 through 2.12.900 are now contained in	Staff finds the addition of this use category is <b>SUBSTANTIVE</b> .  While the proposed standards are consistent with similar standards on the Downtown Commercial and Highway Commercial District, the proposed amendment removes the increased setback requirements currently applicable in the TC District.  Staff suggests determination of if these increased setback standards are warranted in the TC District and, therefore, be retained.

Code Section	Proposed Amendment	Applicant Explanation for Amendment	Staff Comment			
2.12.700 Lot Coverage (New Table 2.12.2)	Added to new Table 2.12.2. No change to requirement.	Simplified the language without losing the intent. The regulations contained in sections 2.12.400 through 2.12.900 are now contained in table 2.12.2	Staff finds this amendment is <b>NOT SUBSTANTIVE</b> .  It provides consistency with the formatting of the majority of the SDC.			
2.12.800 Off Street Parking (New Table 2.12.2)	Added to new Table 2.12.2. No change to requirement.	The language was edited to be more concise. The regulations contained in sections 2.12.400 through 2.12.900 are now contained in table 2.12.2.	Staff finds this amendment is <b>NOT SUBSTANTIVE</b> .  It provides consistency with the formatting of the majority of the SDC.			
2.12.900 Landscape Standards (New Table 2.12.2)	Added to new Table 2.12.2. No change to requirement.	The regulations contained in sections 2.12.400 through 2.12.900 are now contained in table 2.12.2.	Staff finds this amendment is <b>NOT SUBSTANTIVE</b> .  It provides consistency with the formatting of the majority of the SDC.			
2.12.1000 Special Standards for Certain Uses	Remove special standards applicable to Neighborhood Markets, Laundry Establishments, and Cottages.		Staff finds this amendment is <b>SUBSTANTIVE</b> .  Removal of this section eliminates the 1,000 square-foot size limit, hours of operation for a neighborhood market, and 50-foot setback from Camp Polk Road and Barclay Drive. Instead, the maximum 6,000 square-foot size for all neighborhood markets would apply.			
2.12.1100 Design Theme	Remove 1900s Rural Farm/Ranch House Design Theme.	structures on the property.	Staff finds this amendment is <b>SUBSTANTIVE</b> .  The existing 1900s Rural Farm/Ranch House Design Theme is only applicable to the TC District. If removed, the Western Frontier Architectural Design Theme of SDC 2.15.2600 will be applicable to a new, reconstructed, or remodeled uses in the TC district. This is consistent with all other commercial districts.  Staff notes that if this amendment is approved a corresponding amendment to SDC 2.15.2600(B) is required to remove reference to the exception for the TC District.			

520 E. Cascade Avenue   PO Box 39 - S	Sisters, Or 97759   ph. (541) 549-6022   <u>ww</u>	w.ci.sisters.or.us CITY OF SISTE
		EST. 1946
☐ Accessory Dwelling	☐ Lot Consolidation	Re-plat
Annexation (III/IV)	☐ Lot Line Adjustment	Short Term Rental
☐ Appeal	☐ Lot of Record Verification	☐ Site Plan Review
☐ Code Text Amendment	☐ Master Plan	Subdivision
Comp. Plan Amendment	☐ Minor Conditional Use	☐ Temporary Use Permit
☐ Conditional Use Permit	☐ Minor/Major Variance	☐ Time Extension
☐ Final Plat Review	Modification	☐ Zone Change
☐ Home Occupation	Partition	Other Text Amendment
pplicant Information		ne le
	correspondence and contact from the City unless oth	er arrangements are made in writing.  Jon Skidmore
Name		Phone
211 NW Wilmington Ave,	Bend, OR 97703	jonski826@gmail.com
Address	20113, 011 07 7 00	Email Email
		Liliali
Property Owner Information  Lake House Inn, LLC		Ernie Larrabee
Name		Phone
160 S. Oak Street #147		ernest@larrabeeroofing.com
Address		Email
Property Information		
69013 Camp Polk Road		4.61 Acres
Address		Property Size (Acres or Square Feet)
15-10-04, Tax lot 1101		R R Committee
Tax Lot Number(s)		
Sun Ranch Tourist Commercial	Commercial	
Existing Zoning of Property	Comprehensive Plan Designation	
existing Zoning of Property	Comprehensive Plan Designation	
Describe Project/Request: A series	of text amendments are req	uested for the Sun Ranch
Tourist Commercial Zonin	g District to expand the type	s of uses permissible on site
clarify uses permissible, a	nd edit for consistency with	Sisters Development Code.
Applicant Signature:	Teuse	Date: 01/19/24
720	Langelee	Date: 1/16/24
Property Owner Signature:		
Property Owner Signature:		100
399-300	File No.: TA 24-01	Check No. 1296/549

Use this table to determine the documents/maps needed to complete your application package. Incomplete application packets will delay the processing of your application.	Filing Fee	eds Analysis		nditions	Plan			Report			ng Plan	zation	u	ıting	awing	ction
X – Information is required, O – Other Information may be required, SEE PLANNING STAFF	Application & Fil	Burden of Proof / Needs Analysis	Other Studies	Existing Site Conditions	Proposed Site Pl	Elevations	Floor Plans	Preliminary Title Report	Tentative Plat	Landscape Plan	Drainage / Grading Plan	Letter of Authorization	Legal Description	Dark Skies Lighting	PDFs of Each Drawing	Refer to Code section
Annexation	X	X	0	No. of the		No as		Х				X	X		Mark.	X
Appeal	х	X	Х											David of the last		X
Code Interpretation	Х	X										4		4	100	Х
Code Text Amendment	X	X	0	DIE I			7-1	- 1		17 11 70	1327			15		X
Comp. Plan Amend.	X	X	0									n.		(gart	658	X
Conditional Use Permit	Х	X	0	Х	Х	Х	Х	Х		Х	X	X	0		Х	Х
Development Review	X	X		X	X	0	0	X	7-9-2	-1-		X			0	X
Flood Plain Review	X	X	36.11	X	X	10 m	1	X			762	X	(440000	New or Assessment	Х	X
Home Occupation Permit	X			X	X	Х	X	Х		= 1	0	X			Х	Х
Lot Line Adjustment	Χ	Х						Х	Х			X	Х		Х	X
Lot Consolidation	X	X						Х	Х			X	X	1.1	X	X
Master Plan Development	Χ	Х	0	X	Х	0	0	X	Х	Х	X	Х	Х		Х	X
Partition	X	X	0	X	X			X	Х			X			X	X
Replat	X	X	0	X	Х			Х	Х			Х		i	Х	X
Site Plan Review	X	X	0	X	X	X	Х	X		X	X	X	X	X	X	X
Subdivision	X	X	0	Х	Х			Х	Х			X			Х	X
Temporary Use Permit	X	X	0	Х	Х	0	0	х		1		X	1	4,4	X	X
Time Extension	Х										10.2	0	1, , , ,			Х
Variance	X	X	0	Х	Х	0	0	X	0	0	0	X			Х	Х
Zone Change	Х	Х	0					Х				X				Х
Accessory Dwelling	X	X	0	X	X	X	X	X	1	5/10		0		X	Х	X

# **Application Requirements**

	owing application requirements shall be submitted, unless indicated otherwise. Applicant may be required to submit al copies upon staff's request.
	APPLICATION (one copy) with FEE. Note: Please refer to fee schedule.
	<b>PDF's OF EACH DRAWING</b> . PDF's of all application materials listed in this section shall be provided at the time of application.
	<b>BURDEN OF PROOF</b> or <b>NEEDS ANALYSIS</b> . Scope of this document will vary according to the complexity of the Code Standards and Criteria that are used to review each application. Burden of proof shall include references to <u>all</u> applicable code sections. Questions regarding which code sections apply shall be directed to the Community Development Department staff.
	<b>OTHER STUDIES</b> . Other studies, such as a Traffic Study, Impact Study or Soils Study may be required by the Community Development Director or designee according to the applicant's request. If required, the specific requirements needed by the City will be identified clearly/in writing, and within 30 days from the date the application is submitted to the City.
	SITE PLAN (Existing Conditions). One (1) 18 x 24-inch minimum site plan and one (1) 11 x 17 reduction of the site plan.
	SITE PLAN (Proposed Project). One (1) 18 x 24-inch minimum site plan and one (1) 11 x 17 reduction of the site plan.
	<b>ELEVATIONS</b> . One (1) 18 x 24 inch minimum elevation drawing, and one (1) 11 x 17 reduction of the elevation drawings.
	FLOOR PLANS. One (1) 18 x 24 inch minimum floorplan drawing, and one (1) 11 x 17 reduction of the floorplan drawings.
	<b>PRELIMINARY TITLE REPORT</b> . A preliminary title report, subdivision guarantee, deed or equivalent documentation not older than six (6) months which shows any and all easements affecting the project site. Note: this document must disclose easements recorded on the subject property, or it will not be accepted as meeting the submittal criteria.
	<b>TENTATIVE PLAT</b> . One (1) copy of a tentative subdivision or parcel plat; 18 x 24 inches minimum. One (1) 11 x 17 reduced copy of the subdivision or partition plat shall also be provided.
	LANDSCAPE PLAN. One (1) 18 x 24-inch minimum landscape plan and one (1) 11 x 17 reduction of the landscape plan. Plan shall show tree / plant specie(s), coverage and sizes at time of planting, and approximate / type of irrigation system(s) to be used. Significant trees (8" or greater DBH) shall be mapped and identified for preservation or removal.
	<b>GRADING AND DRAINAGE PLAN</b> . One (1) 18 x 24-inch minimum grading / drainage plans and one (1) 11 x 17 reduced version. Plan shall show on-site water retention, and shall be engineered to a 10 year / 24 hour event.
	<b>LETTER OF AUTHORIZATION</b> . A letter signed by the property owner and containing the original signature which authorizes an agent or representative to act in the behalf of the owner during the planning review process.
	<b>LEGAL DESCRIPTION</b> . A legal description of the entire project site (metes and bounds; subdivision or comparable acceptable legal description).
	<b>DARK SKIES LIGHTING</b> . A cut-sheet and/or photometric study identifying any exterior lighting fixtures to be installed for the development. The information will be evaluated for compliance with the Dark Skies Ordinance (SDC 2.15.2400).

Ver. 06/02/2022



RECEIVED

JAN 2 5 2024

CITY OF SISTERS

220 S Pine Street, Suite 102, Sisters, OR 97759 (541)548-9180 FAX (541)588-6601

### PRELIMINARY REPORT

ESCROW OFFICER: Tiana L. VanLanduyt

tvanlanduyt@westerntitle.com

541-548-9182

**ORDER NO.:** WT0145313

Revision 4-update taxes, add tax

account

TITLE OFFICER:

Sally Rust-Campbell

TO: Western Title & Escrow Company

220 S Pine Street, Suite 102

Sisters, OR 97759

ESCROW LICENSE NO.: 201110072 OWNER/SELLER: Sun Ranch Inn LLC BUYER/BORROWER: Lake House Inn, LLC

PROPERTY ADDRESS: 69013 Camp Polk Rd., Sisters, OR 97759

EFFECTIVE DATE: November 6, 2017, 05:00 PM

1. THE POLICY AND ENDORSEMENTS TO BE ISSUED AND THE RELATED CHARGES ARE:

	<b>AMOUNT</b>	PREMIUM
ALTA Owner's Policy 2006	\$ 1,425,000.00	\$ 2,738.00
Owner's Standard		
Proposed Insured: Lake House Inn, LLC		
ALTA Loan Policy 2006	\$ 1,282,500.00	\$ 100.00
Standard Lender's		
Proposed Insured: Dutch Pacific Properties Limited Partnership		
Government Lien Search		\$ 25.00

2. THE ESTATE OR INTEREST IN THE LAND HEREINAFTER DESCRIBED OR REFERRED TO COVERED BY THIS REPORT IS:

Fee Simple

TITLE TO SAID ESTATE OR INTEREST AT THE DATE HEREOF IS VESTED IN:

Sun Ranch Inn LLC, an Oregon limited liability company

4. THE LAND REFERRED TO IN THIS REPORT IS SITUATED IN THE COUNTY OF DESCHUTES, STATE OF OREGON, AND IS DESCRIBED AS FOLLOWS:

SEE EXHIBIT "A" ATTACHED HERETO AND MADE A PART HEREOF

Order No.: WT0145313 Revision 4-update taxes, add tax account

# **EXHIBIT "A"**Legal Description

A portion of the Southeast quarter of the Northwest quarter (SE1/4 NW1/4) and a portion of the Northeast Quarter of the Southwest Quarter (NE1/4 SW1/4) of Section Four (4), Township Fifteen (15) South, Range (10) East of the Willamette Meridian, Deschutes County, Oregon, described as follows:

Beginning at the center of Section Four (4); thence South 00° 05' 01" East, 329.94 feet; thence South 89° 49' 54" West, 396.08 feet; thence North 00° 05' 01" West, 329.94 feet; thence North 89° 49' 54" East, 33.65 feet; thence North 00° 05' 01" West, 240.38 feet; thence North 89° 49' 54" East, 362.43 feet; thence South 00° 05' 01" East, 240.38 feet to the Point of Beginning.

Order No.: WT0145313 Revision 4-update taxes, add tax account

AS OF THE DATE OF THIS REPORT, ITEMS TO BE CONSIDERED AND EXCEPTIONS TO COVERAGE IN ADDITION TO THE PRINTED EXCEPTIONS AND EXCLUSIONS IN THE POLICY FORM WOULD BE AS **FOLLOWS:** 

### **GENERAL EXCEPTIONS:**

- Taxes or assessments which are not shown as existing liens by the records of any taxing authority that 1. levies taxes or assessments on real property or by the Public Records; proceedings by a public agency which may result in taxes or assessments, or notices of such proceedings, whether or not shown by the records of such agency or by the Public Records.
- 2. Any facts, rights, interests or claims, which are not shown by the Public Records but which could be ascertained by an inspection of the Land or by making inquiry of persons in possession thereof.
- Easements, or claims of easement, which are not shown by the Public Records; reservations or 3. exceptions in patents or in Acts authorizing the issuance thereof; water rights, claims or title to water.
- Any encroachment (of existing improvements located on the Land onto adjoining land or of existing 4. improvements located on adjoining land onto the subject Land), encumbrance, violation, variation or adverse circumstance affecting the Title that would be disclosed by an accurate and complete land survey of the subject Land.
- 5. Any lien or right to a lien for services, labor, material, equipment rental or workers compensation heretofore or hereafter furnished, imposed by law and not shown by the Public Records.

#### SPECIFIC ITEMS AND EXCEPTIONS:

Note: Property taxes for the fiscal year shown below are paid in full. 6.

Fiscal Year:

2017-2018

Amount:

\$3,766,63

Levy Code:

6001

Account No.:

142999

Map No.:

1510040001101

Note: Property taxes for the fiscal year shown below are paid in full.

Fiscal Year:

2017-2018

Amount:

\$1,771.57

Levy Code:

6045

Account No.:

243693

Map No.:

1510040001101

Prior to close of escrow, please contact the Tax Collector's Office to confirm all amounts owing, including current fiscal year taxes, supplemental taxes, escaped assessments and any delinquencies.

- [Intentionally Deleted] 7.
- Regulations, including levies, liens, assessments, water and irrigation rights and easements for ditches 8. and canals of the Three Sisters Irrigation District.

Order No.: WT0145313 Revision 4-update taxes, add tax account

9. Easement(s) shown below and rights incidental thereto, as granted in a document:

Granted to:

State of Oregon acting by and through the State Board of Aeronautics

Recording Date:

June 29, 1967

Recording No:

154-14

Terms, provisions and conditions, including, but not limited to, maintenance provisions, and a covenant to 10. share the costs of maintenance, contained in Easement

Recording Date:

November 19, 1987

Recording No.:

154-2881

11. Note: Well Ownership Identification Form containing a Well Identification Number and other information. This informational note will not appear in the title insurance policy as this recorded form is not a matter within the scope of policy coverages.

Recording Date: 09/13/1999 Recording No.: 99-44043

12. Easement(s) shown below and rights incidental thereto, as granted in a document:

Granted to:

State of Oregon, by and through its Department of Transportation

Recording Date:

November 8, 2012

Recording No:

2012-044959

Utility Reimbursement Agreement, including the terms and provisions thereof, 13.

Recording Date:

April 25, 2014

Recording No.:

2014-12627

14. Utility Reimbursement Agreement, including the terms and provisions thereof,

Recording Date:

April 25, 2014

Recording No.:

2014-12628

15. Shared Well Use Agreement and Access Easement,

Recording Date:

July 1, 2015

Recording No.:

2015-026612

Re-Recording Date: October 28, 2015

Recording No.:

2015-044307

- 16. Existing leases and tenancies, if any, and any interests that may appear upon examination of such leases.
- The Company will require an ALTA/ACSM LAND TITLE SURVEY. If the owner of the Land the subject of 17. this transaction is in possession of a current ALTA/ACSM LAND TITLE SURVEY, the Company will require that said survey be submitted for review and approval; otherwise, a new survey, satisfactory to the Company, must be prepared by a licensed land surveyor and supplied to the Company prior to the close of escrow.

The Company reserves the right to add additional items or make further requirements after review of the requested documentation.

Order No.: WT0145313
Revision 4-update taxes, add tax account

18. The Company will require the following documents for review prior to the issuance of any title insurance predicated upon a conveyance or encumbrance from the entity named below.

Limited Liability Company: Sun Ranch Inn

- a. A copy of its operating agreement, if any, and any and all amendments, supplements and/or modifications thereto, certified by the appropriate manager or member.
- b. If a domestic Limited Liability Company, a copy of its Articles of Organization and all amendment thereto with the appropriate filing stamps.
- c. If the Limited Liability Company is member-managed a full and complete current list of members certified by the appropriate manager or member.
- d. A current dated certificate of good standing from the proper governmental authority of the state in which the entity was created
- e. If less than all members, or managers, as appropriate, will be executing the closing documents, furnish evidence of the authority of those signing.

The Company reserves the right to add additional items or make further requirements after review of the requested documentation.

Notice: Please be aware that due to the conflict between federal and state laws concerning the cultivation, distribution, manufacture or sale of marijuana, the Company is not able to close or insure any transaction involving Land that is associated with these activities.

- A. In addition to the standard policy exceptions, the exceptions enumerated above shall appear on the final 2006 ALTA Policy unless removed prior to issuance.
- B. Note: There are NO conveyances affecting said Land recorded within 24 months of the date of this report.
- C. Note: There are no matters against the party(ies) shown below which would appear as exceptions to coverage in a title insurance product:

Parties: Lake House Inn, LLC

Order No.: WT0145313 Revision 4-update taxes, add tax account

The Company will require the following documents for review prior to the issuance of any title insurance D. predicated upon a conveyance or encumbrance from the entity named below.

Limited Liability Company: Lake House Inn, LLC

- a. A copy of its operating agreement, if any, and any and all amendments, supplements and/or modifications thereto, certified by the appropriate manager or member.
- b. If a domestic Limited Liability Company, a copy of its Articles of Organization and all amendment thereto with the appropriate filing stamps.
- c. If the Limited Liability Company is member-managed a full and complete current list of members certified by the appropriate manager or member.
- d. A current dated certificate of good standing from the proper governmental authority of the state in which the entity was created
- e. If less than all members, or managers, as appropriate, will be executing the closing documents, furnish evidence of the authority of those signing.

The Company reserves the right to add additional items or make further requirements after review of the requested documentation.

Note: In the event title to said Land is acquired by the party(s) named below, the policy(s), when issued, E. will show the following additional item(s) in Schedule B, unless disposed of to the satisfaction of the Company:

Party(s):

Ernest Larrabee and Amy Renae Larrabee

A tax lien for the amount shown and any other amounts due, in favor of the United States of America, assessed by the District Director of Internal Revenue.

Federal Serial No.: 280541517

Taxpayer:

Ernest and Amy Larrabee

Amount:

\$112,758.40

Recording Date:

October 10, 2017

Recording No:

2017-40387

- THE FOLLOWING NOTICE IS REQUIRED BY STATE LAW: YOU WILL BE REVIEWING, APPROVING F. AND SIGNING IMPORTANT DOCUMENTS AT CLOSING. LEGAL CONSEQUENCES FOLLOW FROM THE SELECTION AND USE OF THESE DOCUMENTS. YOU MAY CONSULT AN ATTORNEY ABOUT THESE DOCUMENTS. YOU SHOULD CONSULT AN ATTORNEY IF YOU HAVE QUESTIONS OR CONCERNS ABOUT THE TRANSACTION OR ABOUT THE DOCUMENTS. IF YOU WISH TO REVIEW TRANSACTION DOCUMENTS THAT YOU HAVE NOT SEEN, PLEASE CONTACT THE ESCROW AGENT.
- Note: This map/plat is being furnished as an aid in locating the herein described Land in relation to G. adjoining streets, natural boundaries and other land. Except to the extent a policy of title insurance is expressly modified by endorsement, if any, the Company does not insure dimensions, distances or acreage shown thereon.

Order No.: WT0145313 Revision 4-update taxes, add tax account

H. Note: Recording charge per document for:
 Deschutes County - \$53.00 for the first page, \$5.00 for each additional page

E-recording fee is an additional \$5.00 per document

Send Recording Packages to:

Western Title & Escrow Company Attention: Recording 360 SW Bond, Suite 100 Bend, OR 97702

Email: desrecording@westerntitle.com

# IN A MATTER BEFORE THE CITY OF SISTERS COMMUNITY DEVELOPMENT DEPARTMENT SUN RANCH TOURIST COMMERCIAL ZONE TEXT AMENDMENT REQUEST APPLICATION NARRATIVE

**Property** 

Lake House Inn

Owner/Applicant

160 S. Oak Street #147

Sisters, OR 97759

Applicant's

Skidmore Consulting, LLC

**Planning** 

Jon Skidmore

Consultant

211 NW Wilmington Ave.

Bend, OR 97703

jonski826@gmail.com

**Applicant's** 

Jennifer Bass Landscape Architecture

Landscape

2985 NE Worthington Ct.

Architect

Bend, OR 97701 541.241.6687 www.jb-la.com

Applicant's

**Lancaster Mobley Engineering** 

**Transportation** 

Melissa Webb

**Engineer** 

321 SW 4th Avenue, Suite 400

Portland, OR 97204

**Applicant's Civil** 

Ashley & Vance Engineering

**Engineer** 

Jack Mitchell, PE 33 NW Franklin Ave. Bend, OR 97703

**Subject Property** 

69013 Camp Polk Road, Sisters, OR 97759 (Township 15 South, Range 10

East, Section 04, Tax lot 1101)

Proposal:

Applicant requests approval for a Development Code Text Amendment to

section 2.12 of the Sisters Development Code (Sun Ranch Tourist

Commercial District) and section 1.3 of the Sisters Development Code to

add a new term (Lodging Establishment).

### I. APPLICABLE REVIEW CRITERIA:

The following laws provide the relevant approval criteria for the City's review of this application:

# The City of Sisters Comprehensive Plan

Section 1 – Public Involvement

Section 2 – Land Use

Section 8 – Economy

City of Sisters Economic Opportunities Analysis

# The City of Sisters Development Code (SDC)

Chapter 1.3, Definitions

Chapter 2.12, Sun Ranch Tourist Commercial

Chapter 4.1.600, Type IV Procedure (Legislative)

Chapter 4.7, Land Use District Map and Text Amendments

### II. BASIC FINDINGS:

- **A. LOCATION:** The subject property is located 69013 Camp Polk Road on the northeast side of the city of Sisters. It is located at the northwest corner of Camp Polk Road and E. Barclay Avenue.
- **B. ZONING AND PLAN DESIGNATION:** The property is designated Commercial on the City's Comprehensive Plan map and zoned Sun Ranch Tourist Commercial (SRTC) per the City's zoning map and development code.
- **C. SITE DESCRIPTION:** The Sun Ranch Tourist Commercial Zone applies to roughly 6.20 acres of property described as:
  - 15-10-04, Tax lot 1101 (69013 Camp Polk Road)
  - The southern 100+/- feet of tax lot 1900 on Map 15-10-04BD (575 E Sun Ranch Drive)
  - The southern 100+/- feet of tax lot 1901 on Map 15-10-04BD (No address)

The property owned by the applicant is roughly 4.61 acres in size and is generally rectangular in shape with the longer sides running in a north/south direction. The property is bound by E. Barclay Drive on the south and Camp Polk Road on the east. E. Barclay Drive is classified as a collector by the City's Transportation System Plan (TSP). Camp Polk Road is also classified as a collector street by the TSP.

The property directly west on the southern half of the subject property is developed with a mini-storage facility (Sisters Self Storage). Directly west of the north portion of the property is vacant land within the Runway Protection Zone associated with the Sisters Eagle Airport. The lot directly north of the property is developed with a distillery business (Cascade Street

Distillery). The southern 100 feet of those two properties are within the Sun Ranch Tourist Commercial zoning district.

The property has an existing house on it that is in a state of disrepair. According to the Deschutes County Tax Assessor's office, it is 4067 square feet. That building has sat in a state of disrepair for more than 15 years and can't be remodeled in an economically feasible manner.

There are three other accessory buildings on site ranging in size from 80 to 440 square feet that are in various states of disrepair. A well house is on the western side of the property. The site once had two irrigation ponds on the north and south sides of the property which is evident from review of aerial photographs or walking the property. The property has certificated water rights for 4.95 acres per Permit G-13441 that will be used to irrigate landscaping and potentially for water features, such as ponds, on site.

The structures onsite will likely be torn down in preparation for a new development proposal. The existing structures will need to be demolished to assure safe use of the site for various anticipated future uses.

The lot is generally level, except for the areas where ponds once were. The southern frontage and the south half of the western property line is lined with arborvitaes. There are several mature conifer and deciduous trees scattered throughout the property. The ground cover consists of a variety of grasses, shrubs and brushes. A white fence runs along the eastern and southern property lines.

**D. BACKGROUND:** The subject property enjoys a long history in the Sisters community. The site once had a schoolhouse on it. The old residential structure onsite was originally constructed in 1947. That house was used as the home of the Hitchcock family and then the Conklin family. The house was used as a bed and breakfast from the 1980s through the early 2000s.

In 2004/2005, the previous owner of the subject property purchased this property and the 35+/- acres adjacent to the north and west. That owner worked with the City to create the Sun Ranch Industrial Park, Sun Ranch Residential District, and the Sun Ranch Tourist Commercial zone. These zoning districts were planned cohesively to leverage uses within the various districts for the benefit of residents and workers within those districts. For instance, the industrial district was planned to provide jobs for people who may live in the residential district. The Tourist Commercial district was planned to provide amenities such as eating and drinking establishments or overnight accommodations for the benefit of the residents of the residential zone or workers in the industrial park. That interplay is still very much a goal for the subject property. The zone was also planned to invite tourists as well as other Sisters community members t. The proposed text amendments seek to expand and clarify the permissible uses on site with those objectives in mind.

The SRTC district was created around a specific vision for the property. The uses permissible were tightly tailored to that vision. From 2004 through 2007, the previous owner worked with the city to create the entirety of the Sun Ranch concept. The bed and breakfast structure was meant to be a centerpiece of the SRTC zone. Remodeling of the bed and breakfast commenced to house a high-end restaurant about 2006/2007. The restaurateur that was heading the effort abandoned the project. The structure that was mid-renovation has sat unfinished since that time and is boarded up for safety reasons.

The vision for the SRTC zone in the mid-2000s is outdated at this point. Sisters was a different place at the time that the TC zoning district was created. For instance, Five Pine was still in initial phases of development. The housing stock in Sisters was extremely limited. There were fewer eating and drinking establishments in Sisters.

In 2007, the population of Sisters was 1,825 per the Portland State University Population Research Center <u>statistics</u>. PSU's Population Research Center <u>estimates</u> that the population of Sisters in 2025 will be 3,890. Since the economic recovery following the Great Recession, the Sun Ranch area has developed with a variety of businesses and residential units. This reality creates an opportunity to create a set of regulations that permit various uses in keeping with the intent of attracting tourists and locals alike. The vision for the property still includes overnight accommodations and food & beverage establishments but in different forms. This new vision includes higher end RV spaces that cater to the "vanlife" market and things like food carts, a tap house, corn hole, pickleball, small concert stage and other items that attract local and tourist visitors.

Currently, the purpose of the TC zone is:

"The purpose of the Sun Ranch Tourist Commercial district is to establish landmark lodging, dining, and recreation destinations and gathering places for business travelers, tourists and the residents of the area. The district is for commercial properties in transition areas between residential, light industrial and commercial areas. This district establishes commercial uses to complement adjacent mixed-use light industrial and residential districts. Special design standards apply to create a rural ranch setting separate from, but compatible with, the 1880s Western Frontier Architectural Design Theme. Another purpose of this district is to provide flexibility for expansion of lodging facilities and improve accessory components of the commercial lodging establishment such as meeting facilities, restaurant, bar, neighborhood market, etc."

The proposed, new language still aims to provide various tourism related uses to attract locals and tourists and to provide community gathering spaces.

"The purpose of the Sun Ranch Tourist Commercial district is to establish a variety of uses associated with tourism such as options for overnight accommodations, dining, entertainment, and recreation and to provide gathering space and uses that attract business travelers, tourists and members of the Sisters community alike."

Uses such as cabins for overnight rental are not as high in demand as other types of overnight accommodation. Food carts, tap rooms and recreational opportunities create places where people gather. The proposed text amendments seek to expand and clarify the types of uses on site but still honor the purpose of the district in its relationship to the community and the traveling public. Further, based on feedback from City staff, the proposed text amendments will put the SRTC zoning district into a format that is more consistent with the rest of the Sisters Development Code.

E. PROPOSAL: The applicant seeks approval of a series of text amendments to the existing SRTC zoning district (Chapter 2.12) and Chapter 1.3 of the Sisters Development Code. Some of the proposed amendments are based on staff feedback to gain consistency between the SRTC and the other sections of the Sisters Development Code (SDC). However, the majority of the text amendments proposed are geared towards expanding and clarifying the types of uses permitted on site. These uses provide the ability to serve the needs of the local community and serve the needs of travelers to Sisters. This has always been, and will continue to be, the focus and intent of the SRTC.

The proposed text amendments include but are not limited to the following key items:

- Define the term "Lodging Establishment" in Chapter 1.3 of the SDC.
- Update the Purpose Statement in Chapter 2.12 (SRTC).
- Add uses permissible in Chapter 2.12 (SRTC) including Hostel, RV Park including caretaker's residence, and Park.
- In consultation with City staff, remove many listed uses in the current SRTC as those
  uses would qualify as "Accessory uses." Examples of this include "Saunas", "Laundry
  establishment focusing on providing for the needs of guests", and "Multi-use trails
  and paths."
- Remove special standards for neighborhood market, laundry establishment and cottages.
- Remove the 1900s Rural Farm/Ranch House design theme and by default, implement the City's Western Frontier Architectural Design Theme.
- Format the SRTC in a manner more like the rest of the SDC including introduction of a table format for development requirements.

#### III. ANALYSIS & CONCLUSIONS:

**Sisters Development Code:** 

**Chapter 4.7 – Land Use District Map and Text Amendments** 

#### 4.7.100 Purpose

The purpose of this Chapter is to provide standards and procedures for legislative and quasijudicial amendments to this Code and the Land Use District map. These amendments will be referred to as "map and text amendments." Amendments may be necessary from time to time to reflect changing community conditions, needs and desires, to correct mistakes, or to address changes in the law.

#### 4.7.200 Legislative Amendments

Legislative amendments are policy decisions made by City Council. They are reviewed using the Type IV procedure in Chapter 4.1, Section 600 and shall conform to Section 4.7.600, as applicable.

**RESPONSE:** The text amendments are proposed for some of the reasons listed in the purpose statement above in Section 4.7.100 – changing community conditions, needs and desires. This is detailed further below in this narrative. The proposed text amendments are considered Legislative in nature as the amendments will impact the entirety of the Sun Ranch Tourist Commercial Zone and the entirety of the city with the proposed definition of "Lodging establishment." As such, the narrative addresses the criteria for the Type IV procedure found in Chapter 4.1.600. Section 4.7.600 is addressed below and in more detail addressing the criteria related to the Transportation Planning Rule in Chapter 4.1.600. Exhibit F is the Trip Generation and Transportation Planning Rule Analysis memo from Lancaster Mobley Engineers.

The proposed text amendments to the SRTC zone are attached as Exhibit A which is the track changes version, and Exhibit B provides a clean version of the proposed changes.

#### 4.7.600 Transportation Planning Rule Compliance

- A. When a development application includes a proposed comprehensive plan amendment or land use district change, the proposal shall be reviewed by the City to determine whether it significantly affects a transportation facility, in accordance with Oregon Administrative Rule (OAR) 660-012-0060. Significant means the proposal would:
  - 1. Change the functional classification of an existing or planned transportation facility. This would occur, for example, when a proposal is projected to cause future traffic to exceed the capacity of "collector" street classification, requiring a change in the classification to an "arterial" street, as identified by the Transportation System Plan; or
  - 2. Change the standards implementing a functional classification system; or
  - 3. Allow types or levels of land use that would result in levels of travel or access what are inconsistent with the functional classification of a transportation facility; or

- 4. The effect of the proposal would reduce the performance standards of a public utility or facility below the minimum acceptable level identified in the Transportation System Plan.
- B. Amendments to the Comprehensive Plan and land use standards which significantly affect a transportation facility shall assure that allowed land uses are consistent with the function, capacity, and level of service of the facility identified in the Transportation System Plan. This shall be accomplished by one of the following:
  - 1. Limiting allowed land uses to be consistent with the planned function of the transportation facility; or
  - 2. Amending the Transportation System Plan to ensure that existing, improved, or new transportation facilities are adequate to support the proposed land uses consistent with the requirement of the Transportation Planning Rule; or,
  - 3. Altering land use designations, densities, or design requirements to reduce demand for automobile travel and meet travel needs through other modes of transportation.

**RESPONSE:** The applicant's transportation engineer, Melissa Webb, PE with Lancaster Mobley Engineers provided a memo that analyses the trip generation from the proposed text amendments and addresses the Transportation Planning Rule (Exhibit F). This is further explained in the response to the criteria related to the Transportation Planning Rule in 4.1.600 below. Generally, what the memo explains is that the proposed new uses do not generate the volume of trips that would "significantly affect" the transportation system per OAR 660-012-0060.

The analysis compares the reasonable worse case scenarios from a trip generation standpoint comparing the trips that result from developing the property relying on the existing zoning allowances to trips resulting from the proposed new uses for the site (RV Park and Park). The analysis found that the trip generation potential from the existing zoning district language would produce a much higher volume of trips than the trips produced if the site were developed exclusively with the proposed new uses. Therefore, the proposed amendments do not adversely affect the City's transportation facilities.

#### Chapter 4.1 – Types of Applications and Review Procedures

#### 4.1.100 Purpose

The purpose of this chapter is to establish standard decision-making procedures that will enable the City, the applicant, and the public to reasonably review applications and participate in the local decision-making process in a timely and effective way.

#### 4.1.200 Description of Permit/Decision-Making Procedures

All land use and development permit applications, except building permits, shall be decided by using the procedures contained in this Chapter. General provisions for all permits are contained in Section 4.1.700. Specific procedures for certain types of permits are contained in Section 4.1.200 through 4.1.600. The procedure "type" assigned to each permit governs the decision-making process for that permit. There are four types of permit/decision-making procedures: Type I, II, III, and IV. These procedures are described in subsections A-D below. In addition, Table 4.1.200 lists all of the City's land use and development applications and their required permit procedure(s).

D. <u>Type IV Procedure (Legislative)</u>. Type IV procedures apply to legislative matters. Legislative matters involve the creation, revision, or large-scale implementation of public policy (e.g., adoption of land use regulations, zone changes, and comprehensive plan amendments which apply to entire districts). Type IV matters are considered initially by the Planning Commission with final decisions made by the City Council and appeals possible to the Oregon Land Use Board of Appeals.

**RESPONSE:** The applicant proposes text amendments to the SRTC zone and Chapter 1.3 (Definitions) of the City's Development Code. Again, the proposed text amendments include but are not limited to the following key items:

- Define the term "Lodging Establishment" in Chapter 1.3 of the SDC.
- Update the Purpose Statement in Chapter 2.12 (SRTC).
- Add uses permissible in Chapter 2.12 (SRTC) including Hostel, RV Park including caretaker's residence, and Park.
- In consultation with City staff, remove many listed uses in the current SRTC as those
  uses would qualify as "Accessory uses." Examples of this include "Saunas", "Laundry
  establishment focusing on providing for the needs of guests", and "Multi-use trails
  and paths."
- Remove special standards for neighborhood market, laundry establishment and cottages.
- Remove the 1900s Rural Farm/Ranch House design theme and by default, implement the City's Western Frontier Architectural Design Theme.
- Format the SRTC in a manner more like the rest of the SDC including introduction of a table format for development requirements.

The proposed text amendments to the SRTC district, if approved will apply to the entire zoning district. The proposed new definition for "Lodging establishment" will apply citywide. Therefore, this proposal is legislative in nature and will be reviewed through the City's Type IV procedures. The specific language proposed for the SRTC can be reviewed in Exhibits A (track changes version) and B (clean version).

**Chapter 4.1.600, Type IV Procedure (Legislative)** 

A. Application requirements. See 4.1.700.

**RESPONSE:** As mentioned above, the proposed text amendments will be implemented through the entirety of the SRTC zoning district and the proposed new term "Lodging Establishment" will apply citywide. Therefore, this application is a legislative amendment despite the relatively small area impacted by the change. Section 4.1.700 of the Sisters Development Code primarily details the required materials for submittal for such a proposal. The applicant has conferred with staff and has submitted the required materials. Per section 4.1.700(D), the applicant's consultants met with City staff for pre-application meeting on November 14, 2023.

Sections  $4.1.600 \, B - D$  provide the detail for required hearings for the Legislative procedure, notice requirements for hearings, and other related items. Sections  $4.1.600 \, F - J$  provide detail on the required process and decision-making actions of the Planning Commission and the City Council. These sections do not contain approval criteria. The approval criteria to address for the proposed text amendment application are found in section 4.1.600E and these are addressed below.

- E. <u>Decision-Making Considerations</u>. The recommendation by the Planning Commission and the decision by the City Council shall be based on consideration of the following factors:
  - 1. Approval of the request is consistent with the Statewide Planning Goals;

**FINDING:** The proposed text amendments to the SDC, primarily concern the types of uses permissible within the SRTC zone and more specifically, on the subject property so that the property is positioned to develop the types of uses in demand by the traveling public and locals in Sisters. The amendment also proposes a new definition for "Lodging establishment."

These changes primarily concern the following Statewide Planning Goals:

Goal 1 - Citizen Involvement

Goal 2 – Land Use Planning

Goal 8 – Recreational Needs

Goal 9 - Economic Development

Goal 12 - Transportation

A brief discussion about how the proposal is consistent with those goals follows below. The following Goals are not applicable to the proposed Text Amendment:

**Goal 3** – Agricultural Lands. The property contains no property planned or zoned for agricultural uses.

Goal 4 – Forest Lands. The property contains no property planned or zoned for forest uses.

**Goal 5** — Natural Areas, Scenic and Historic Areas, and Open Spaces. There are no Goal 5 inventoried natural areas, scenic area, historic areas, or open spaces.

**Goal 6** – Air, Water and Land Resources. None of the uses proposed for the site generate the types of pollution, contaminants or industrial byproducts that Goal 6 seeks to regulate.

**Goal 7** – Areas Subject to Natural Hazards. The subject property does not contain areas subject to Natural Hazards such as a flood plain or other.

**Goal 10** – Housing. The subject property is planned and zoned for commercial uses. It is not property that is planned to address the city of Sisters' housing needs.

Goal 11 – Public Facilities. The property is located within the City's Urban Growth Boundary (UGB) and will be served by city services such as sewer, water, and transportation. The Goal 11 rules focus on the need for cities of over 2500 in population to plan for needed urban services. The City of Sisters has adopted sewer, water and transportation plans that demonstrate that the city has the ability to serve lands within the city's UGB with those essential urban services, including the subject property.

**Goal 13** – Energy Conservation. The City of Sisters was required to "consider the effects of its comprehensive planning decision on energy consumption.<sup>1</sup>" This proposal does not affect the City's energy conservation efforts.

**Goal 14** – Urbanization. Goal 14 focuses on planning for orderly growth within UGBs and for areas added to UGBs. The subject property is already within the City's UGB and is adequately planned for needed infrastructure to allow orderly growth. This proposal does not impact the Goal 14 planning conducted by the City of Sisters.

Goals 15 - 19 do not apply in Central Oregon.

The following Statewide Planning Goals and Guidelines <u>are applicable</u> to this proposed text amendment.

**Goal 1** – Citizen Involvement. Oregon's land use planning system, as implemented by the City of Sisters provides opportunities for public involvement throughout the land use decision making process. As the City's Comprehensive Plan explains, "Sisters is home to an active and

Oregon Statewide Planning Goal 13, https://www.oregon.gov/lcd/OP/Pages/Goal-13.aspx

engaged community, with residents who care deeply about the future of their city.<sup>2</sup>" This proceeding has had and will have opportunities for interested community members to engage.

The Sisters Development Code does not have a prescribed neighborhood meeting requirement rather, "Applicants are encouraged to meet with adjacent property owners and neighborhood representatives in order to solicit input and exchange information about the proposed development. In some cases, the Community Development Director or designee may require the applicant to meet with adjacent property owners or neighborhood representatives prior to accepting an application as complete.<sup>3"</sup>

The applicant held a neighborhood meeting in advance of submitting the Text Amendment application. The applicant held a neighborhood meeting on Wednesday, January 10 at 5:00 pm which was held at the Sisters Coffee Company at 273 W Hood Street in Sisters. The applicant sent notice of the neighborhood meeting to property owners within 500-feet of the Tourist Commercial zoning district boundaries and invited other community stakeholders.

Approximately 15 people attended the meeting. Eight of the attendees provided information on the sign-in sheet. The applicant provided a brief presentation on the history of the existing Tourist Commercial zoning, tourist market data relating to Sisters, and why the applicant is proposing the changes to the zoning text. The applicant's landscape architect provided and described illustrative plans for potential development concepts for the property in addition to "idea boards" showing examples of developments that may be considered on site.

There was one question asked. A neighbor asked about the development timeline for the property.

The notice for the meeting and the sign-in sheet are attached as Exhibit C.

This application will require public hearings in front of the City's Planning Commission and City Council providing the public with additional opportunities to provide comment on the record for the proposed text amendments (both written and in-person comments). The proposal is consistent with Goal 1.

Goal 2 – Land Use Planning. Goal 2 requires counties and cities to develop and adopt Comprehensive Plans and implementing regulations (such as the Sisters Development Code) based on a factual base. Policy 2.1.2 of the City's Comprehensive Plan requires that City "maintain, enhance, and administer land use codes and ordinances that are based on an adequate factual basis." The applicant provides evidence of various changes and market realities that provide the factual basis to support the proposed amendments. This is detailed below in 4.1.600(E)(2) relating to consistency with the Comprehensive Plan. Goal 2 also requires consistency between the Comprehensive Plan and implementing regulation. This is

<sup>&</sup>lt;sup>2</sup> Sisters 2040 Comprehensive Plan, page 19.

<sup>&</sup>lt;sup>3</sup> Sisters Development Code, Section 4.1.100(A)

also detailed in 4.1.600(E)(2). The proposed text amendments and suggested findings are consistent with Goal 2.

**Goal 8** – Recreation Needs. This goal states "Local, state, and federal agencies and the private sector must co-ordinate their plans for recreation facilities and activities to protect our recreation resources and to help nearby communities prepare to meet the demand these recreation destinations place on public services and facilities such as roads. Goal 8 requires local governments to plan for the recreation needs of their residents and visitors." The City coordinates with the Sisters Park and Recreation District for recreational planning needs.

The proposed text amendments will allow a "Park" use that provides for limited recreational opportunities due to the size of the property and the mix of uses that could be developed onsite. The proposed "RV Park" use will attract visitors to the City in keeping with the economic development goals in the City's Comprehensive Plan and Economic Opportunities Analysis. The proposed text amendment based on the size of the subject property will not introduce facilities that will overburden recreational resources or the public facilities within the City of Sisters that serve the subject property. This is further explained in the response to criterion 4.1.600(E)(3). The proposed text amendments are consistent with Goal 8.

Goal 9 – Economic Development. "The purpose of Goal 9 planning is to make sure cities and counties have enough land available to realize economic growth and development opportunities." Per Goal 9, the City has adopted an Economic Opportunities Analysis that identifies economic land needs, target industries and other local policies aimed at assuring economic opportunities within Sisters. The City has identified a continued focus on tourism related industries (hospitality, overnight accommodations, food and beverage services, etc.) and expansion of those types of uses to attract tourism activity in the shoulder season. The proposed text amendment does not remove property from the employment lands designation and aims to expand the types of uses permissible within the SRTC potentially attracting tourists in the slower seasons. This is further explained in the responses below related to the City's economic development policies contained in such documents. The proposed text amendments are consistent with Goal 9.

**Goal 12** – Transportation. "Goal 12 requires cities, counties and the state to create a transportation system plan that takes into account all relevant modes of transportation: mass transit, air, water, rail, highway, bicycle and pedestrian. The <u>Transportation Planning</u>
<u>Rules</u> (TPR) implements Goal 12."

The City adopted an updated Transportation System Plan in December 2021. The subject property is bound on two sides by Collector level streets (E. Barclay Avenue & Camp Polk Road). The City will be rebuilding E. Barclay Avenue and the applicant has begun discussions with City staff regarding a proposed bicycle/pedestrian connection to that road. The applicant has hired a transportation engineer to analyze the text amendments in light of the Transportation Planning Rule (TPR) and found that the amendments are consistent with TPR and as a result, Goal 12. This is further discussed in findings related to criteria in 4.7.600 and 4.1.600(3)&(4).

Exhibit F is the Trip Generation and Transportation Planning Rule Analysis memo from Melissa Webb, PE with Lancaster Mobley Engineers.

#### 2. Approval of the request is consistent with the Comprehensive Plan; and

**RESPONSE:** The proposed text amendments to the Tourist Commercial zone are consistent with the Sisters 2040 Comprehensive Plan and its supporting documents. The amendments will allow uses that will deliver on some of the tourism industry related economic development ambitions identified in the Plan, the City's adopted Economic Opportunities Analysis and the community created Sisters Country Vision. In consultation with City staff, the following citations and policies from the Plan are applicable to the proposal.

#### Section 1 - Public Involvement

#### **POLICY 1.2.4**

The City shall actively encourage community participation in planning processes and shall implement strategies to reach underrepresented or marginally-involved populations.

#### **POLICY 1.2.6**

The City shall provide options for community members to view and participate in all official City meetings in-person or remotely, consistent with State requirements, in order to reduce barriers to participation.

#### **POLICY 1.3.1**

The City shall provide information necessary to reach policy decisions at City Hall, on the City's website, and via other avenues as appropriate.

City staff suggested that the applicant hold a neighborhood meeting which was hosted by the applicant on January 10, 2024 at the Sisters Coffee House. Notice was mailed to property owners within 500 feet of the Tourist Commercial zoning district. Further, the applicant reached out to various stakeholders including the Nugget newspaper editor to inform the community about the proposal.

This proposal will require hearings in front of the Sisters Planning Commission and City Council providing additional opportunities for community input. The City has adopted a hybrid approach to public meetings allowing remote and in-person attendance. Further, the application file and contents of the record will be available at City Hall for review by interested parties.

Section 2- Land Use POLICY 2.1.2

The City of Sisters shall continue to maintain, enhance, and administer land use codes and ordinances that are based on an adequate factual basis, the goals and policies of this Comprehensive Plan, and applicable local, state, and federal regulations.

The proposed text amendments are geared towards updating and clarifying the permissible uses within the Tourist Commercial zone. Comprehensive Plans and Development Codes are living documents that require routine updates based on changes in federal and state law, local policy direction, and response to changing market conditions. In this instance, the applicant is proposing text amendments to the Tourist Commercial zone that will contribute to many of the goals and policies of the Comprehensive Plan and supporting documents as discussed below. Identifying the applicable Comprehensive Plan policies and explaining how the amendments are consistent with and will contribute to various policy ambitions provides the factual basis needed to support the changes. Changes that have occurred since the SRTC zone was adopted on the subject property, within the Sisters community and amongst travel behavior of tourists that also support these proposed amendments.

As detailed in Section C, Background of this document, the Tourist Commercial Zone was crafted by the previous owner of the 69013 Camp Polk Road property to deliver on a vision for the property in 2005 or so. The Tourist Commercial zone was a unique zoning district that was tailored to provide a "boutique" commercial hub for the Sun Ranch Industrial Park, residential areas in proximity and the traveling public. One focus was going to be the establishment of a high-end restaurant within the old residential structure on site. Further, cabins were planned to be developed on site to provide overnight accommodations for business travelers and tourists. Other uses were permissible on site including a neighborhood market and others that would typically be considered "accessory" to hotel uses like fitness center or saunas. The zoning district contained "movie rentals" as one permissible use – evidence of the need to update. Further, the zoning district prohibited uses such as "Auto-oriented uses and drive-through uses."

A lot has changed in Sisters since the Tourist Commercial District was adopted to complement the boutique industrial and residential areas. Please note, the proposed text amendments would still provide complementary uses that can be enjoyed by users of the Sun Ranch Business Park and the surrounding residential areas, but the types of amenities proposed differ.

First, the residential structure that is on site that was constructed in 1947 and was used to house a bed and breakfast from the 1980s through the early 2000s, has sat in a state of disrepair for 15+ years. The structure was in the beginning phases of demolition/remodeling when the restaurateur abandoned the project. It is financially infeasible to repurpose the structure for commercial use at this point.

Second, the entirety of Sisters has grown substantially and on a micro-level the growth within the Sun Ranch Business Park and the adjacent residential areas has been equally robust. Sisters

has more than doubled in size from its 2007 population of 1700 to more than 3500 today. The SRTC property still has significant potential to attract workers and residents from those areas. However, the types of uses that generate such interest currently aren't contained in the current zoning district. By adding and clarifying uses permissible in the district, it provides better flexibility to develop the types of uses that will cater to locals and travelers. For instance, the "Park" use is proposed as a permissible use which allows the property owner to consider development of a dog park area or pickleball court both of which are popular activities.

The number of more traditional overnight accommodations such as hotel rooms, cabins and short-term rentals have increased substantially within the community. For instance, when the SRTC zone was created, many of the uses at Five Pine had not been developed. The GrandStay Hotel had not been developed. The vision for the SRTC focused on cabin-like structures to provide overnight accommodations.

Likely aided by the pandemic, travel behavior has changed. The increase in the number of people who travel by RV has increased substantially. RV ownership has increased 60% over the past 20 years with an increasing number of younger RV buyers<sup>4</sup>. Remote working abilities has also led to an increase in such travel as all that is needed to work remotely is an internet connection. An RV Park on the subject property would cater to that growing segment of the tourism market.

The proposed text amendments seek to provide consistency with other portions of the Sisters Development Code but also enjoy the flexibility such consistency provides. For instance, the proposed text amendments will add "Eating and Drinking Establishments" consistent with other districts in the SDC as opposed to the current zoning language that includes "Restaurant, bar and food services." This will allow the owners to propose various types of eating and drinking establishments from food carts to a tap house, to a more traditional restaurant or other similar use.

As documented in the City's Comprehensive Plan, the City's Economic Opportunities Analysis (EOA) and the Sisters Country Vision, tourism has been and will continue to be an economic driver for the community. The EOA explains that uses that attract tourists provide desirable amenities for locals as well.

The Sisters Country Vision states:

As to its future economy, Sisters Country recognizes that tourism and the arts and recreational economies will continue to be a major source of its future prosperity<sup>5</sup>.

The City's adopted EOA states the following:

<sup>&</sup>lt;sup>4</sup> https://www.rvia.org/go-rving-rv-owner-demographic-profile

<sup>&</sup>lt;sup>5</sup> Sisters Country Final Vision Action Plan, page 6.

The City of Sisters has developed a robust mix of lifestyle retail stores and restaurants, providing a strong base for ongoing development and a range of amenities that can support tourist activities. The amenities that tourism traffic supports are largely consistent with what is desirable to residents. Quality retail, restaurant, recreation, and hospitality tenants make a community an attractive place to live and work. Studies have shown that amenity-related supportive uses also benefit and attract residents and businesses.<sup>6</sup>

The proposed text amendments will allow establishment of food and beverage, recreation and hospitality uses that drive visitor interest and local interest. In addition, the EOA identifies four strategies to pursue a prosperous economy. The first strategy reads as such:

Strategy 1: Four-Season Tourism and Visitor Destination Encourage ongoing tourism and destination economy, with a focus on shoulder season and winter events. This supports the following target industries:

- Leisure and Hospitality
- Accommodation and Food Services
- Retail Trade

The proposed text amendments allow for various uses, such as a park or food services, that can be enjoyed year-round by residents and tourists. The uses proposed focus on leisure and hospitality, accommodation and food services. One use proposed, "RV Park" has the potential to be a year-round facility that will attract visitors to the city to enjoy the various amenities in the slower seasons as well. For instance, RVers could stay at the RV park on site while enjoying Nordic or alpine skiing in the vicinity during the day. This would allow such travelers to enjoy the outdoor recreation amenities outside of the city during the day while frequenting the city's various amenities in the evening.

Another fact that supports the proposed changes relates to the changing travel behaviors of tourists. Over the past decade, RV ownership has increased substantially and world events such as the COVID Pandemic have changed how people engage in tourism resulting in many new RVers. According to the Recreational Vehicle Industry Association (RVIA) RV ownership has increased 60% over the last 20 years with now more than 11 million families owning RVs<sup>7</sup>. Ownership amongst the younger generations (Millenials and Gen Z) represents a growing segment of the market. This is understandable based on changing perspectives on remote work and other advances that allow for flexibility in travel and work.

It is important to consider the economic impact of RVing. According to RVIA, RVing had a \$4 Billion annual impact on Oregon's economy including \$652 Million spent on RV campgrounds and travel (See Exhibit D). Further, the cost to travel via RV compared to traditional modes of travel (airline flights, rental cars, and hotel rooms) is much more affordable.

<sup>&</sup>lt;sup>6</sup> City of Sisters Economic Opportunities Analysis, Page 33.

<sup>&</sup>lt;sup>7</sup> https://www.rvia.org/go-rving-rv-owner-demographic-profile

Allowing a more affordable method of visiting Sisters is in keeping with feedback from the study the City commissioned by EcoNorthwest in 2021, the Sisters Visitors Opportunities Study (Exhibit E). Visitors were surveyed about their attitudes on visiting Sisters. Amongst many findings, there were two key complaints identified in that study that support changes to the Tourist Commercial zone including the ability to permit the RV Park use – lack of affordability in general and the lack of affordable accommodations. An RV Park in the City would offer a more affordable form of overnight accommodations.

As part of due diligence efforts, the applicant conducted a brief market study of Sisters this past summer. The study revealed that in July of 2023, the cheapest hotel room in Sisters was \$249/night. On the other end of the spectrum, a visitor to Sisters can easily spend more than \$600/night on the higher end accommodations in the city. The Creekside Campground offers a variety of RV spaces at more affordable rates (\$55/night for a full hookup 50 amp site). That facility is very popular with occupancy rates close to 70% (with a limited ability to track reservations made by the remote kiosk on site). The addition of a year-round RV park provides another option for travelers that can stay in Sisters, recreate, and spend money in local businesses without incurring the cost of staying in one of the City's hotels. This added overnight accommodation within the city diversifies the offerings to potential visitors to Sisters.

The proposed text amendments provide additional flexibility that will allow the property owner to respond to the changing tourism market and develop the property in a manner that will contribute to one of the City's main economic development platforms, tourism. The information provided in this response provides a sound factual base which supports the proposed changes.

#### **POLICY 2.1.4**

The City shall notify and engage partner organizations, residents, property owners, and businesses as part of processes to update and amend the City's Comprehensive Plan and Development Code.

#### **POLICY 2.1.7**

The City shall continue to explore opportunities to incorporate new regulatory approaches and other best practices to implement the Comprehensive Plan in a manner that can be administered effectively and efficiently.

The applicant appreciates this opportunity to propose updates to the development code in keeping with Policy 2.1.4. Text amendments that allow property owners to respond to changing market conditions and travel behavior is an effective way to adjust the city's development code to deliver on the tourism economic development policy ambitions in the City's Comprehensive Plan, EOA and the Sisters Country Vision. The City's Comprehensive Plan contains a policy that is geared towards amending the portions of the development code that regulate residential development to respond to changing housing market realities (Policy 5.1.4).

It may be worth considering a similar policy related to commercial and industrial development standards.

Chapter 8 of the City's Comprehensive Plan contains numerous policies that support the proposed text amendment and the types of development that could result due to the focus on attracting tourist activity and the economic benefits associated.

#### POLICY 8.1

The City shall maintain and enhance the appearance and function of the Commercial Districts by providing a safe and aesthetically pleasing pedestrian environment, encouraging mixed use development and unique design using the City's Western Frontier Architectural Design Theme.

#### POLICY 8.3

The City shall promote pedestrian scale developments in the commercial zones. Autooriented developments such as restaurants with drive-up windows will be discouraged, limited or prohibited in the Downtown area; in other areas, they shall be limited and managed to minimize their impacts.

#### **POLICY 8.5**

The City shall promote and incentivize mixed-use development within the Commercial Districts, and in transitional light- industrial areas such as the Sun Ranch and Three Sisters Business Parks (as previously noted in the findings), and small commercial uses and home occupation mixed with residential uses.

#### **POLICY 8.18**

The City shall strategically develop and continue to support the tourism and destination economy through strategies such as increasing the number of "shoulder season" (spring/fall) and winter events and attractions, including performances, festivals, retreats, educational speaker series, trainings, and outdoors sports tournaments.

The applicant has proposed the text amendments to allow development of a mix of uses on site. The applicant is seeking to remove the requirement to adhere to a 1900s Rural Farm/Ranch House and to instead implement the 1880s Western Design Theme for commercial structures on the property. Although RV Parks require the use of automobiles, it is not an auto-oriented use like a drive-through. Nor is it an "auto-dependent use" as defined in section 1.3 of the SDC.

The applicant has contacted the City's Public Works Director regarding a bicycle/pedestrian connection on the south end of the property to connect to the newly constructed bicycle/pedestrian facilities that will be constructed as part of the E. Barclay Avenue

reconstruction project this summer. This will provide bike and pedestrian access from the site and into the core of the city.

The applicant contemplates an RV Park that will be open year-round which will attract winter visitors who can engage in the various winter recreational activities surrounding the city and enjoy the amenities offered in the city. The mix of uses permissible will allow development that can attract shoulder season visitors.

The City's EOA supports the continued focus on tourism-related sectors as a Target Industry. The proposed text amendments are geared to unlock the potential that this property holds in terms of its ability to develop with a mix of commercial uses that will attract visitors to the property and to enjoy (and spend money at) the various restaurants, breweries, distilleries, retail stores and other businesses in Sisters. The update of the Tourist Commercial zone is consistent with the City's Comprehensive Plan and will modernize the zoning district in a manner that will allow the zone to better deliver on the tourism-related economic ambitions in the city's economic development planning documents.

3. The property and affected area is presently provided with adequate public facilities, services and transportation networks to support the use, or such facilities, services and transportation networks are planned to be provided concurrently with the development of the property. The applicant must demonstrate that the property and affected area shall be served with adequate public facilities, services and transportation networks to support maximum anticipated levels and densities of use allowed by the District without adversely impacting current levels of service provided to existing users; or applicant's proposal to provide concurrently with the development of the property such facilities, services and transportation networks needed to support maximum anticipated level and density of use allowed by the District without adversely impacting current levels of service provided to existing users.

**RESPONSE:** The Text Amendment application is not seeking approval for a specific development on the property at 69013 Camp Polk Road. However, the subject property is within the City's UGB and is provided with the necessary sewer, water, and transportation infrastructure to serve the proposed uses in the SRTC zone based on the city's adopted capital facilities plans.

#### SEWER:

The City's adopted Wastewater System Capital Facilities Update (2016) analyzed the city's ability to provide necessary sewer service based on development that could occur within the existing zoning districts and forecast population growth. There are four sewer laterals serving the property from the City's 12-inch gravity sewer line in Camp Polk Road.

The City's 2016 sewer facilities update found "Most gravity lines appear to be sufficiently sized for 2035 flows with existing zoning and provide capacity for growth with the exception of the

main 18" gravity main and the 10" main that serves the Industrial Park, which may reach their capacity with increasing density of development and property annexations. The property is not served by the 18" or 10" mains in the industrial park. The City's sewer system was sized appropriately to accommodate commercial level flows from the property. The proposed text amendments do not introduce new uses that exceed sewer needs of the uses permissible in the existing SRTC zoning district.

#### WATER:

There is an existing 1" water service connection to the subject property from a 12-inch water line in E. Barclay Avenue. The City's 2017 Water Capital Facilities Plan Update analyzed the city's ability to serve the community with water based on the existing zoning districts and forecast population through 2037. This analysis included the SRTC zoning for the property. Although the City has identified maintenance and capital projects to meet the needs of the growing community, the impacts from the commercial development of this site were factored into the system analysis. The City's water system has the capacity to serve this property. The exact size of the needed water service line and meter for future development of the subject property will need to be evaluated when such plans are developed.

#### TRANSPORTATION:

The City adopted a Transportation System Plan (TSP) update in 2021. Figure 4-3 from the TSP shows that the subject property has frontage on two collector roads, E. Barclay Drive on the south frontage and Camp Polk Road on the east property line. Per figure 3-3 from the TSP, Camp Polk Road contains a bicycle lane.

In discussions with City staff, the applicant is aware of the City's planned reconstruction of E. Barclay Drive as part of developing an Alternate Route to address Highway 20 congestion. That project will provide bicycle and pedestrian facilities along E. Barclay Drive. The City has indicated that vehicular access onto E. Barclay Drive will not be permitted, however, bicycle and pedestrian accesses from the subject property onto E. Barclay Drive are permissible.

The property contains enough linear frontage along Camp Polk Road to provide multiple access points in compliance with the city's access separation standards. The planned bicycle/pedestrian connection to E. Barclay and various opportunities for connections to Camp Polk Road will disperse trips in multiple modes and locations from the site.

The transportation impacts resulting from the proposed text amendments are analyzed in the attached Trip Generation & Transportation Planning Rule Analysis by Melissa Webb, PE with Lancaster Mobley transportation engineers (Exhibit F). Based on the trip generation analysis, the proposed new and clarified uses will not generate more trips than what can be developed under the current zoning (6000 square foot restaurant). As a result, the proposed text amendments do not introduce uses that will "adversely impact current levels of service provided to existing users."

<sup>8</sup> Wastewater System Capital Facilities Update (2016), at 6-6

4. Compliance with 4.7.600, Transportation Planning Rule (TPR) Compliance

**RESPONSE:** The Trip Generation and Transportation Planning Rule Analysis provided by Melissa Webb, PE with Lancaster Mobley Engineers is attached as Exhibit F. The analysis compares the reasonable worse case scenarios from a trip generation standpoint comparing the trips that result from developing the property relying on the existing zoning allowances to trips resulting from the proposed new uses for the site (RV Park and Park). The analysis found that the trip generation potential from the existing zoning district language would produce a much higher volume of trips than the trips produced if the site were developed exclusively with the proposed new uses. Therefore, the proposal will not "degrade the performance of any planned or existing transportation facility. Accordingly, the TPR is satisfied, and no mitigation is necessary or recommended in conjunction with the proposed text amendment.<sup>9"</sup>

#### **4.1.1000 Neighborhood Meetings**

A. <u>Neighborhood Meeting Requirement</u>. Applicants are encouraged to meet with adjacent property owners and neighborhood representatives prior to submitting their application in order to solicit input and exchange information about the proposed development. In some cases, the Community Development Director or designee may require the applicant to meet with adjacent property owners or neighborhood representatives prior to accepting an application as complete.

**RESPONSE:** As detailed above, the applicant held a neighborhood meeting on Wednesday, January 10 at 5:00pm at the Sisters Coffee Company in Sisters. The applicant's team presented a summary of the proposed text amendments, a brief history of the SRTC zone, and reasons behind the proposed amendments. Approximately 15 people attended the meeting. One question was asked relating to development timelines for the property.

#### IV. CONCLUSION:

The applicant has demonstrated consistency with state law, the applicable City Comprehensive Plan policies, and supporting documents. Further, the applicant's proposed text amendments allow the property to better meet select economic development policies and ambitions identified in adopted City documents. For the reasons set forth herein, the proposed Text Amendments to the Sun Ranch Tourist Commercial zone and Chapter 1.3 of the Sisters Development Code warrant approval.

<sup>&</sup>lt;sup>9</sup> Webb, Melissa, Trip Generation & TPR Analyis Memo, page 7.

#### **Exhibit List**

Exhibit A – Proposed Text Amendments (Track Changes)

Exhibit B – Proposed Text Amendments (Clean Version)

Exhibit C – Neighborhood Meeting Notice and Meeting Sign-In Sheet

Exhibit D - RVIA Oregon's Annual Impact

Exhibit E - Sisters Visitors Opportunities Study

Exhibit F - Lancaster Mobley Trip Generation and Transportation Planning Rule Analysis

### Chapter 2.12 – Sun Ranch Tourist Commercial (TC)

#### Sections:

2.12.100	Purpose
2.12.200	<b>Applicability</b> <u>Uses</u>
2.12.300	Permitted Uses Development Standards
2.12.400	Lot-Requirements Off-Street Parking
2.12.500	Height Regulations
2,12,600	Setbacks and Buffering
2.12.700	Lot Coverage
2.12.800	Off-Street Parking
2.12.900	Landscape Area Standards
2.12.1000	Special Standards for Certain Uses
2.12.1100	Dosign Thoma

#### 2.12.100 Purpose

The purpose of the Sun Ranch Tourist Commercial district is to establish landmark-lodging a variety of uses associated with tourism such as options for overnight accommodations, dining, entertainment, and recreation destinations and and to provide gathering places space and uses that attract for business travelers, tourists and the residents of the area members of the Sisters community alike. The district is for commercial properties in transition areas between residential, light industrial and commercial areas. This district establishes commercial uses to complement adjacent mixed use light industrial and residential districts. Special design standards apply to create a rural ranch setting separate from, but compatible with, the 1880s Western Frontier Architectural Design Thome. Another purpose of this district is to provide flexibility for expansion of lodging facilities, and improve accessory components of the commercial lodging establishment such as meeting facilities, restaurant, bar, neighborhood market, etc.

#### 2.12.200 Applicability

The standards of the Sun Ranch Tourist Commercial district, as provided for in this section, shall apply to those areas designated Sun Ranch Tourist Commercial district on the City's Zoning Map. All structures within the Sun Ranch Tourist Commercial district shall meet the design requirements contained in the Special/Limited Use Standards in this chapter.

#### 2.12.300-200 Permitted Uses

A. <u>Permitted uses</u>. Uses permitted in the TC District are listed in Table 2.12.300-1 with a "P." These uses are allowed if they comply with the development standards and other regulations of this Code. Being

listed as a permitted use does not mean that the proposed use will be granted an exception or variance to other regulations of this Code.

- B. <u>Special Provisions</u>. Uses that are allowed in the TC District subject to special provisions are listed in Table 2.12.300 with an "SP." These uses are allowed if they comply with the special provisions in Chapter <u>2.15</u>.
- C. <u>Conditional uses</u>. Uses that are allowed in the TC District with approval of a conditional use permit are listed in Table 2.12.300 with either a Minor Conditional Use "MCU" or a Conditional Use "CU." These uses must comply with the criteria and procedures for approval of a conditional use set forth in Chapter <u>4.4</u> of this Code.
- D. <u>Similar uses</u>. Similar use determinations shall be made in conformance with the procedures in Chapter <u>4.8</u> Code Interpretations.

Table 2.12.300.1	Use Table for the Sun	Ranch Tourist	Commercial District

Land Use Category	Permitted/Special Provisions/Conditional Uses	Special Use 4 References
Commercial		
Cottages. The types of cottages are:	Р	See
1. Studio, one, and two bedroom detached cottage	Maximum of 30 cottage	Section 2.12.1000
units.	<u>units</u>	
2. Studio, one, and two bedroom attached cottage		
units (max. 3 units per building).		
Lodging facilities Hotel & Lodging Establishments.	Р	-
Bed and Breakfast Inn	<u>P</u>	
Office Hostel	Р	- •
Restaurant, bar and food services. Eating and	Р	-
<u>Drinking Establishments</u>	See section 2.5.300L	
Short-term rentals		

Formatted Table

**Commented [JS1]:** Do we just cover this with Hotel or lodging facilities?

Commented [JS2]: Not sure if I follow the use table for Hostel in the Highway Commercial district

Formatted Table

Land Use Category	Permitted/Special Provisions/Conditional Uses	Special Use + References	Formatted Table
Saunas, steam rooms, hot tubs, exercise equipment facilities and other spa related uses.	P	- +	Formatted Table  Commented [JS3]: Accessory Uses? Using the Webster's
Amusement Uses (e.g. game rooms and other entertainment) criented uses primarily for enjoyment by guests staying in the cottages or lodging facilities within the Sun Ranch Tourist Commercial district including, but not limited to, bicycle rentals, cance rentals and movie rentals, etc. Accessory retail uses	Р		Definition for hotel, these would be considered "various personal services for the public."
limited to 800 square feet.			Commented [JS4]: Meant to capture ability for bike ren or similar on site.
Neighborhood Market	P See section 2.12.1000	Section <u>2.12.1000</u>	
Laundry Establishment focusing on providing for needs of guests staying in the cottages or lodging facilities within the Sun Ranch Tourist Commercial district	P	See Section <u>2.12.1000</u>	
Multi-use trails and paths.	Р		Commented [JS5]: Accessory Use
Small chapels, ceremonial pavilions and outdoor seating areas. Such uses designed to accommodate occupancies of 300 persons or more shall require a	P/CU	-	Commented [JS6]: Do we need this as a permitted use of is more of a site development item? Isn't this an accessor use?
Conditional Use Review.			Commented [JS7]: This is a bit dated - and a pavilion could be an accessory use.
Dacks, docks and other areas to provide enjoyment of the pends.	P	-	Commented [JS8]: Accessory use.
Special events/meeting facility, reception hall or community center. Such uses designed to accommodate occupancies of 300 persons or more	P/CU		Commented [JS9]: How is this dealt with in other
shall require a Conditional Use Review.			districts?  Commented [JS10R9]: Community Centers and similar
Cideries, Distilleries, Wineries and Breweries	P	-	uses - might want to make consistent

Land Use Category	Permitted/Special Provisions/Conditional Uses	Special Use References	•	Formatted Tabl
	See section 2.5.300L			
RV Parks with TBD or less spaces, including caretaker's residence.				
Recreation Facility, Private	<u>P</u>			
Similar uses.	P See section 4.8 Code Interpretations.	+	•	Formatted Table
Accessory uses.	Р	_		
Utility service lines.	₽	-		
Prohibited Uses		ar a second	- 1	
Auto- <del>oriented</del> -dependent uses and drive-through uses.	Р			
Telecommunications equipment, other than telecommunication service lines and cell towers.	P		•	Formatted Table
Industrial, residential, and public and institutional uses except as allowed in Table 2.12.300	P			

Key: P = Permitted SP = Special Provisions

MCU = Minor Conditional Use Permit CU = Conditional Use Permit

E. <u>Formula Food Establishments</u>. The City of Sisters has developed a unique community character in its commercial districts. The City desires to maintain this unique character and protect the community's economic vitality by ensuring a diversity of businesses with sufficient opportunities for independent entrepreneurs. To meet these objectives, the City does not permit Formula Food Establishments within this zone.

2.12.400 300 Lot Requirements Development Standards

Lot requirements for the Sun Ranch Tourist Commercial district will be determined by the spatial requirements for that use, associated landscape areas, and off-street parking requirements. The following property development standards shall apply to all land, buildings, and uses in the Sun Ranch Tourist Commercial District.

#### Table 2.12.2

Development Standard	Tourist Commercial District	Comments/Other Requirements	Formatted: Font: Bold
Minimum Lot Area	Lot size determined by spatial requirements for proposed use and associated landscaping and parking.		Formatted Table
Height Regulations	40 feet	Compliance with the requirements of the Runway Protection Zone is required.	
Front Yard Setbacks	New buildings shall be at least 10 feet from property line.		
Side Yard Setbacks	No minimum side yard setback.		
Rear Yard Setbacks	No minimum side yard setback.		
<u>Lot Coverage</u>	No maximum lot coverage standard but must comply with landscape, parking and circulation standards.		
Buffering	Any outside storage area including trash/recycling receptables shall be buffered by masonry wall, site obscuring fence or other materials compatible with color of primary structures on site.		

Landscaping	A minimum of 10 percent of the	
<u>Landoodping</u>		
	gross site area shall be	
	landscaped according to section	
	3.2 Landscaping and Screening.	

#### 2.12.500 Height Regulations

No building or structure shall be hereafter erected, enlarged or structurally altered to exceed a height of 30 feet.

#### 2,12,600 Setbacks and Buffering

All building setbacks within the Sun Ranch Tourist Commercial district shall be measured from the property line to the building wall or foundation, whichever is less.

Decks and/or porches greater than 30" in height that require a building permit are not exempt from setback standards. Setbacks for decks and porches are measured from the edge of the deck or porch to the property line. The setback standards listed below apply to primary structures as well as accessory structures. A Variance is required in accordance with Chapter 5.1 to modify any setback standard.

#### A. Front Yard Setback

New buildings shall be at least ten feet from the front property line except buildings and structures adjacent to Camp Polk Road or Barclay Drive shall have a minimum of a 20 foot selback from the edge of the right of way.

#### B. Side Yard Setback

There is no minimum side yard setback required except where clear vision standards apply. However, structures adjacent to Camp Polk Road or Barclay Drive shall have a minimum of a 20 foot setback from the edge of the right of way. Buildings shall conform to applicable fire and building codes.

#### C. Rear Yard Setback

There is no minimum rear yard setback required except where clear vision standards apply. However, structures adjacent to Camp Polk-Read or Barclay Drive shall have a minimum of a 20 feet setback from the edge of the right of way. Buildings shall conform to applicable fire and building codes.

#### D. Buffering

Commented [JS11]: Allows for three stories - or tall ceiling on first floor and a floor above (apartment or similar).

Any outside storage area (including trash/recycling receptacles) associated with a use on any site shall be buffered by masonry wall, site obscuring fencing or other measures using materials that are compatible with the color and materials of the primary buildings on site.

#### 2.12.700 Lot Coverage

There is no maximum let coverage requirement, except that complying with other sections of this code (landscape and pedestrian circulation, parking, etc.) may preclude full let coverage for some land uses.

#### 2.12.800-400 Off-Street Parking

The off-street parking requirements for uses in the Sun Ranch Tourist Commercial district may be satisfied by off-site parking lots or garagesshall meet the standards in -per Chapter 3.3 – Vehicle and Bicycle Parking. Parking Location and Shared Parking. Parking requirements for uses are established by Chapter 3.3 – Vehicle and Bicycle Parking, of the Sisters Development Code.

#### 2.12.900 Landscape Area Standards

A minimum of 10 percent of the gross site area of proposed developments shall be landscaped according to Chapter 3.2 of the Sisters Development Code.

#### 2.12.1000 Special Standards for Cortain Uses

A. Neighborhood Market and Laundry-Establishment

A neighborhood market and self-serve laundry establishment shall:

- Be focused on meeting the needs of the Sun Ranch Mixed Use Community residents, workers and guests.
- 2. Such uses shall not operate past 10:00 p.m.
- Structures housing such uses shall be setback from Camp Polk Road and Barclay Drive by at least 50 feet.
- 4. Structures housing such uses shall not exceed 1000 square feet, excluding storerooms.

#### B. Cottages

1. A maximum of 30 cottage units are permitted in the Sun Ranch Tourist Commercial Zone.

#### 2,12,1100 Design Theme

Formatted: Indent: Left: 0"

A.—All structures proposed within the Sun Ranch Tourist Commercial district shall be consistent with the + early 1900's Rural Farm/Ranch House design standards outlined below. Figures 2.12.1100 A and B provide illustrations of examples of architectural styles that are consistent with the theme.

Formatted: Level 3, Space Before: 12 pt, After: 0 pt

1. Era. Rural farm and ranches of the early 1900s.

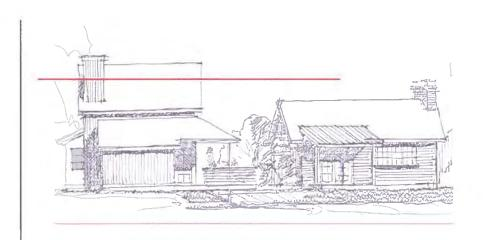
Formatted: Level 3, Indent: Left: 0", Space Before: 12 pt, After: 0 pt

- Architecture. Buildings shall be designed to emulate rural farm and ranch outbuildings of the era.
   Such buildings typically have simple gable and shed reef forms, small pane wood windows and weeden doors.
- 3. <u>Exterior Materials</u>. Rough sawn boards and/or board and batten walls, rough stone and brick. Dimensional composition shingle roofs.
- 4. Roof Pitches. A majority of 8:12 pitched main roof forms, with 6:12 and 4:12 sheds.

Figure 2,12,1100 A



Formatted: Left, Level 3, Space After: 0 pt



Formatted: Font: (Default) Arial, 10 pt

Addition to Chapter 1.3,300 Meaning of Specific Words and Terms

<u>Lodging establishment</u> - any hotel, motel, resort, building, or structure that is used to provide sleeping accommodations to the public for charge.

Formatted: Font: (Default) Arial, 10 pt

Formatted: Font: (Default) Arial, 10 pt

Formatted: Font: (Default) Arial, 10 pt

Formatted: Font (Default) Arial, 10 pt

Formatted: Font: (Default) Arial, 10 pt

Exhibit B

#### DRAFT

## Chapter 2.12 – Sun Ranch Tourist Commercial (TC)

#### Sections:

2.12.100 Purpose2.12.200 Uses2.12.300 Development Standards

2.12.400 Off-Street Parking

#### 2.12.100 Purpose

The purpose of the Sun Ranch Tourist Commercial district is to establish a variety of uses associated with tourism such as options for overnight accommodations, dining, entertainment, and recreation and to provide gathering space and uses that attract business travelers, tourists and members of the Sisters community alike.

#### 2.12.200 Uses

- A. <u>Permitted uses</u>. Uses permitted in the TC District are listed in Table 2.12.1 with a "P." These uses are allowed if they comply with the development standards and other regulations of this Code.
- B. <u>Special Provisions</u>. Uses that are allowed in the TC District subject to special provisions are listed in Table 2.12.1 with a reference to the applicable Sisters Zoning Code standard.
- C. <u>Conditional uses</u>. Uses that are allowed in the TC District with approval of a conditional use permit are listed in Table 2.12.1 with a Conditional Use "CU." These uses must comply with the criteria and procedures for approval of a conditional use set forth in Chapter <u>4.4</u> of this Code.
- D. <u>Similar uses</u>. Similar use determinations shall be made in conformance with the procedures in Chapter <u>4.8</u> Code Interpretations.

Land Use Category	Permitted/Special Provisions/Conditional Uses
Commercial Uses	Bellins Co.
Hotel & Lodging Establishments.	Р
Hostel	Р
Eating and Drinking Establishments	P See section 2.5.300L

#### **DRAFT**

Land Use Category	Permitted/Special Provisions/Conditional Uses
Neighborhood Market	P
	See section 1.3
Community Centers and similar uses	Р
Cideries, Distilleries, Wineries and Breweries	P
	See section 2.5.300L
RV Park, including caretaker's residence.	Р
Park	Р
Similar uses.	P
	See section 4.8 Code Interpretations.
Accessory uses.	Р
Prohibited Uses	
Auto-dependent uses and drive-through uses.	

#### 2.12.300 Development Standards

The following property development standards shall apply to all land, buildings, and uses in the Sun Ranch Tourist Commercial District.

**Table 2.12.2** 

Development Standard	Tourist Commercial District	Comments/Other Requirements
Minimum Lot Area	Lot size determined by spatial requirements for proposed use and associated landscaping and parking.	
Height Regulations	30 feet	Compliance with the requirements of the Runway Protection Zone is required.

#### **DRAFT**

	T	r
Front Yard Setbacks	New buildings shall be at least 10 feet from property line.	
Side Yard Setbacks	No minimum side yard setback.	
Rear Yard Setbacks	No minimum side yard setback.	
Lot Coverage	No maximum lot coverage standard but must comply with landscape, parking, and circulation standards.	
Buffering	Any outside storage area including trash/recycling receptables shall be buffered by masonry wall, site obscuring fence or other materials compatible with color of primary structures on site. See Section 3.2, Landscaping and Screening.	

#### 2.12.400 Off-Street Parking

The off-street parking requirements for uses in the Sun Ranch Tourist Commercial district shall meet the standards in Chapter 3.3 – Vehicle and Bicycle Parking.

Exhibit B

#### **DRAFT**

#### **Chapter 1.3 – Definitions**

The following definition is proposed for section 1.3 of the Sisters Development Code as part of the text amendment for the Sun Ranch Tourist Commercial District. It is proposed to provide clarity on what types of development or structures qualify as lodging establishments to remove uncertainty.

Addition to Chapter 1.3.300 Meaning of Specific Words and Terms

<u>Lodging establishment - any hotel, motel, resort, building, structure, or other habitable space</u> that is used to provide sleeping accommodations to the public for charge.



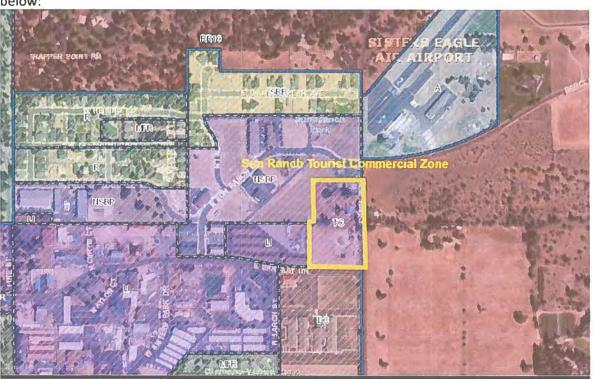
#### **Neighborhood Meeting Notice**

A neighborhood meeting will be held to discuss proposed text amendments to section 2.12 of the Sisters Development Code, the Sun Ranch Tourist Commercial Zone and section 1.3, Definitions.

**WHEN/WHERE:** The meeting will be held at Sisters Coffee Company at 273 W Hood Avenue, Sisters, 97759 on Wednesday, January 10, 2024, at 5:00pm.

**PROPOSAL**: Text Amendments to Chapters 1.3 (Definitions) and 2.12 of the Sisters Development Code (Sun Ranch Tourist Commercial Zone). The amendments clarify what types of uses are permitted within the Sun Ranch Tourist Commercial Zone and to permit additional uses within the Sun Ranch Tourist Commercial Zone.

**PROPERTY LOCATION:** The Sun Ranch Tourist Commercial zone is located at the northwest corner of Camp Polk Road and E. Barclay Avenue and is shown outlined in yellow on the map below:



The Sun Ranch Tourist Commercial Zone applies to roughly 6.20 acres of property described as:

- 15-10-04, Tax lot 1101 (69013 Camp Polk Road)
- The southern 100+/- feet of tax lot 1900 on Map 15-10-04BD (575 E Sun Ranch Drive)
- The southern 100+/- feet of tax lot 1901 on Map 15-10-04BD (No address)

OWNER: Lake House Inn, LLC, 160 S. Oak Street, #147, Sisters, OR 97759

The Text Amendment application is proposed to clarify what types of uses are permitted within the Sun Ranch Tourist Commercial Zone, add specific uses that will be permissible in the zone, remove specific uses permissible in the zone, and edit for consistency with other sections of the Sisters Development Code. The proposed amendments are aimed at modernizing the zoning district language while staying consistent with the purpose of the zone (including uses that cater to tourists and local community members).

Please note, this Text Amendment application seeks only to approve the proposed text changes to the Sisters Development Code. The application does not seek approval of any specific development proposal for the zone or the applicant's property. A future site design review application and associated building permits will need to be approved by the city of Sisters prior to any specific development on site.

Attached is a draft copy of the proposed amended version of the Sun Ranch Tourist Commercial Zone, and a draft copy of the proposed amendment to section 1.3, Definitions within the Sisters Development Code. To view the current Sun Ranch Tourist Commercial Zoning district please visit the following URL:

https://www.codepublishing.com/OR/Sisters/#!/SistersDevCode02/SistersDevCode0212.html# 2.12

The neighborhood meeting will allow the property owners and their consultant team to present the proposed text amendments. There will be an opportunity for community members to ask questions about the proposed text amendments and associated items. The owner will submit an application for the text amendments to the city of Sisters for review following the neighborhood meeting.

# Sun Ranch Tourist Commercial Text Amendment Neighborhood Meeting Wednesday, January 10, 2024 Sisters Coffee Company Sign-in Sheet

NAME	ADDRESS	EMAIL
Rod Cooper	69274 Stetson	rod coopers 5 erreagon co
Kristy Cooper	/(	Kristyc53@reagun.com
ERIK FITCH ETT	575 SUN RANCH	BRIK. FITCHETTE CASCADESPIETISCO.CO:
Erc Strokel	6.9991 Neadow VIEW Road	erice edco. A for com
Matil Beasley	575 SUN PANCH	ratic Beaslay & cascado spintsca com
Modilyn larrabee	3/0-733-8360	madialarrabaery has
Brille Toraley	541-654-6414	Brieful rabula 1 . 2 M
BEAFF SKIDM	ONE 903 ERANG	GEOFF SKIDM NETTERGO





#### A \$140 BILLION AMERICAN INDUSTRY

**OREGON'S ANNUAL ECONOMIC IMPACT** 

\$4 Billion



\$3 Billion

RV Manufacturers & Suppliers



\$866 Million



\$652 Million

#### **SUPPORTS**



Businesses



**20,529**Jobs



\$1 Billion
Wages



\$482 Million

Taxes Paid



18,628 RVs Produced



\$559 Million

In Retail Value



#### A \$140 BILLION AMERICAN INDUSTRY

#### ANNUAL ECONOMIC IMPACT



\$74 Billion



\$31 Billion



\$36 Billion
RV Campgrounds & Trave





31,540 Businesses



678,114



\$48 Billion



\$14 Billion



600,000 RVs Produced



#### 65 MILLION AMERICANS PLAN ON GOING RVING IN THE NEXT YEAR



TOWABLE





10%

MOTORIZED










# Sisters Visitor Opportunities

Study

Survey Results

**ECONorthwest** 

ECONOMICS · FINANCE · PLANNING



Survey Opened

August 12, 2021

Survey Closed
September 8, 2021

Survey Intercepts Conducted

Fri, August 13 - Mon, August 16, 2021

- Intercept sites included:
- Local restaurants and shops (Three Creeks Brewery, Sisters Coffee, Sisters Bakery)
- Trails, trailheads and rec sites (Peterson Ridge, Wychus Creek, Three Creek Lake, Suttle Lake
- Black Butte Ranch and Camp Sherman
- Online distribution via email lists and social media:
- Creekside Campground, Sisters Folk, Quilt Festival, others

## This survey is being conducted by ECONorthwest on behalf of Crosscurrent Collective and the Sisters Destination Management project team that includes:

Survey Card

City of Sisters

Sisters Chamber of Commerce

Sisters Country Economic Development

Central Oregon Visitors Association


U.S. Forest Service



Please take this survey by September 6, 2021

https://www.surveymonkey.com/r/YXGQQY

1

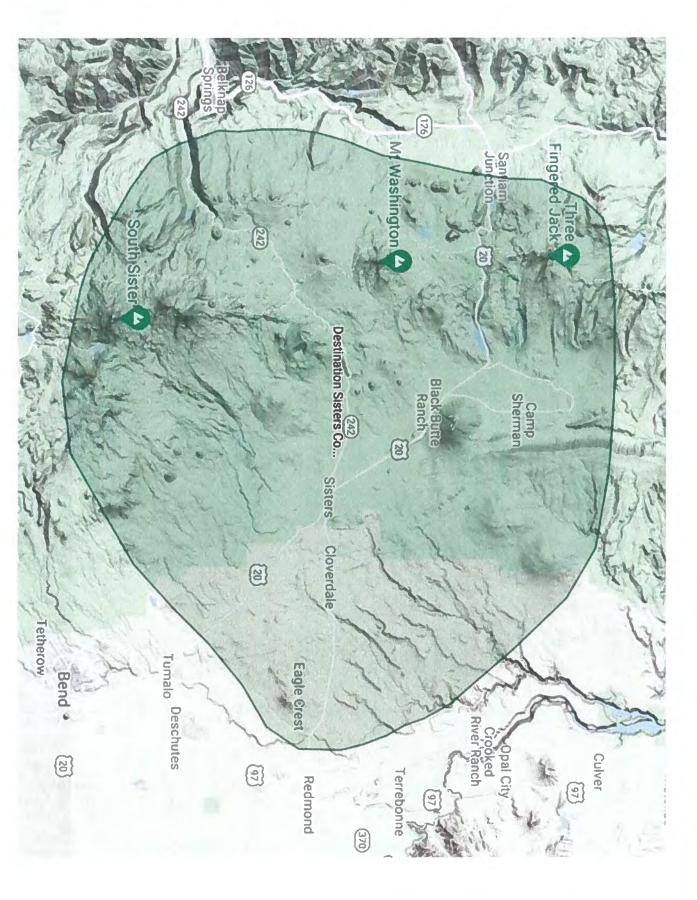


### **Sisters Visitor Opportunities Study**

Trip Overview

1. Are you:

- A permanent resident of the Sisters area (Sisters, Black Butte, Camp Sherman)
- A temporary or seasonal resident of the Sisters area
- A visitor to the Sisters area



# Survey Response Rates

## Total respondents:

Total collected on-site:

259

1,470

Total collected online:

1,211

Incomplete surveys:

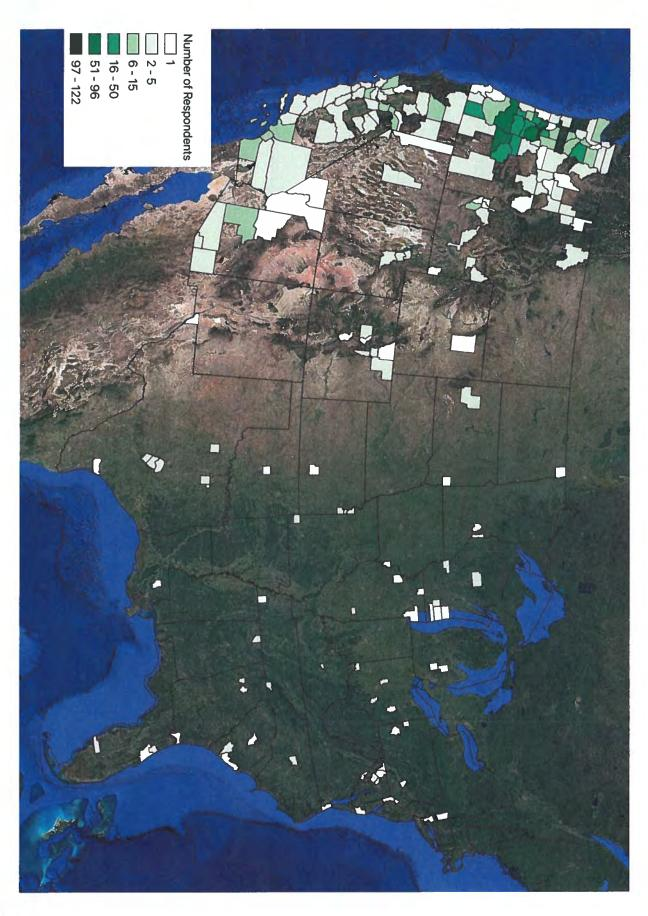
Total completed surveys:

(207)

1,263

#### Notes and Caveats:

- and Creekside CG Majority of respondents were from events (folk festival, quilt show)
- Survey includes visitors to Sisters within previous 3 years.
- only and full surveys are presented here. campground visitors are different. Results from both the on-site Visitor characteristics and motivations for festival, event, and



# Survey Respondents by State/County

# Total Responses by State/Region

East:	South:	Midwest:	Other western states:	California:	Washington:	Oregon:
24	26	34	90	140	171	721

STAFF REPORT - ATTACHMENT B

#### Top 5 counties:


			-
		7	18
	C	٧	
		+	
	-	₹	
	_	,	
	0	1	
	-		
		3	
		5	
	7		
	u	ונ	
	-	)	
	-		4
	-		A
	-	-	
	C	d	
		4	
	100	2	
		4	
	جرا	,	
	~	-	
		J.	•
		7	
	ואוטונווסווומוו ליסטוונץ (דבב)		ø
	V	b	
	H	4	
	V	b	
1	W	Ď	
			03

Clackamas County (96)

Deschutes County (80) Washington County (73)

Lane County (58)

## ECONOMICS - FINANCE - PLANNING



# Key Findings: Overall Summary

improving visitor experience and encouraging repeat visits Visitors to Sisters are in general highly satisfied with their experience, but we find several key areas for

with friends/family or vacation rentals. Visitor profile: Visitors tend to be older, traveling without children, on 3-4 night destination vacations staying

Most popular activities: Restaurants, hiking, shopping, breweries, and visiting parks/natural areas are the most popular activities

Recreation sites: McKenzie Pass/Santiam Pass Scenic Byway, Suttle Lake/Scout Lake, Three Sisters Wilderness, Smith Rock, Black Butte and Metolius River are the most popular recreation sites

<u>factors</u> to visitors when deciding whether or not to visit. Most important factors for visiting: Scenic beauty, relaxation, and local dining were rated most important

among main complaints deterring people from visiting the area more. What visitors disliked: Traffic, lack of availability of restaurants and accommodations, and affordability were

What visitors liked: Restaurants/food, scenic beauty, events, and time spent with family were most common positive feedback from visitors

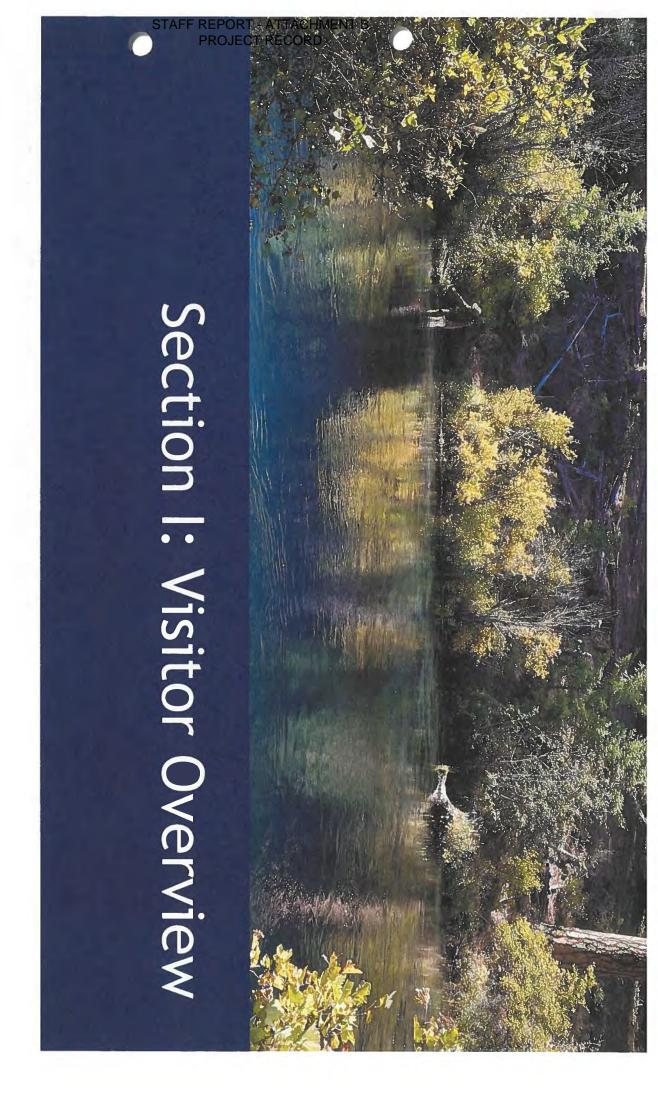
thinking of Sisters for a longer vacation (6+ nights). Future visits: Most visitors are likely to return and would plan future visits of 3-5 nights. Not many are

choose not to visit again Why would they choose not to return? Distance, cost and crowding are among main reasons people would

# On-Site Respondents vs. All Respondents

those who picked up a survey card at a local business visitors. The on-site sample includes visitors intercepted in-person, and sample, which was heavily weighted towards event and campground representation of the average visitor to Sisters compared to the online Note, we assume that on-site surveys provide a more accurate

sample are included for each quantitative survey question in this In the summary analyses that follow, we use the on-site subsample presentation. written feedback. Graphic results for both the on-site subsample and full the full sample (n=1263) to describe visitor satisfaction, trip planning, and (n=212) to describe visitor characteristics and activity participation, and



#### STAFF REPORT - ATTACHMENT B PROJECT RECORD

Visitors primarily stayed in Sisters or Black Butte

Visitor Overview

accommodation Staying with family and friends is the most common type of

Only 27% of visitors stayed at a hotel, motel or resort.

camped About 25% stayed at a private rental and 20% of visitors

destination for 56% of visitors Sisters was a destination trip, rather than a stopover on a trip to another

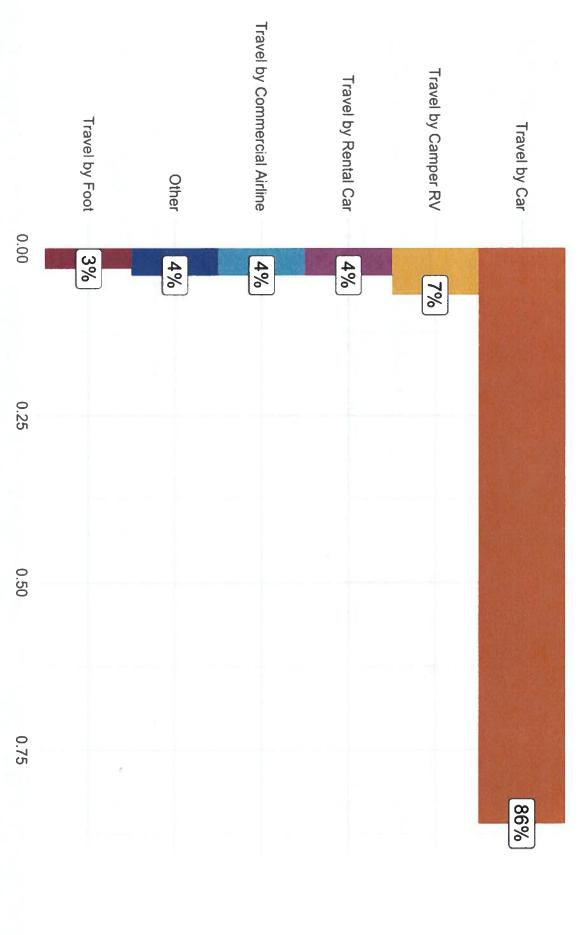
PCT hikers, are common Most travel by car or camper/RV, but other travelers, such as bikers and

vacations. Visitors tend to be older, traveling without children, on 3 to 4-night

The state of		
100000000000000000000000000000000000000		
THE PERSON NAMED IN		
HILYSEL	E.	
10034000		
ALC: STORY	2	
	2	
	133	
	19	
	1	
500,002-75		
A 65555V		
10074590200	8	
Street, and		
3000	100	
CONSTRUCTION OF	1 3	
	- 3	
	3	
	38	
a local		
	100	
	- "	

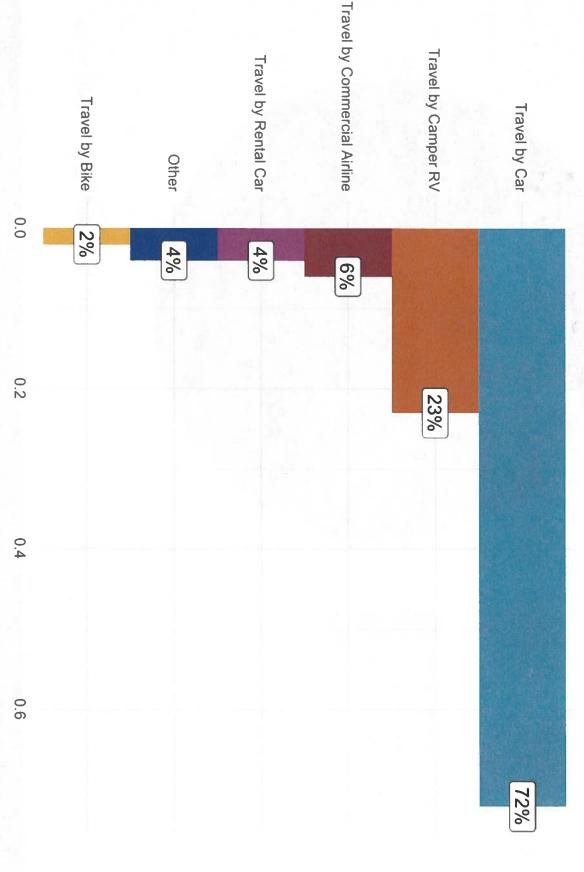
Average Length of Day Trips	Percent of Visitors on Day Trips	Average Length of Overnight Trips	Percent of Visitors on Overnight Trips	Percent of Visitors Traveling with Children	Number of Children	Number of Adults	Average Group Size	
4.6 hours	29%	3.8 nights	71%	28%	0.6	2.6	3.2	

## How Visitors Traveled to Sisters Area

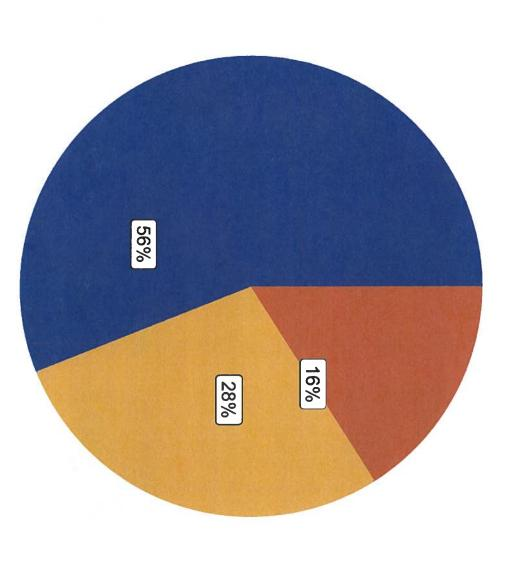


STAFF REPORT - ATTACHMENT B PROJECT RECORD

## How Visitors Traveled to Sisters Area




#### Was Sisters a Destination Trip?

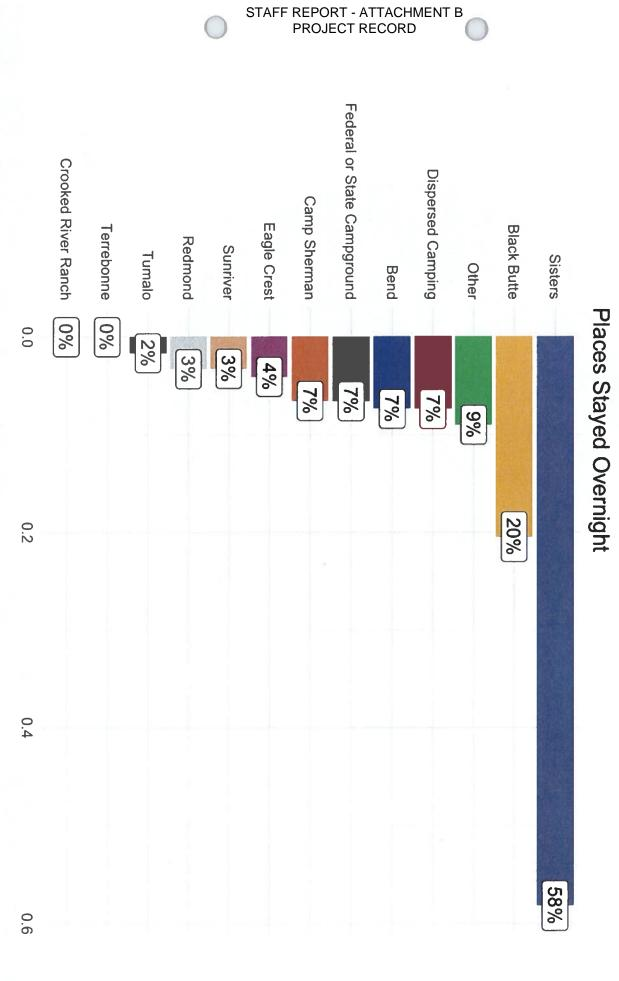




Spur of the Moment Stop

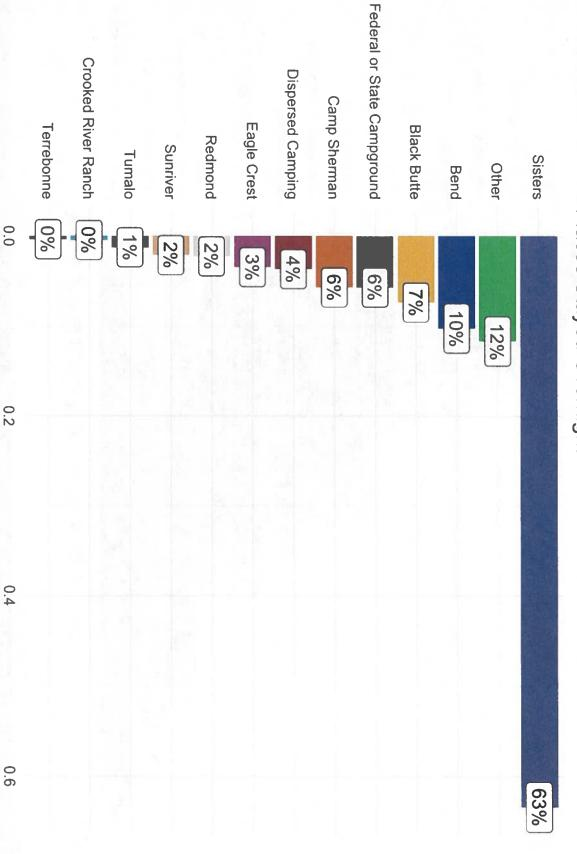
Was Sisters a Destination Trip?



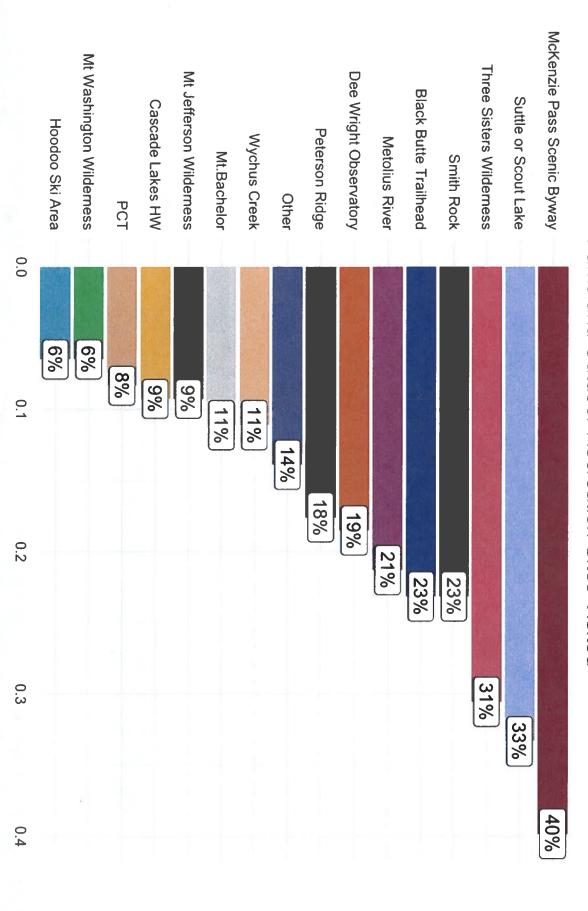


#### STAFF REPORT - ATTACHMENT B PROJECT RECORD

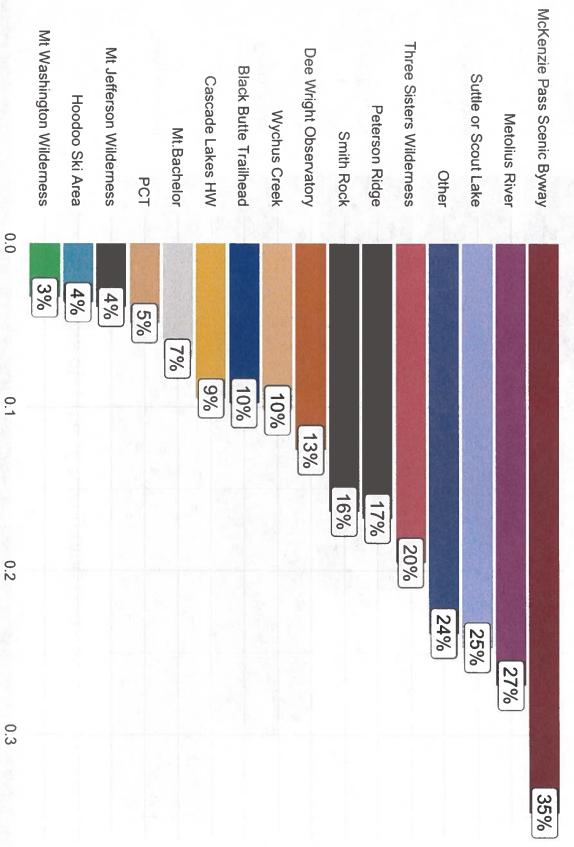
#### Places Stayed Overnight

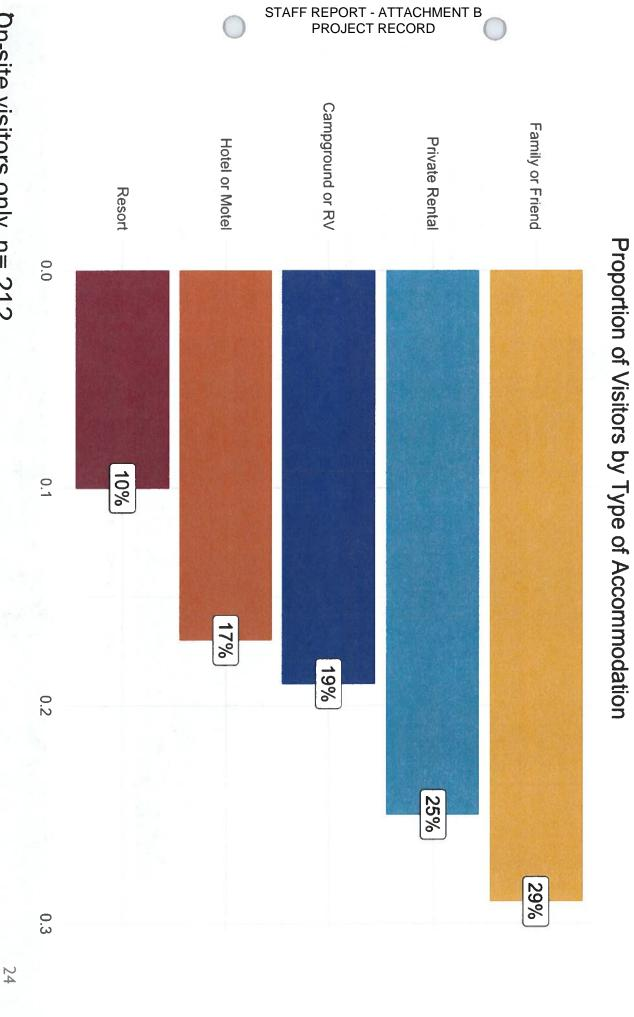


## Parks and Outdoor Recreation Sites Visited



## Parks and Outdoor Recreation Sites Visited





Bed and Breakfast

0%

Private Rental

Hotel or Motel

Resort

6%

43%

Proportion of Visitors by Type of Accommodation



19%



18%



0.0


0.1






#### 0.4

# Average Nights Stayed by Type of Accommodation



STAFF REPORT - ATTACHMENT B PROJECT RECORD




# Differences by Visitor Demographics

likely to stay in a campground (36%) than the overall sample (19%). Low-income visitors (less than \$50,000 household income) were **more** 

for all respondents). Low-income visitors took shorter visits to the area (3.3 nights vs. 3.8 night

respondents). nite visitors were more likely to be on day trips (37% vs. 29% for all

(Note: statistical significance of differences across groups was not tested.) Modes of transportation were similar across all races and incomes



Primary reasons for visiting Sisters area:

Outdoor Recreation: 45%

Dining: 23%

Visit family, friends, relatives: 21%

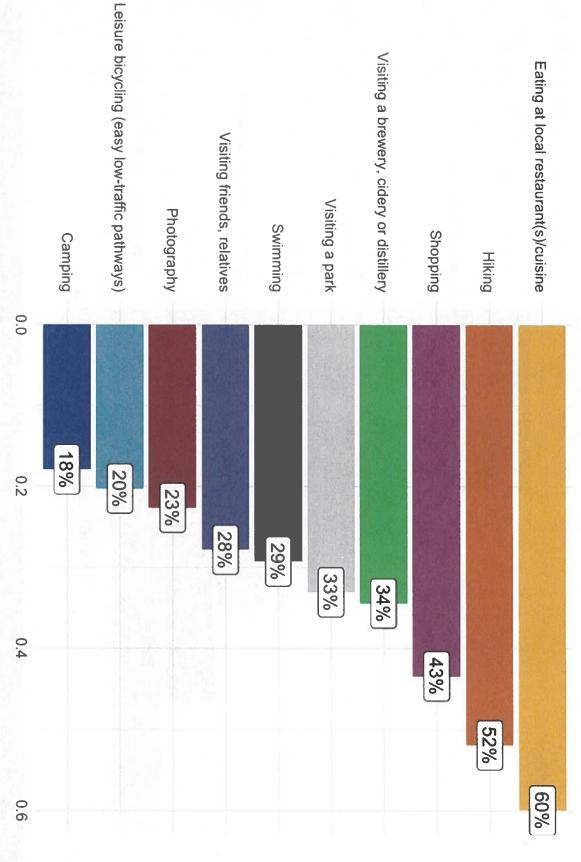
Festival, event or wedding: 8%

Other: 3%

Eating at local restaurants, hiking and shopping are the most common activities

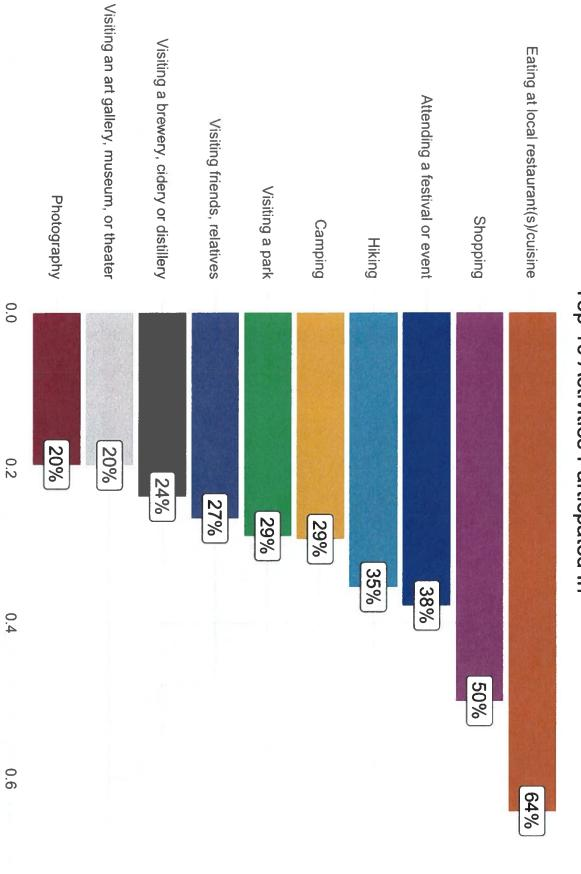
#### Top 10 Activities Particpated In

Visitor Activities



## Visitor Activities

### Top 10 Activities Particpated In



Motorized boating

Geocaching Disc golf Attending a wedding

Climbing

Downhill skiing/snowboarding

Horseback riding

Cross country skiing or snowshoeing

Taking a guided tour trip

Attending a conference or business meeting

River rafting

Visiting a ranch

Hunting Snowmobiling

#### STAFF REPORT - ATTACHMENT B PROJECT RECORD

Golfing

Participating in a sports competition

Running

Off highway vehicle driving

4.2%

4.7%

#### Hiking Shopping Birdwatching Visiting a park Camping Attending a festival or event Backpacking Paddleboarding Visiting a winery or tasting room Road cycling Visit cultural or heritage sites Visiting historical sites **Fishing** Kayaking/canoeing Other **Picnicking** Swimming Viewing wildlife, geology, and botany Leisure bicycling (easy low-traffic pathways) Mountain biking Photography Visiting an art gallery, museum, or theater Visiting a brewery, cidery or distillery Visiting friends, relatives Eating at local restaurant(s)/cuisine Farmers market Activity Percent 13.3% 13.8% 13.9% 16.2% 16.9% 19.6% 19.6% 23.7% 26.5% 28.8% 29.2% 35.4% 37.8% 50.0% 8.2% 8.9% 6.2% 6.7% 6.7% 8.0% 8.1% 7.0% 7.0% 7.7%

Visitor Activities

0.4%

0.8%

1.5% 1.3%

1.0%

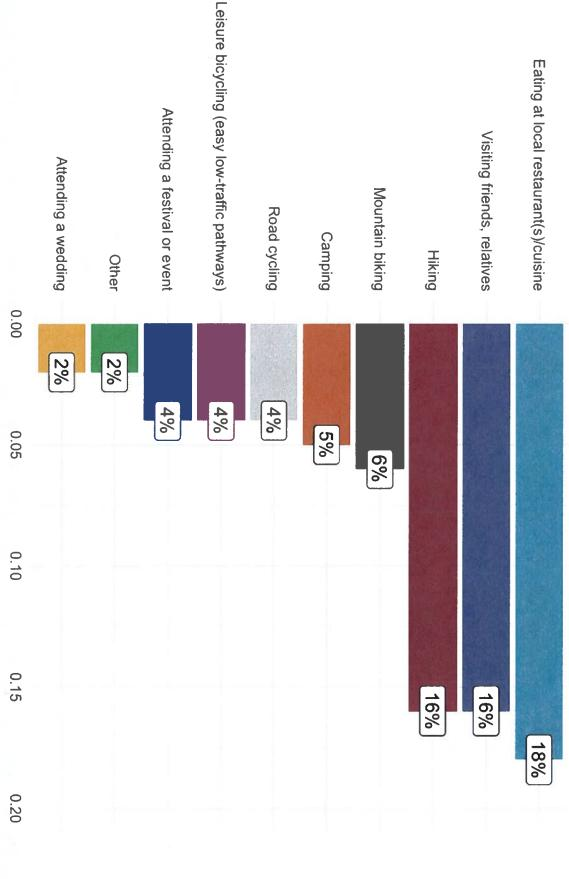
1.8%

1.7% 1.7% 4.0% 2.8% 2.8% 2.1%

2.1%

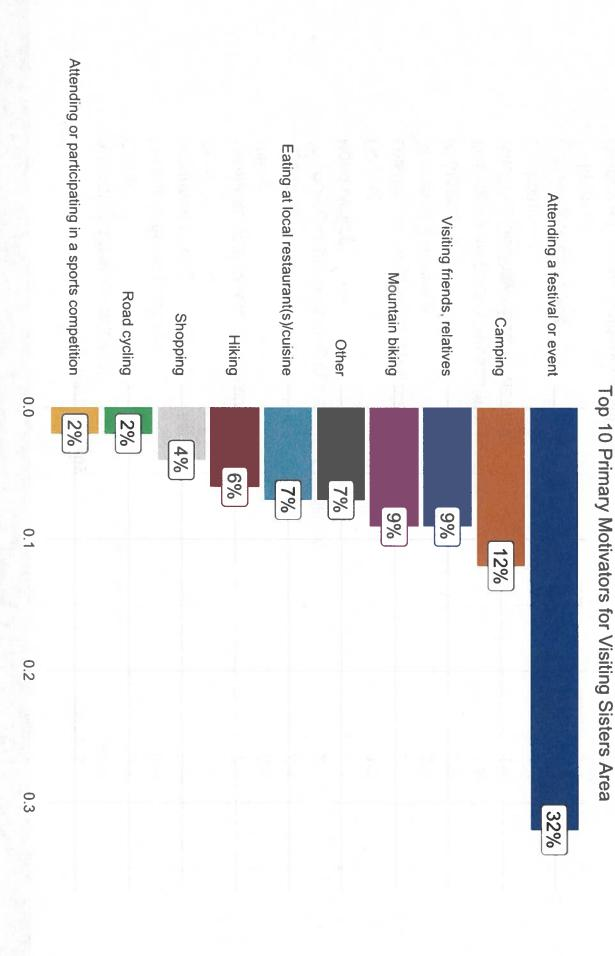
## Visitor Activities

Top 10 Primary Motivators for Visiting Sisters Area



STAFF REPORT - ATTACHMENT B PROJECT RECORD

### Visitor Activities



STAFF REPORT - ATTACHMENT B PROJECT RECORD Attending conferences and/or business meetings

1%

#### Visitor Activities

Visiting a brewery / cidery / distillery	Swimming	Kayaking or canoeing	Backpacking	Wildlife / Geology / Botany viewing	Visiting an art gallery, museum or theater	Photography	Attending a wedding	Leisure bicycling (easy low-traffic pathways)	Fishing	Road cycling	Attending or participating in a sports competition	Shopping	Hiking	Eating at local restaurant(s)/cuisine	Other	Mountain biking	Visiting friends, relatives	Camping	Attending a festival or event	Primary Activity
1%	1%	1%	1%	1%	1%	1%	1%	1%	1%	2%	2%	4%	6%	7%	7%	9%	9%	12%	32%	Percent

factors to visitors. Scenic beauty, relaxation, and local dining were rated most important Why did visitors choose to come?

Visitor Satisfaction

#### How satisfied were they?

visitors. Satisfaction ratings exceeded importance ratings for all factors rated by

#### Exceeding expectations:

culture, and visiting a farm or ranch most exceeded the average ratings for Learning about the cultural history of the area, viewing local art and importance

#### Possible room for improvement:

satisfaction rating relative to their importance Local restaurants, affordability, and outdoor recreation had the lowest

## How Important Were the Following Factors in Deciding to Visit?



A Place to Relax

Outdoor Recreation

**Eating at Local Restaurants** 

Affordability and Ease of Access

STAFF REPORT - ATTACHMENT B PROJECT RECORD


Viewing Local Art and Culture

Visiting Family, Friends and Colleagues

Learning About the Cultural History

Attending a Local Event

Visiting a Farm or Ranch



How Important Were the Following Factors in Deciding to Visit?

Scenic Beauty

A Place to Relay

A Place to Relax

Eating at Local Restaurants

Affordability and Ease of Access

Outdoor Recreation


Attending a Local Event

Viewing Local Art and Culture

Learning About the Cultural History

Visiting Family, Friends and Colleagues

Visiting a Farm or Ranch



## How Satisfied Were Visitors with the Following Qualities?



A Place to Relax

**Outdoor Recreation** 

Visiting Family, Friends and Colleagues

**Eating at Local Restaurants** 

STAFF REPORT - ATTACHMENT B PROJECT RECORD


Affordability and Ease of Access

Viewing Local Art and Culture

Learning About the Cultural History

Attending a Local Event


Visiting a Farm or Ranch

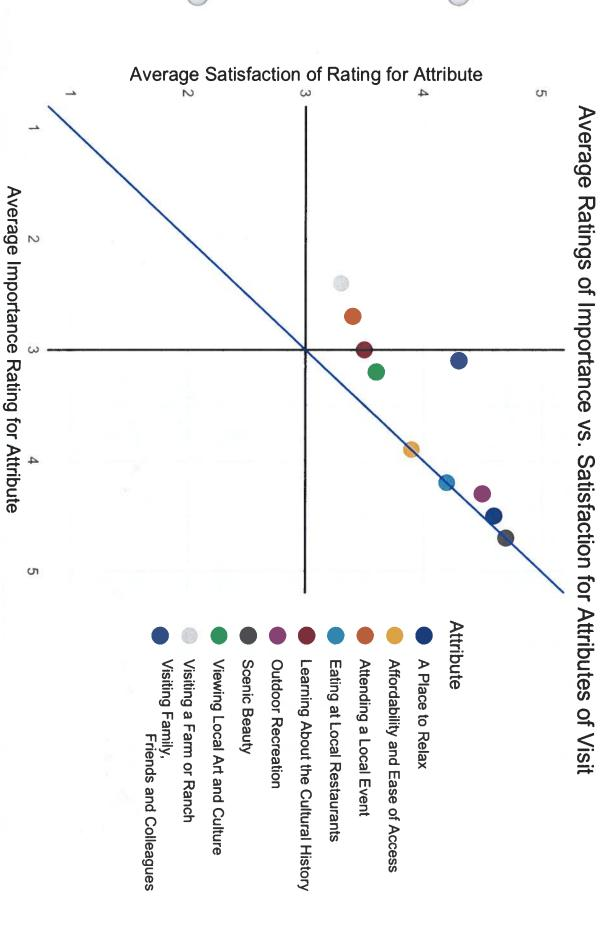


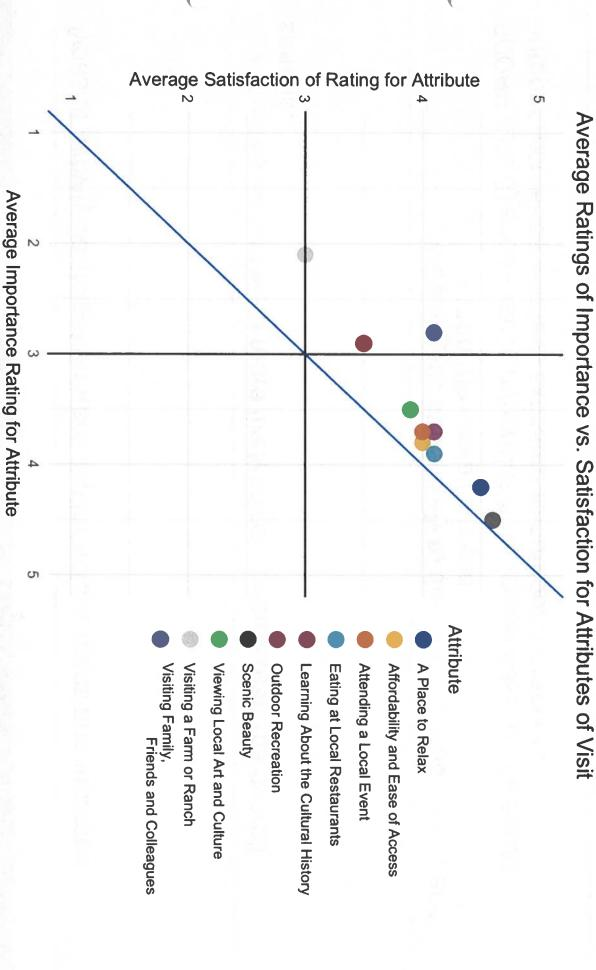
#### STAFF REPORT - ATTACHMENT B PROJECT RECORD

## How Satisfied Were Visitors with the Following Qualities?

Visitor Satisfaction







Types of activity participation were similar across races and incomes.

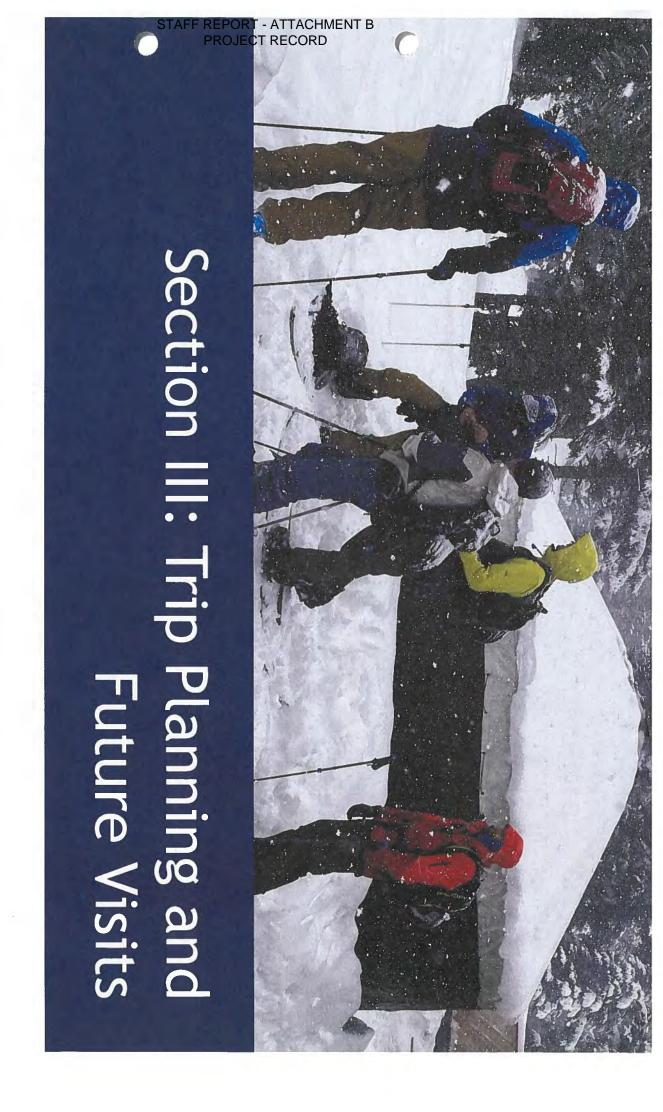
Differences by Visitor Demographics

sample. Low-income visitors were more likely to go camping than the overall

less likely to go hiking than the overall sample. Nonwhite visitors were slightly more likely to do shopping and biking, and

SCORP (2018) shows racial minorities have less access to info about outdoor recreation and less exposure to outdoor recreation

Visitor satisfaction was similar across races and incomes.



## Trip Planning and Future Visits

advertising and information for visitors Word of mouth and personal experience provided some of the best

This is what the current average length is (3.8 nights). Future visitors were most likely to want to stay 3-5 nights on a future visit.

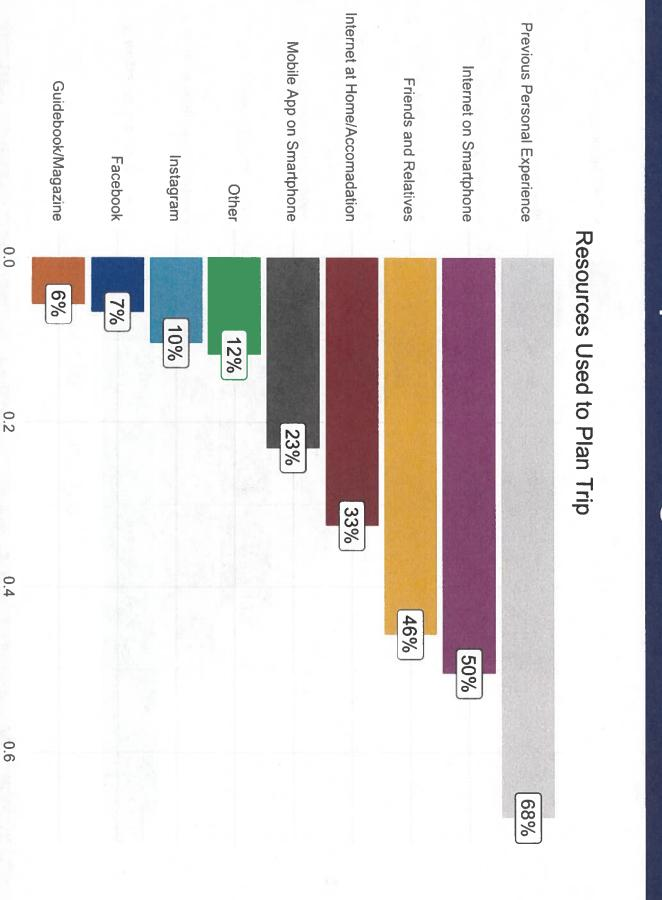
swimming) in future visits, but were less likely to have done so on their last Visitors want to participate in water-based recreation (kayaking, SUP, and

**vacation** (only 13% said they would visit for 6+ nights) Respondents generally did not view Sisters as a destination for a full

\$217 per party per night on overnight visits to Sisters. On average, visitors spent about \$133 per party per day on day visits and

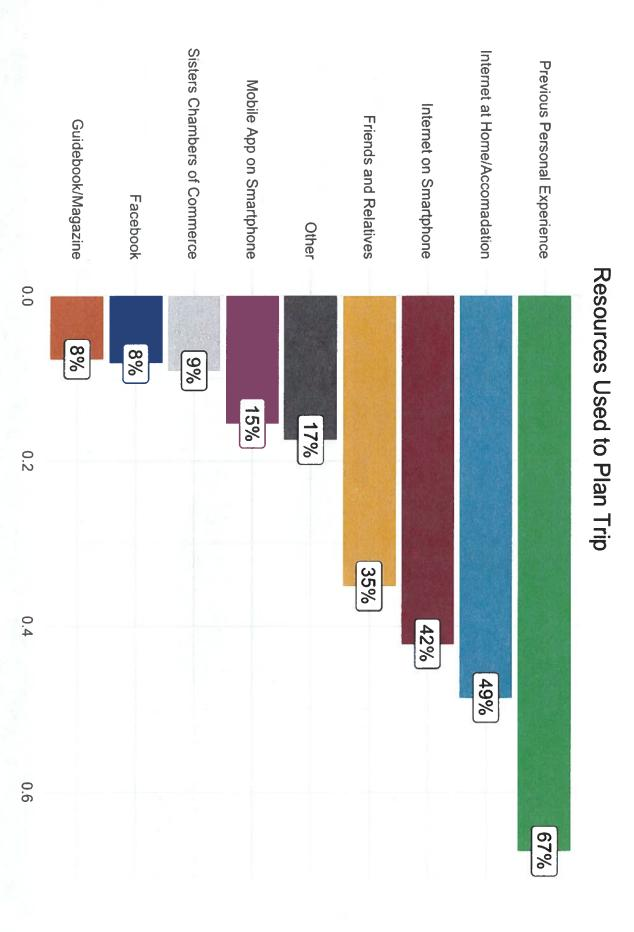
visitors were much less likely to consider visiting Sisters for an event. Event successes: event visitors are likely to return for events. Non-event

# rip Planning and Future Visits



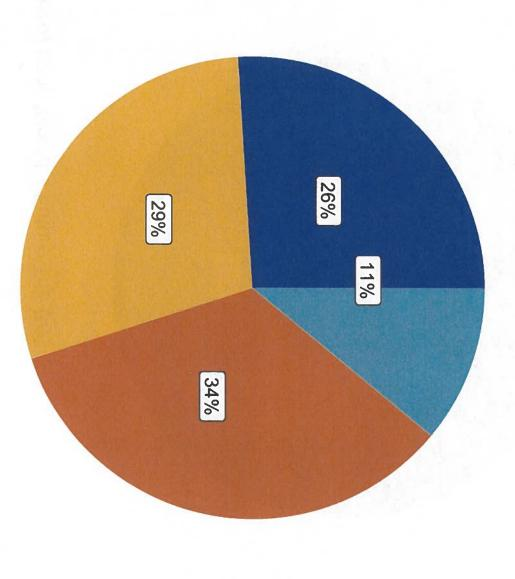
STAFF REPORT - ATTACHMENT B PROJECT RECORD


## Irip Planning and Future Visits



#### How Long Would a Future Trip Be?

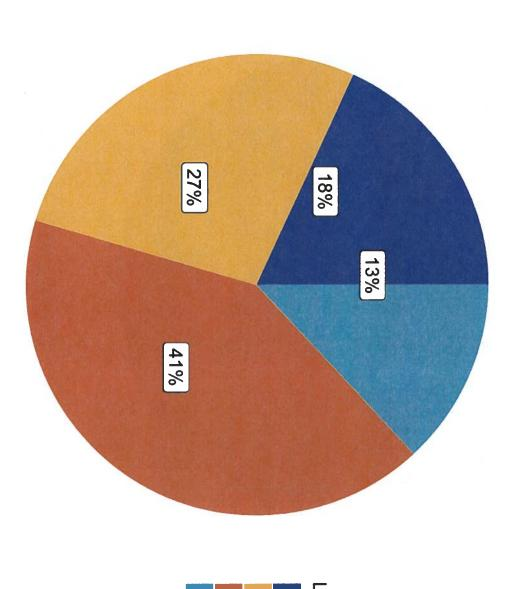
Irip Planning and Future Visits






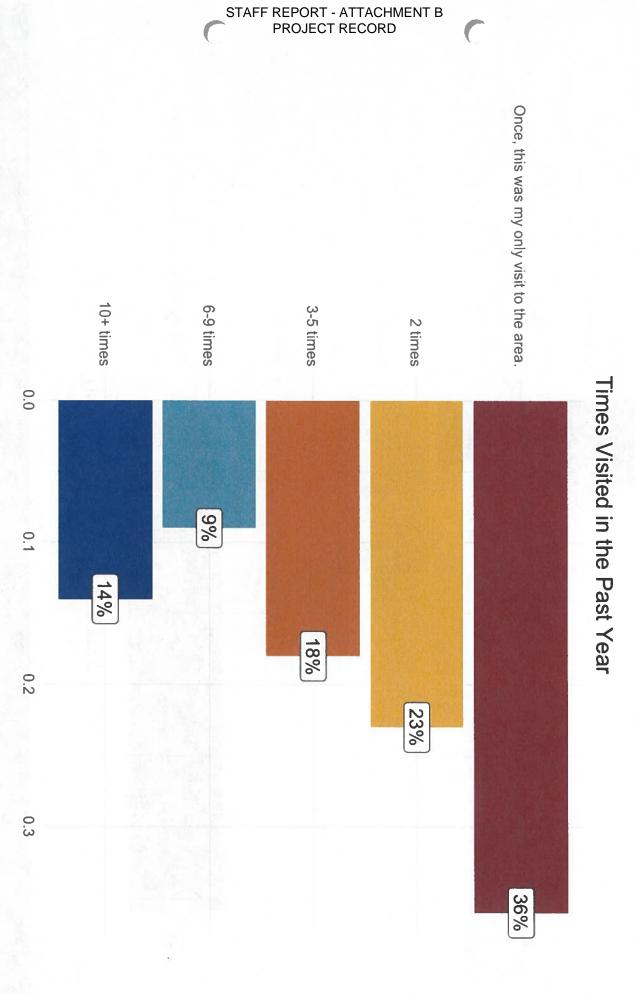
## Trip Planning and Future Visits

How Long Would a Future Trip Be?





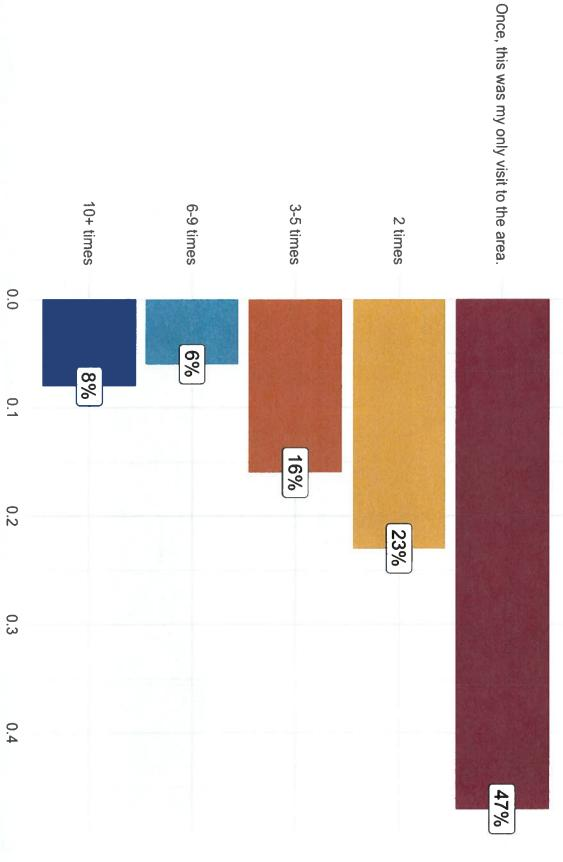
# Irip Planning and Future Visits



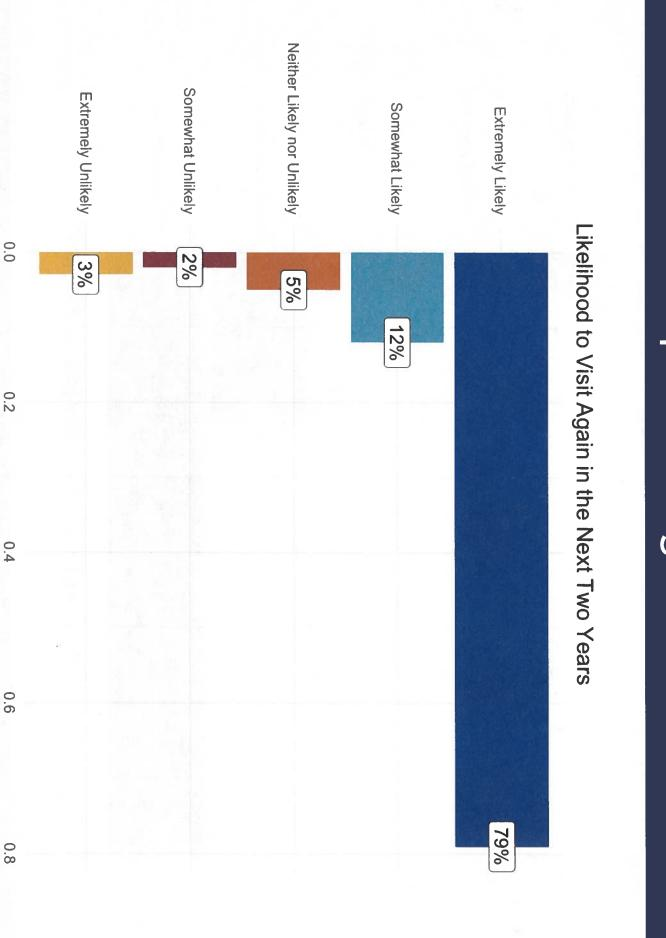
#### STAFF REPORT - ATTACHMENT B PROJECT RECORD

## Trip Planning and Future Visits



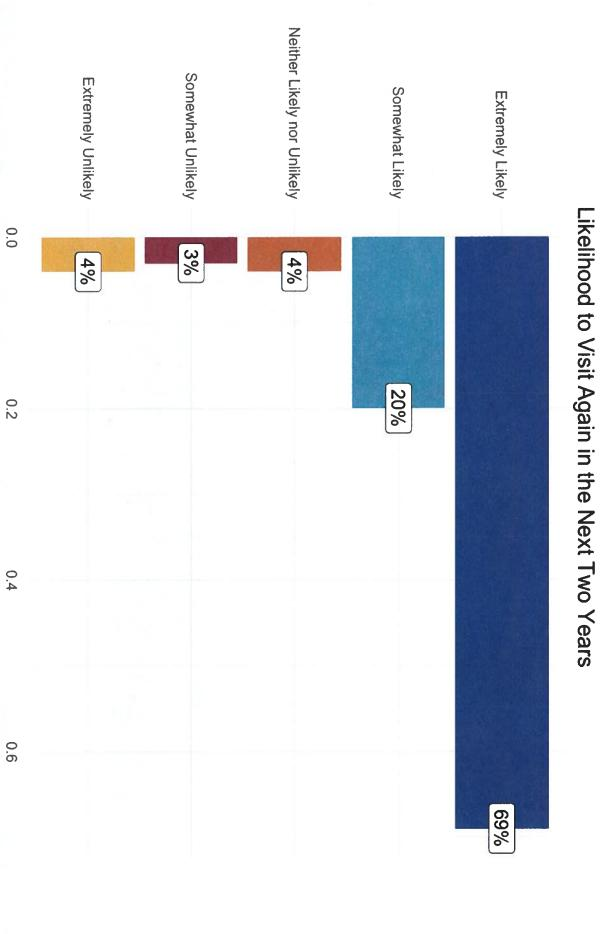


# rip Planning and Future Visits



STAFF REPORT - ATTACHMENT B PROJECT RECORD

## Trip Planning and Future Visits



STAFF REPORT - ATTACHMENT B PROJECT RECORD

56%

STAFF REPORT - ATTACHMENT B PROJECT RECORD

Companion/Family Prefers Other Things

11%



0.0

0.2

0.4

Don't Like Doing Things Outdoors  $\left\{0\%\right\}$ 

Lack of Information

0%

Other 0%

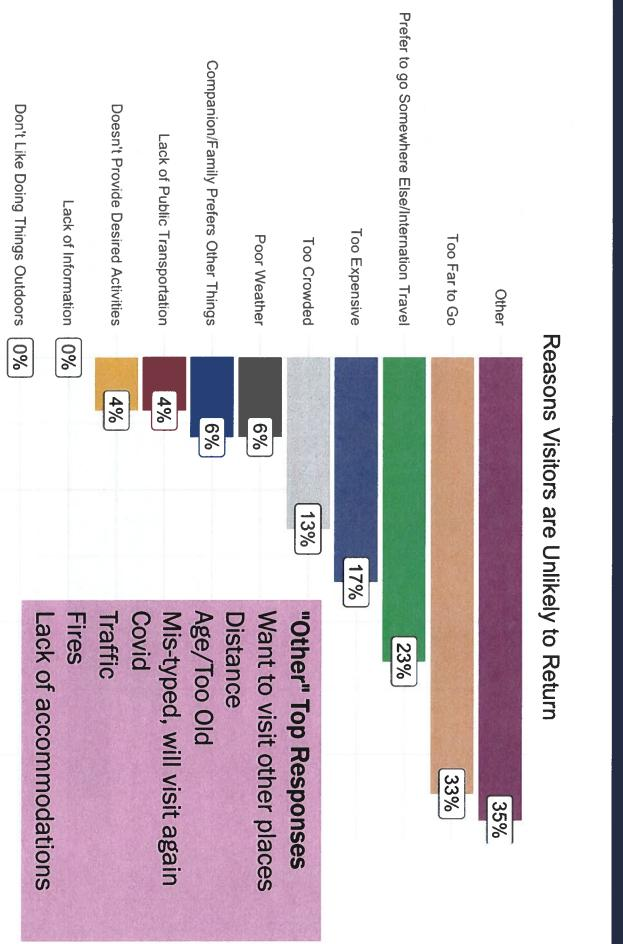
0.0

0.1

0.2

0.3

## Trip Planning and Future Visits

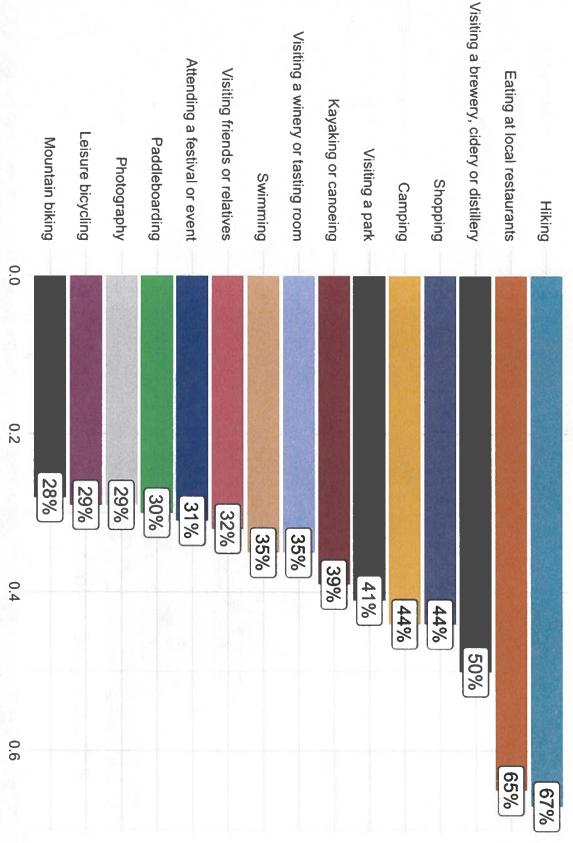


STAFF REPORT - ATTACHMENT B

PROJECT RECORD

# Irip Planning and Future Visits

## Activities People Would Like to Do on Future Visits

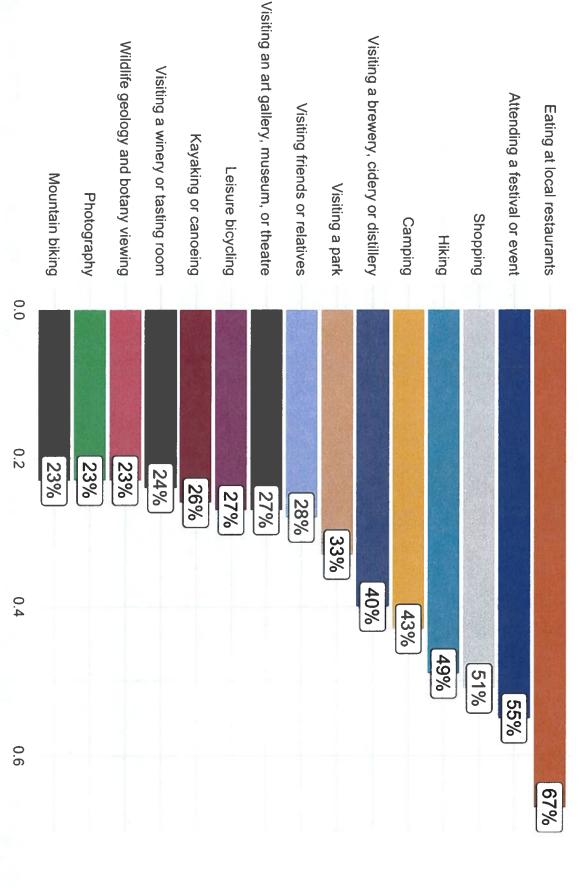


STAFF REPORT - ATTACHMENT B

PROJECT RECORD

## Irip Planning and Future Visits

## Activities People Would Like to Do on Future Visits



#### STAFF REPORT - ATTACHMENT B PROJECT RECORD

2%	Consider establishing a pusiness or residence
2%	
2%	Snowmobile
2%	Hunting
2%	Motorized boating
3%	Attending a conference or business meeting
3%	Geocaching
3%	Climbing
4%	Disc golf
6%	Other
6%	Guided tour trip
6%	Sports competition
6%	Off highway driving
7%	Visiting a ranch
7%	Running
7%	Horseback riding
8%	Downhill skiing, snowboarding
8%	Golfing
11%	Cross country skiing, snowshoeing
11%	River rafting
12%	Road cycling
13%	Backpacking
14%	Birdwatching
15%	Paddleboarding
18%	Visiting cultural heritage sites
18%	Fishing
20%	Attending a farmers market
20%	Swimming
21%	Visiting historical sites
21%	Picnicking
23%	Wildlife geology and botany viewing
23%	Photography
23%	Mountain biking
24%	Visiting a winery or tasting room
26%	Kayaking or canoeing
27%	Visiting an art gallery, museum, or theatre
27%	Leisure bicycling
28%	Visiting friends or relatives
33%	Visiting a park
40%	Visiting a brewery, cidery or distillery
43%	Camping
49%	Hiking
51%	Shopping
55%	Attending a festival or event
67%	Eating at local restaurants
Percent	Activity

rip Planning and Future Visits

# Differences by Visitor Demographics

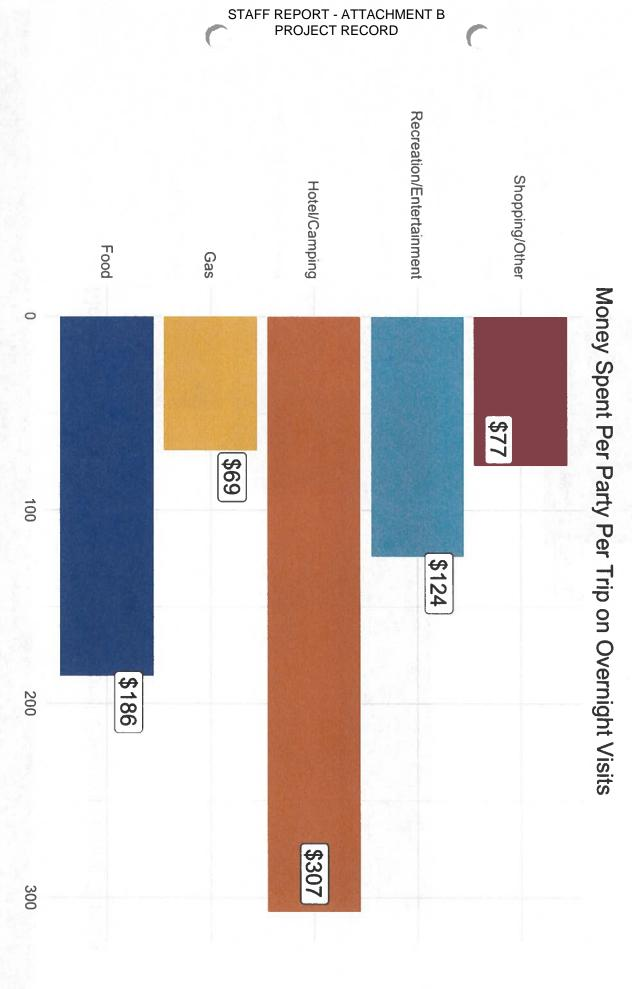
shopping and visit the farmer's market than the overall sample. Low-income visitors were more likely to want to eat at local restaurants, go

- -> Low-income visitors are less likely to want to go hiking in the
- expensive than the average visitor. -> Low-income visitors were 2.4x more likely to rate Sisters as too

Sisters area in the next two years Nonwhite respondents were less likely to be "extremely likely" to visit the

(60% of nonwhite respondents, vs. 69% of all respondents and 79% of all on-site respondents).

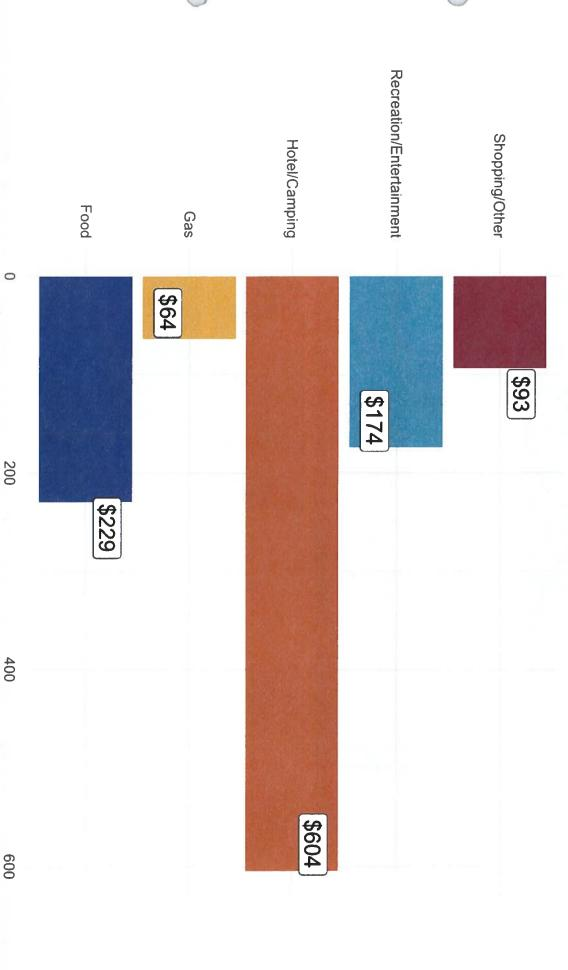
### Economic Impact



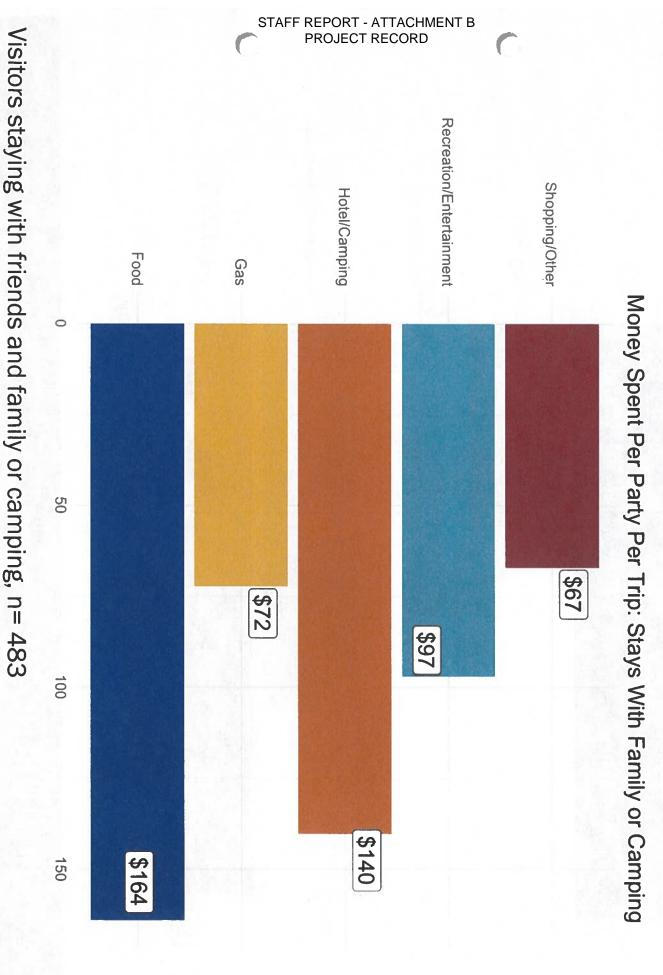
62

#### Economic Impact

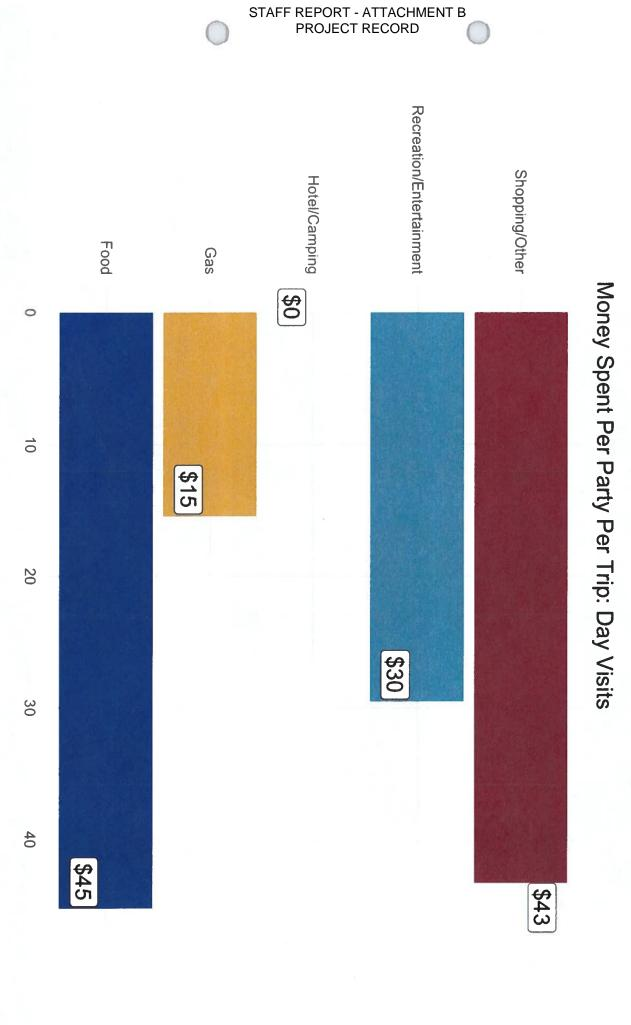
Money Spent Per Party Per Trip: Hotel and Vacation Rental Guests




STAFF REPORT - ATTACHMENT B PROJECT RECORD



#### Economic Impact





#### Visitors Liked

#### Visitors Disliked

Restaurants, bars and dining

Traffic and parking

Natural beauty

**Events and festivals** 

STAFF REPORT - ATTACHMENT B

PROJECT RECORD

Lack of availability of restaurants

accommodations

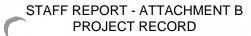
Lack of availability or expense of

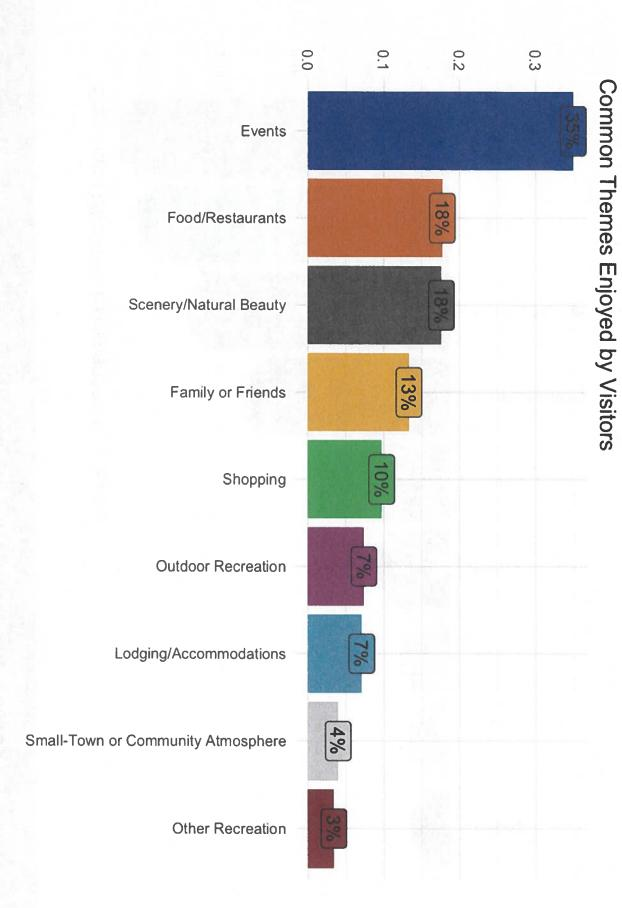
Relaxation and family time

Situational-covid, smoke, staffing

Nice lodging and access to outdoor recreation

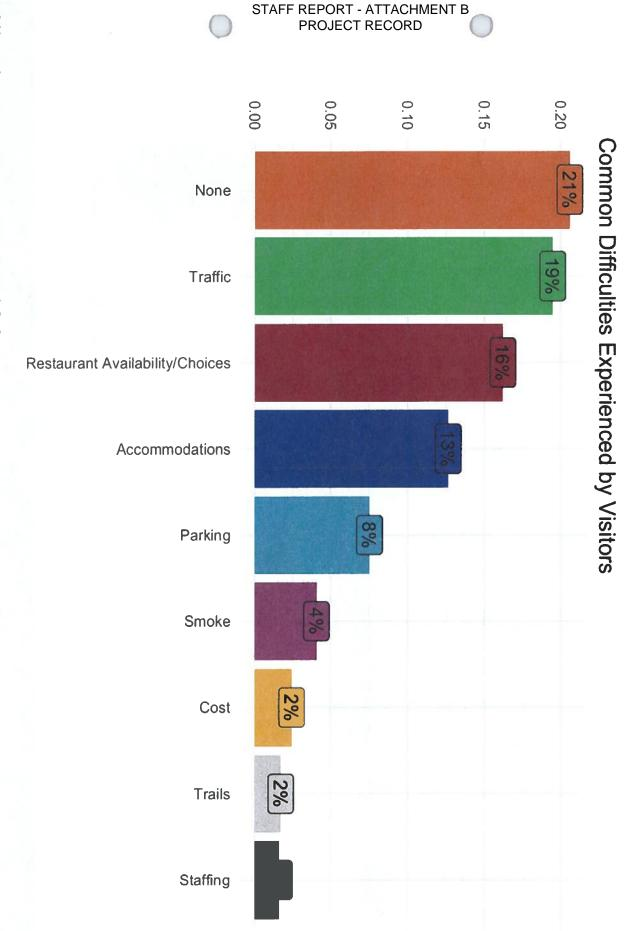
Cost or expense





-eedback: What Visitors Enjoyed

# Feedback: Difficulties Encountered by Visitors



## Quotes: What Visitors Enjoyed

- Hiking to surrounding waterfalls and taking walks through Sisters. Also enjoyed the restaurants.
- Music, picnic in the park in the center of town enjoying food from a local restaurant.
- I enjoy so much about the Sisters area, and used to live there. The Folk hiking, backpacking, skiing, all things outdoors! Fest was my reason for my last trip, but I also go for the wilderness
- I like the Sister Creekside CG. there is a bit of traffic noise, but nice campground, close to Peterson Ridge trails and easy shopping!
- Trails close to town, easy access to great food
- school and we biked to our musical events on well maintained bike Well-organized folk festival. Very accommodating camping at the high
- attend. In 2018 I was finally able to attend this spectacular event. The quilt show and classes have been a lifelong dream of mine to

# **Quotes: Difficulties Visitors Faced**

- Too much traffic on Main Street. Noisy. Takes away from the charm of
- left at the intersections of town. started going through the residential streets to keep from having to turn TRAFFIC! Getting out onto the main road to go anywhere was crazy. We
- Bend and drive or ride my bike to Sisters Lodging is sparse and super expensive. that is the main reason I stay in
- I have never been able to actually stay in Sisters, during the Quilt Show week, because the hotels etc. fill up so quickly.
- stayed in Bend and drove over for the day. Affordable places to stay. Would've liked to stay in Sisters . Instead
- businesses and wish that we could've supported them Many closed restaurants due to staffing. We feel very sorry for local
- of a challenge main route through town makes turning around to back track somewhat Parking is somewhat limited / not clearly marked and traffic on the

### Quotes: Improvements Visitors Want

- More dining options and places to stay.
- Sadly, it's the inability to get accommodation. If I don't have a place to stay near Sisters, I have to day-trip it, and it's a punishingly long day trip from where I live.
- ...encourage hotels to not raise their rates so excessively during the festival. We would have stayed longer.
- Add more places for quick healthy food rather than sit down food. More affordable places to stay overnight. Getting too expensive so I typically make it a day event.
- More biking trail variety. Biking specific trails. Biking shuttle.
- More resorts/hotels near downtown similar to 5 Pines
- Another similar campground in the area, limiting vehicles to the when we weren't cycling) campground, businesses with broader hours (everything was closed
- I wish you could move the highway. I always worry about pedestrians crosswalks? Stop signs? when driving through. Maybe some way to slow down traffic, raised

### Word Cloud: What Visitors Enjoyed Most

Q15 What did you enjoy most about your visit?

Folk Festival Quiet area Sisters Stampede Music trails Visiting friends sister's Everything lovely friendly people river stores also atmosphere bakery weather amazing good riding small town variety Sisters Folk setting festival natural beauty Sisters Quilt Staying bike trails great parks friends Eating event outdoors local Scenery music festival Relaxing work enjoyed tamily community Hiking away beautiful shops restaurants quilt show place Sisters nature quilts fun love go Shopping Attending town Seeing quilts walk RV park Mountain bike Sisters Creekside Campground Peterson Ridge wonderful quality beauty surrounding VIEWS bike race friendly new beautiful scenery Camping Creekside Campground VISITING easy Outdoor Quilt Easy access Sisters Coffee mountains time coffee shop Walking around Black Butte nice Great music people local restaurants around town many beauty area Sisters Outdoor restaurants lots 100d road Seeing Beautiful area

## Word Cloud: Difficulties Visitors Faced

Q16 What was the main difficulty you and/or your group encountered during your trip?

restaurants open Crowded due Covid difficulties challenging Venues use Stayed dinner lot lunch hot many people Closed stay sisters available festival warm Na help reservations little event room Long outside places eat visit camping easy enough problem N Lack go Smoke fires town traffic main many Air quality Traffic town night lodging ry time much

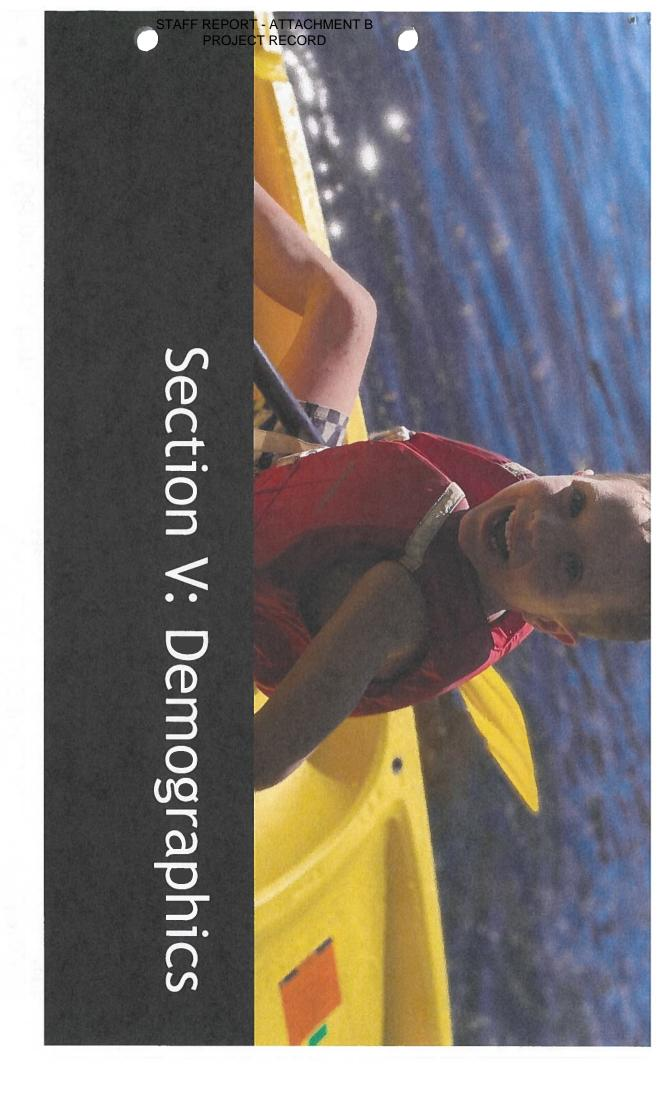
Sisters housing Traffic expensive Nones

weather quilt show good place stay take area year day closed early drive accommodations seating Finding place wanted campground trip really big around Finding Finding restaurant Nothing local Smoke great Covid Parking walk restaurants stay Bend heat much traffic Folk Festival Make Long lines Shops weekend hotel way hard food places one availability restaurants closed cancelled quilt Waiting

# Word Cloud: Improvements Visitors Want

Q17 What improvements could be made to make you a repeat visitor to the Sisters area?

show downtown Sisters Folk Festival Dack repeat visitor OptionS please Keep around S fires event smaller find without accommodations move people definitely come longer Make Open love Sisters return Way Less always left Stay help Nice season Improve Year limited place access Camping much Shops IV parks great home None really Nothing places stay traffic work area Maybe housing go available close try improvements come back affordable sure live Will lodging Visit big think enjoy restaurants hours Better quilt parking one town see Sisters day stop quilt show things love already repeat visitor time know already Will back Bend need main street Campground venues N even food NA RV sitting hotels Covid



Gender: 68 percent female

Non-Binary Other

<1% <1%

68%

31%

Female

Male

Gender

Percent

Demographics

Age:	
ob percent aged 51	
r aged	F ) ( ) ( )
DT C	7 2
and over	; )
over	
21-3	

Ages	Percent
Under 20	9%
21-30	6%
31-40	10%
41-50	9%
51-60	18%
61+	48%

\$100 000	Income: 52 percent made over

Income	Percent
\$150,000+	27%
\$100,000-\$149,999	25%
\$75,000-\$99,999	19%
\$50,000-\$74,999	18%
\$20,000-\$49,999	8%
Less than \$20,000	2%

Household Status: 44 percent households with adult kids

Demographics

Race: 94 percent white

Ethnicity: 97 percent not Hispanic/Latino

Household Status	Percent
Single, no children	10%
Household (couple, no children)	27%
Household (single or couple)	
w/children living at home	19%
Household (single or couple)	
w/grown children not at home	44%
Race	Percent
Asian, Asian Indian or Pacific	
Islander	2%
Black or African American	<1%
Native American or Alaska Native	<1%
Write In	2%
Two or more races	2%
White/Caucasian	94%


Hispanic/Latino

Percent

Los Angeles



Portland



Seattle



Boise



### ECONOMICS · FINANCE · PLANNING





1130 SW Morrison St., Suite 318 Portland, OR 97205 503.248.0313 lancastermobley.com

### Memorandum

To:

City of Sisters

From:

Melissa Webb, PE

Date:

December 20, 2023

Subject: 69013 Camp Polk Road Amendment

Trip Generation and Transportation Planning Rule Analysis



RENEWS: 06/30/24

### Introduction

This memorandum reports the findings of a trip generation analysis conducted for a text amendment to the Sisters Development Code for a property located at 69013 Camp Polk Road in Sisters, Oregon. The study reviews the morning peak hour, evening peak hour, and average daily trip generation potential of the site under both the existing allowable land uses and the proposed additional allowable land uses. This memorandum also addresses the Transportation Planning Rule (TPR) to demonstrate that the transportation system is capable of supporting any changes in traffic intensity resulting from the proposed amendment.

### Project Location & Description

The project site, zoned as TC (Tourist Commercial), is located north of E Barclay Drive and west of Camp Polk Road in Sisters, Oregon. The site includes a single tax lot, lot 1101 of map 151004000, which encompasses an approximate total of 4.61 acres. Currently there is one single-family dwelling located on the project site (often referred to as the "Conklin's Guest House").

The project involves leaving the property zoned as TC and including a text amendment to the Sisters Development Code (SDC) to include additional allowable uses in the TC zone. In addition to the parcel mentioned above, the TC zone applies to portions of two other tax lots: 151004BD01901 (currently undeveloped) and 151004BD01900 (currently developed with Cascade Distillery).

Figure 1 presents an aerial image of the nearby vicinity with the project site outlined in yellow.

site could include the development of a 50,200 square foot restaurant. A restaurant this size would be unlikely: for reference, the Sisters Bi-Mart is approximately 36,000 square feet. A review of similar high turnover sit-down restaurants in Sisters shows that the restaurant square footages range between 2,000 and 6,000 square feet. Given the large lot size, a restaurant square footage of 6,000 square feet was assumed, which would be a similar size to Three Creeks Brewing.

Under current zoning, land use code 932 is expected to attract pass-by and diverted trips. Pass-by trips are trips that leave the adjacent roadway to patronize a land use and then continue in their original direction of travel. Like pass-by trips, diverted trips are trips that divert from a nearby roadway not adjacent to the site to patronize a land use before continuing to their original destination. Pass-by trips do not add additional vehicles to the surrounding transportation system; however, they do add additional turning movements at site access intersections. Diverted trips may add turning movements at both site access and other nearby intersections.

Pass-by trip generation was determined by referencing data from the Pass-By and Data Rate Tables in the appendix of the Trip Generation Manual. The following rates were utilized for determining pass-by trip generation:

LUC 932 (High-Turnover (Sit-Down) Restaurant)

- Approximately 43 percent of evening peak hour site trips are assumed as pass-by trips; and
- The average weekday pass-by trip rate is assumed to match the evening peak hour rate.

### **Proposed Zoning Amendment**

To determine trip generation with the proposed zoning amendment, it is assumed that the proposed development following the text amendment may be considered the reasonable "worst-case" development scenario. For the purpose of this analysis, two proposed additional land uses to the TC zone were analyzed and the following assumptions made:

- LUC 411, Public Park it was assumed that the entire 4.61-acre site would be used as a public park.
- LUC 416, Campground/Recreational Vehicle Park it was assumed that a maximum of 80 campsites would be available.

### **Analysis Summary**

The trip generation calculations show that under existing conditions, the subject site could reasonably be developed to generate up to 57 morning peak hour trips, 31 evening peak hour trips, and 368 average weekday trips. Following the text amendment to the development code, looking at a worst-case development scenario, the site could be developed with a campground/recreational vehicle park that could generate up to 17 morning peak hour trips, 22 evening peak hour trips, and 220 average weekday trips.

The trip generation estimates are summarized in Table 2. Detailed trip generation calculations are included as an attachment to this memorandum.



**Table 2: Trip Generation Comparison** 

ITE Carla	land a series	Mori	ning Peak	Hour	Even	ing Peak	Hour	5.7. T.
ITE Code	Intensity	ln	Out	Total	In	Out	Total	Daily Trips
	Curren	t Zoning	– Allow	ed Land I	Jse			
932 – High Turnover (Sit- Down) Restaurant	6,000 SF	31	26	57	33	21	54	644
Pass-By Rate	(-/43%/43%)	-			-14	-9	-23	-276
Total Net Site	Trips	32	26	57	19	12	31	368
	Proposed Zonin	g Amen	dment -	Addition	al Land (	Jses		
416 – Campground/ Recreational Vehicle Park	80 campsites	6	11	17	14	8	22	220¹
411 – Public Park	4.6 Acres	0	0	0	0	1	1	4

### Table Notes:

Based on the above analysis, following the text amendment to the TC zone in the Sisters Development Code, the development of a campground/recreational vehicle park with a maximum of 80 campsites will not generate more trips than a 6,000 square foot restaurant that can be constructed under existing conditions. In addition, if the entire site acreage was developed as a public park, the estimated number of trips generated would also be fewer than the number of trips that could be generated with a 6,000 square foot restaurant. Furthermore, a restaurant use would only utilize a portion of the site; thus, the potential for trip generation under current zoning would be even greater than what is show in Table 2.

### **Additional Parcels**

The TC zoning district applies to portions of two other tax lots:

The first lot (151004BD01900) is currently developed with Cascade Distillery. Table 1 shows that a distillery is more trip-intensive than either a campground/recreational vehicle park or a public park. With the proposed text amendment changes, a distillery would still be a permitted land use in the TC zone.

The second lot (151004BD01901) is zoned North Sisters Business Park (NSBP) District except for a small corner that is zoned TC. The site is currently undeveloped and is considered "unbuildable" due to being in the runway protection zone associated with the nearby Sisters Eagle Airport.

If the site were ever to be developed in the future, the NSBP district has permitted land uses, such as restaurants and coffee shops, that are more trip-intensive than either of the uses proposed with the amendment to the TC zone (campground/recreation vehicle park or a public park). Furthermore, as demonstrated for the subject site, the proposed text amendment for the TC zone would only add uses that are lower trip generators than what is currently permitted.



<sup>1.</sup> No weekday rate data was provided; therefore, the weekday rate was estimated to be ten times the evening peak hour rate.

### Transportation Planning Rule

The Transportation Planning Rule (TPR) is in place to ensure that the transportation system is capable of supporting possible increases in traffic intensity that could result from changes to adopted plans and land-use regulations. The applicable elements of the TPR are each quote directly in italics below, with responses following.

### 660-012-0060 Plan and Land Use Regulation Amendments

- 1. If an amendment to a functional plan, an acknowledged comprehensive plan, or a land use regulation (including a zoning map) would significantly affect an existing or planned transportation facility, then the local government must put in place measures as provided in section (2) of this rule, unless the amendment is allowed under section (3), (9) or (10) of this rule. A plan or land use regulation amendment significantly affects a transportation facility if it would:
  - (a) Change the functional classification of an existing or planned transportation facility (exclusive of correction of map errors in an adopted plan);
  - (b) Change standards implementing a functional classification system; or
  - (c) Result in any of the effects listed in paragraphs (A) through (C) of this subsection based on projected conditions measured at the end of the planning period identified in the adopted TSP. As part of evaluating projected conditions, the amount of traffic projected to be generated within the area of the amendment may be reduced if the amendment includes an enforceable, ongoing requirement that would demonstrably limit traffic generation, including, but not limited to, transportation demand management. This reduction may diminish or completely eliminate the significant effect of the amendment.
    - (A) Types or levels of travel or access that are inconsistent with the functional classification of an existing or planned transportation facility;
    - (B) Degrade the performance of an existing or planned transportation facility such that it would not meet the performance standards identified in the TSP or comprehensive plan; or
    - (C) Degrade the performance of an existing or planned transportation facility that is otherwise projected to not meet the performance standards identified in the TSP or comprehensive plan.

<u>Response:</u> Subsections (a) and (b) are not triggered since the proposed land use action will not impact or alter the functional classification of any existing or planned facility and the proposal does not include a change to any functional classification standards.

Regarding subsection (c), the proposed text amendment is not projected to increase the morning peak hour, evening peak hour, or average daily trip generation potential of the site. Accordingly, the proposed text amendment is not expected to have a significant impact on the operation of area streets and intersections since there is no expected increase in the peak hour or daily trip generation potential of the site. Therefore, subsection (c) will not be triggered.



### Conclusions

A text amendment to the Sisters Development Code is proposed to include development of additional allowable land uses in the TC zone as well as clarify permissible uses in the zone. The proposed additional allowable land uses are consistent with the purpose of the TC zone shown in SDC 2.12.100.

The proposed text amendment to the Sisters Development Code will not degrade the performance of any existing or planned transportation facility. Accordingly, the TPR is satisfied, and no mitigation is necessary or recommended in conjunction with the proposed text amendment.

### **Attachments**

Trip Generation – Existing Conditions
Trip Generation – Proposed Conditions





### TRIP GENERATION CALCULATIONS Existing Conditions

Land Use: High-Turnover (Sit-Down) Restaurant

Land Use Code: 932 Land Use Subcategory: All Sites

Setting/Location General Urban/Suburban

Variable: 1000 SF GFA Trip Type: Vehicle Formula Type: Rate

Variable Quantity: 6

### **AM PEAK HOUR**

Trip Rate: 9.57

	Enter	Exit	Total
Directional Split	55%	45%	
Trip Ends	31	26	57

### PM PEAK HOUR

Trip Rate: 9.05

	Enter	Exit	Total
Directional Split	61%	39%	
Trip Ends	33	21	54

### **WEEKDAY**

Trip Rate: 107.2

	Enter	Exit	Total
Directional Split	50%	50%	
Trip Ends	322	322	644

Source: Trip Generation Manual, 11th Edition



### TRIP GENERATION CALCULATIONS Proposed Use

Land Use: Public Park

Land Use Code: 411

Land Use Subcategory: All Sites

Setting/Location General Urban/Suburban

Variable: Acres Trip Type: Vehicle Formula Type: Rate

Variable Quantity: 4.6

### AM PEAK HOUR

Trip Rate: 0.02

	Enter	Exit	Total
Directional Split	59%	41%	
Trip Ends	0	0	0

### PM PEAK HOUR

Trip Rate: 0.11

	Enter	Exit	Total
Directional Split	55%	45%	
Trip Ends	0	1	1

### WEEKDAY

Trip Rate: 0.78

	Enter	Exit	Total
Directional Split	50%	50%	
Trip Ends	2	2	4

Source: Trip Generation Manual, 11th Edition



### TRIP GENERATION CALCULATIONS Proposed Use

Land Use: Campground/RV Park

Land Use Code: 416

Land Use Subcategory: All Sites

Setting/Location General Urban/Suburban

Variable: Occupied Campsites

Trip Type: Vehicle

Formula Type: Rate

Variable Quantity: 80

### **AM PEAK HOUR**

Trip Rate: 0.21

	Enter	Exit	Total
Directional Split	36%	64%	
Trip Ends	6	11	17

### PM PEAK HOUR

Trip Rate: 0.27

	Enter	Exit	Total
Directional Split	65%	35%	
Trip Ends	14	8	22

### WEEKDAY

Trip Rate: 0

	Enter	Exit	Total
Directional Split	50%	50%	
Trip Ends	NA	NA	NA

Source: Trip Generation Manual, 11th Edition

### **Matt Martin**

From: valarie anderson <archoval@gmail.com>
Sent: Thursday, February 8, 2024 11:55 AM

To: Matt Martin
Subject: Proposed RV park

Follow Up Flag: Follow up Flag Status: Flagged

### Hello Matt,

I live in Wildhorse Ridge, the subdivision near the end of Barclay Dr. I want to let you know that I strongly oppose the proposed RV park on the Conklin Guest House site. The traffic at the intersection of Locust and Barclay has increased in the last year, sometimes creating a traffic jam. Also, the noise level has increased. Please reconsider the approval. A B&B with cabins seems more appropriate for the area. Thank you.

\_\_

Valarie J. Anderson Author

www.valarieanderson.com



### **Matt Martin**

From: Jeremy Davis <jerdavis14@hotmail.com>
Sent: Thursday, February 8, 2024 9:36 AM

**To:** Matt Martin

**Subject:** Proposed property at Camp Polk/Locust

Follow Up Flag: Follow up Flag Status: Flagged

Mr Martin (City of Sisters),

I would like to email to voice my opposition to this proposed RV park on the camp Polk/Locust intersection and the zoning change that goes along with it.

My family of 6 lives close by and we are absolutely in opposition to putting an RV park in that area for many reasons including increased traffic, noise, and the fact that it will quickly become an unpleasant "eye sore" in the community (are they going to put giant block walls around this one like the one entering town too).

Jeremy Davis

Sent from my iPhone

### **Matt Martin**

From: Tess Morgridge <tessmorg@gmail.com>
Sent: Thursday, February 8, 2024 6:03 PM

To: Matt Martin

**Subject:** Conklin Guest House Proposed Tourist Commercial Zoning Change

Follow Up Flag: Follow up Flag Status: Flagged

Mr. Martin.

I am writing to ask you NOT to change the Tourist Commercial Zoning for the old Conklin Guest House at the corner of Barclay and Locust Ave. An RV park should not be a permitted use of this property for three reasons:

- 1. Traffic: The roundabout planned at Locust Ave. is intended to re-route traffic from East Cascade Ave. to East Barclay Drive and alleviate traffic from semis and through-travelers for the main part of town. By allowing an RV park at this property it would direct traffic down Locust creating greater congestion and a disincentive for semis and through-travellers to use the Locust Ave. route over the East Cascade route.
- 2. Limited Need for the Service: Sisters has RV parks one at the rodeo grounds and one at the Creekside campground, as well as the RV hookups at the Sisters Mobile Home Park. Combined with the campgrounds and camping in the national forest, there isn't much need for another RV park.
- 3. Economic Contribution: The economic contribution of an RV park is limited compared to that of another commercial enterprise, tourist accommodation (like an inn or hotel), or, better yet, affordable housing. The local employment opportunities are fewer and the use of city amenities (restaurants, grocery stores, etc.) are also comparatively more limited. Each of these alternatives would have their own impacts of traffic but could/would be addressed more thoughtfully and manifest differently than RV traffic.

The property in question is beautiful and well located, there is definitely a higher and better use for the property than an RV park.

Thank you and please do not hesitated to reach out for clarification or if there is a better forum for me to share these views again.

Tess Gardner (Sisters resident)

### **Matt Martin**

From: Cody Gardner <codygard4@gmail.com>
Sent: Thursday, February 8, 2024 8:42 PM

**To:** Craig Pfeiffer

**Cc:** Kendra Hamerly | GreenSavers; Carol Riede; Matt Martin; Terry Garrick; Ruth Schaefer;

Kent Wilson; Cathy Wilson; ColinLinda Lamb; Tyler Treharne; Craig Rullman; Wendy Rullman; JamesLisa Nicol; Andy Anderson; Valarie Anderson; DaveAnnemarie Crosier; Sherry Steele; Eric Steele; Chrissie Snyder; Jeff Snyder; MlkeKari Schneider; Mark May; Kristina May; Meg Anderson; Bill Anderson; Steve Erickson; Beverly McGillicuddy; Trudy Corrigan; Carol Carpenter; Robert Hamerly; JamesGladys Murray; Darryl Helen Zucker; Les and Gail Marty; Teresa Laursen; Stephanie Siebold; Ian Tomlinson; Noelle Fredland; Rick Fredland; Jeremy and Kim Davis; Bryce Dugan; Gregory Dugan; Ed Johnson; Doug and Ruthann Seely; Mangus Johnson; Sara@mission22.com; Jim and Marilyn Barnett;

Kevin and Diane Hodgson; Robert Riede; Cissy Pfeiffer; Tess Morgridge

**Subject:** Re: Proposed RV Park at Locust and Barclay- VOICE YOUR CONCERNS

**Attachments:** HOA letter to Sisters.docx

Follow Up Flag: Follow up Flag Status: Flagged

At the risk of spamming everyone, I did take a quick stab and writing up something more formal "on behalf of the HOA." Craig, if that was the intent of your email, I am behind it 100%. I offer the attachment in case that was not your intent.

I don't know what the steps are for approving a letter or who has the authority to send one, but if anyone wants to take this conversation offline with me please feel free to email me directly (tessmorg@gmail.com) or call (914-262-9792).

Best, Tess Gardner

On Thu, Feb 8, 2024 at 8:01 PM Craig Pfeiffer < <a href="mailto:craigdpfeiffer@gmail.com">craigdpfeiffer@gmail.com</a>> wrote: Mr. Matt Martin

City of Sisters

Dear Matt,

I am writing to express sincere concern in response to the speculation that the long-abandoned Conklin Property on Locust Street is being considered for an RV park.

If the speculation is true, you should expect significant opposition.

You will hear commentary associating complexity with traffic flows, community appearance, best use, etc.

I will not reiterate but I do agree.

I would like to expand the dialogue to revisiting the town's sustainable long-term goal to attract visitors and generate commercial engagement.

There is clear evidence already in town that such a facility is not an attractive real estate structure, the communty is further at risk with the owner's permissions or the ignoring of their tenants property care, and the non-complementary architecture.

This unappealing presence is most notable every day during the October-May storage period! (66% of the calendar year).

There is no commercial or property use benefit to an in-town RV park vs. 3-5 miles out of town; there definitely is a quality of life and competitive attractiveness cost.

I respectfully submit this credible insight as a resident overlooking the proposed property from the peak of McKinney Butte AND AS AN RV owner (!), owning a 40 foot Tiffin Allegro Bus, and having crossed Oregon to/from Long Island/NYC 4 times in the past 3 years.

We have stayed in 30+ communities and understand all of the relevant elements.

Please nip this community speculation and widely share the fact-based input!

I am readily available to constructively discuss and provide insight and perspectives.

Craig Pfeiffer 68929 Bay Place Sisters 631-328-4255

From: Kendra Hamerly | GreenSavers < kendra.hamerly@greensavers.com >

Sent: Thursday, February 8, 2024 11:59:17 AM

To: Carol Riede <criede@msn.com>

**Cc:** Terry Garrick <gmterry0o@gmail.com>; Ruth Schaefer <<u>ruths@ykwc.net</u>>; Kent Wilson <<u>Kent@noplacelikeit.com</u>>; Cathy Wilson <<u>KentCathy.Wilson@gmail.com</u>>; ColinLinda Lamb <<u>k7fm@teleport.com</u>>; Tyler Treharne

<<u>Treharne.Tyler@gmail.com</u>>; Craig Rullman <<u>craig@runningiron.com</u>>; Wendy Rullman <<u>wendy@runningiron.com</u>>;

JamesLisa Nicol < <a href="mailto:rmicol@earthlink.net">rmicol@earthlink.net</a>; Andy Anderson <a href="mailto:CaptMooney@live.com">CaptMooney@live.com</a>; Valarie Anderson <Archoval@gmail.com>; DaveAnnemarie Crosier <acrosier@me.com>; Sherry Steele <steelefly2@msn.com>; Eric Steele <steelefly@msn.com>; Chrissie Snyder <Endoftheroadranch16@gmail.com>; Jeff Snyder < <u>WildHorseRidge@yahoo.com</u>>; MlkeKari Schneider < <u>Karischneider15@outlook.com</u>>; Mark May <Mark.r.may@gmail.com>; Kristina May <Kristimay@gmail.com>; Meg Anderson <MegAndersonPDX@gmail.com>; Bill <mcgillicuddyb@yahoo.com>; Trudy Corrigan <TBcorrigan@comcast.net>; Carol Carpenter <jeepcarol95@gmail.com>; Robert Hamerly < robert.hamerly@greensavers.com >; JamesGladys Murray < murraywattersrealty@gmail.com >; Craig Cissy Pfeiffer <craigdpfeiffer@gmail.com>; Darryl Helen Zucker <hzucker@aol.com>; Les and Gail Marty <samkram101@q.com>; Teresa Laursen <Tlaurs@yahoo.com>; Stephanie Siebold <Stefsiebold@gmail.com>; Ian Tomlinson <ianmtomlinson@gmail.com>; Cody Gardner <codygard4@gmail.com>; Noelle Fredland <noellefredland@gmail.com>; Rick Fredland <Rickfredland@gmail.com>; Jeremy and Kim Davis <Davis331@live.com>; <ekjohn61@aol.com>; Doug and Ruthann Seely <investseely@yahoo.com>; Mangus Johnson <Mangus@mission22.com>; Sara@mission22.com <sara@mission22.com>; Jim and Marilyn Barnett <Jbarnett@alaskan.com>; Kevin and Diane Hodgson <hodgson@u.washington.edu>; Robert Riede <riedebob@gmail.com>

Subject: Proposed RV Park at Locust and Barclay- VOICE YOUR CONCERNS

Dear Wildhorse Ridge Neighbors,

I am writing to you today to make you aware of a new development that could occur on the corner of Barclay and Locust Ave at the old <u>Conklin Guest House</u>.

Currently the Planning Commission has been asked to review and possibly tweak the current Tourist Commercial Zoning on that site to include an RV Park. This would not require a zone change but just amendment to the current zone language to include this use.

I am voicing my concerns to you all in hopes that you can speak up and contact the City Planner to <u>NOT ALLOW an RV Park</u> to be developed at this site. If the zoning language does change and they allow an RV park with restricted 30-day or less occupancy, the enforcement of length of stay becomes tricky. We have all seen the condition of the Sisters RV Park along Highway 20 across from Five Pine. I think we can all agree that we would not want to drive by something similar every day.

If you feel there is a better use for this property please email, or call Matt Martin <u>IMMEDIATELY!</u> Public comments will be included in the Planning commission's review before it is put to a vote by the City Council.

Matt Martin Planner City of Sisters 541-323-5208 mmartin@ci.sisters.or.us

https://www.nuggetnews.com/story/2024/02/07/news/historic-conklin-guest-house-may-have-a-future/36094.html

Sincerely, Kendra Hamerly Your Neighbor on Chestnut Drive

On Mon, Jun 19, 2023 at 9:33 PM Carol Riede < <a href="mailto:criede@msn.com">criede@msn.com</a>> wrote:


Dear HOA Members,

Attached is the agenda for the 2023 Indian Ridge HOA meeting on June 24, 2023 starting at 11:00am. To be held at the home of Jeremy and KIm Davis, 68880 Chestnut Drive Sisters, Lot 27. Look forward to seeing you all there.

Bob Riede, President

--

Kendra Hamerly



CELL: <u>858.922.7335</u> | MAIN: <u>541.330.8767</u> 2018 ENERGY STAR® Contractor of the Year

How did we do?



February 9, 2024

Delivered via email to: mmartin@ci.sisters.or.us

Mr. Martin,

The Wild Horse Ridge Homeowner's Association (HOA) is writing to request that the City NOT change the Tourist Commercial Zoning for the property located at 69013 Camp Polk Rd (the Conklin Guest House) to accommodate the proposed RV park. An RV park should NOT be a permitted use of this property for the following reasons:

- 1. Traffic: The roundabout planned at Locust Ave. is intended to re-route traffic from East Cascade Ave. to East Barclay Drive and alleviate traffic from semi-trucks and through-travelers from the main part of town. Allowing an RV park at this property would direct a greater stream of traffic down Locust Ave. creating more congestion, exacerbating impacts on locals and serving as a disincentive for semi-trucks and through-travelers to use the Locust Ave. route over the East Cascade route. The RV park could then, in part, counter the effectiveness of a what is anticipated to be a long and expensive transportation project.
- 2. Limited Need for the Service: Sisters has RV parks one at the rodeo grounds and one at the Creekside campground, as well as the RV hookups at the Sisters Mobile Home Park. Combined with the campgrounds and camping in the national forest, there isn't much need for another RV park.
- 3. Economic Contribution: The economic contribution of an RV park is limited compared to that of another commercial enterprise, tourist accommodation (like an inn or hotel), affordable housing development, among others. The local employment opportunities resulting from an RV park are fewer and the use of city amenities (restaurants, grocery stores, etc.) are also comparatively more limited.
- 4. Poor Siting: The current property, although in disrepair, is a beautiful piece of land with an amazing view located close to downtown. It is also located in a growing commercial and residential neighborhood that is both walkable and bikeable. An RV park would undervalue the worth of the property to the community and could impact the safety, approachability and vibrancy of the surrounding businesses and homes.

There is definitely a higher and better use for the property in question than an RV park and the City should recognize this by not permitting the zoning change required to site an RV park there.

Thank you for your time,

Residents of the Wild Horse Ridge HOA

### **Matt Martin**

From: Scott Hallenberg <scott.hall.images@gmail.com>

Sent: Thursday, February 8, 2024 1:53 PM

To: Matt Martin

**Subject:** Better Landuse for Conklin Guest House Property

Follow Up Flag: Follow up Flag Status: Flagged

Hi Matt,

I want to suggest a better and super creative land use option for the Conklin Guest House property. Sisters does not need any more short term housing or RV Parks! until we see the houselessness situation improve. We DO need long term affordable housing solutions! This is a perfect opportunity.

Perhaps this developer or ones like them would consider developing and operating a tiny home neighborhood or something with cottages or cabins? Tiny Homes have more robust year around build quality, and cute and attractive and fit the craftsman and artsy vibe of Sisters. They are quite affordable and if in a small development with services similar to an RV park (e.g. laundry, bathroom showers, power, septic, common area and trash services) they can provide high quality of life and may cater to the town's workforce as well. These should have long term lease options. They would be much more attractive than any RV Park even brand new RVs while being much more livable.

Traffic would be improved dramatically. With an RV park there would be several large rigs mixing daily in what will already be a challenging intersection after the roundabouts go in. With a Tiny Home Neighborhood, moving will occur on a longer term basis aligned with the lease periods.

I'm suggesting leasing instead of owning as this would be more experimental in nature, but it is possible there could be an ownership / HOA solution that could pencil better with long term viability. I envision that some businesses or locals may want to invest in these tiny homes, cabins and cottages and then renting them to their employees for reliable workforce housing solutions.

Please explore any and all longer term workforce / affordable housing solutions before greenlighting short term tourist oriented housing.

Thank you for your consideration.

Best, Scott Hallenberg 15651 National Forest Ln, Sisters, OR 97759 Mobile: (801) 641-3495

### **Matt Martin**

From: Linda Lamb lindalamb@teleport.com>
Sent: Thursday, February 8, 2024 1:30 PM

To: Matt Martin Subject: RV park

Follow Up Flag: Follow up Flag Status: Flagged

Mr. Martin, Colin and I are home owners in the Wild Horse Ridge development off of Barclay and Chestnut Place. We have heard about the proposed RV park off of Locust and Barclay. We would like to voice our concern over the use of this property for such a project. Not only will there be an increase of traffic to that area and with the new roundabout coming I would assume more traffic using the Barclay bypass we do not feel this is a very good idea! Also an increase of short term visitors bringing more crime and people moving in and out of the area. With the increase of homes along Barclay already with the Woodlands project this would just add to the traffic in the area. We both strongly object to this project! Colin and Linda Lamb

### **Matt Martin**

From: Craig Pfeiffer <craigdpfeiffer@gmail.com>
Sent: Thursday, February 8, 2024 8:01 PM

**To:** Kendra Hamerly GreenSavers; Carol Riede; Matt Martin

Cc: Terry Garrick; Ruth Schaefer; Kent Wilson; Cathy Wilson; ColinLinda Lamb; Tyler

Treharne; Craig Rullman; Wendy Rullman; JamesLisa Nicol; Andy Anderson; Valarie Anderson; DaveAnnemarie Crosier; Sherry Steele; Eric Steele; Chrissie Snyder; Jeff Snyder; MlkeKari Schneider; Mark May; Kristina May; Meg Anderson; Bill Anderson; Steve Erickson; Beverly McGillicuddy; Trudy Corrigan; Carol Carpenter; Robert Hamerly; JamesGladys Murray; Darryl Helen Zucker; Les and Gail Marty; Teresa Laursen; Stephanie Siebold; Ian Tomlinson; Cody Gardner; Noelle Fredland; Rick Fredland; Jeremy and Kim Davis; Bryce Dugan; Gregory Dugan; Ed Johnson; Doug and Ruthann Seely; Mangus Johnson; Sara@mission22.com; Jim and Marilyn Barnett; Kevin and Diane Hodgson;

Robert Riede; Cissy Pfeiffer

**Subject:** Re: Proposed RV Park at Locust and Barclay- VOICE YOUR CONCERNS

Follow Up Flag: Follow up Flag Status: Flagged

Mr. Matt Martin City of Sisters

Dear Matt,

I am writing to express sincere concern in response to the speculation that the long-abandoned Conklin Property on Locust Street is being considered for an RV park.

If the speculation is true, you should expect significant opposition.

You will hear commentary associating complexity with traffic flows, community appearance, best use, etc.

I will not reiterate but I do agree.

I would like to expand the dialogue to revisiting the town's sustainable long-term goal to attract visitors and generate commercial engagement.

There is clear evidence already in town that such a facility is not an attractive real estate structure, the communty is further at risk with the owner's permissions or the ignoring of their tenants property care, and the non-complementary architecture.

This unappealing presence is most notable every day during the October-May storage period! (66% of the calendar year).

There is no commercial or property use benefit to an in-town RV park vs. 3-5 miles out of town; there definitely is a quality of life and competitive attractiveness cost.

I respectfully submit this credible insight as a resident overlooking the proposed property from the peak of McKinney Butte AND AS AN RV owner (!), owning a 40 foot Tiffin Allegro Bus, and having crossed Oregon to/from Long Island/NYC 4 times in the past 3 years.

We have stayed in 30+ communities and understand all of the relevant elements.

Please nip this community speculation and widely share the fact-based input!

I am readily available to constructively discuss and provide insight and perspectives.

Craig Pfeiffer 68929 Bay Place Sisters 631-328-4255

From: Kendra Hamerly | GreenSavers < kendra.hamerly@greensavers.com>

Sent: Thursday, February 8, 2024 11:59:17 AM

To: Carol Riede <criede@msn.com>

Cc: Terry Garrick <gmterry0o@gmail.com>; Ruth Schaefer <ruths@ykwc.net>; Kent Wilson <Kent@noplacelikeit.com>; Cathy Wilson <KentCathy.Wilson@gmail.com>; ColinLinda Lamb <k7fm@teleport.com>; Tyler Treharne <Treharne.Tyler@gmail.com>; Craig Rullman <craig@runningiron.com>; Wendy Rullman <wendy@runningiron.com>; JamesLisa Nicol jrnicol@earthlink.net; Andy Anderson <CaptMooney@live.com</pre>; Valarie Anderson <Archoval@gmail.com>; DaveAnnemarie Crosier <acrosier@me.com>; Sherry Steele <steelefly2@msn.com>; Eric Steele <steelefly@msn.com>; Chrissie Snyder <Endoftheroadranch16@gmail.com>; Jeff Snyder <WildHorseRidge@yahoo.com>; MIkeKari Schneider <Karischneider15@outlook.com>; Mark May <Mark.r.may@gmail.com>; Kristina May <Kristimay@gmail.com>; Meg Anderson <MegAndersonPDX@gmail.com>; Bill Anderson <br/>
<br/>
Anderson <br/>
<br/>
Serickson <br/>
Serickson 50@gmail.com>; Beverly McGillicuddy <mcgillicuddyb@yahoo.com>; Trudy Corrigan <TBcorrigan@comcast.net>; Carol Carpenter <jeepcarol95@gmail.com>; Robert Hamerly <robert.hamerly@greensavers.com>; JamesGladys Murray <murraywattersrealty@gmail.com>; Craig Cissy Pfeiffer <craigdpfeiffer@gmail.com>; Darryl Helen Zucker <hzucker@aol.com>; Les and Gail Marty <samkram101@q.com>; Teresa Laursen <Tlaurs@yahoo.com>; Stephanie Siebold <Stefsiebold@gmail.com>; Ian Tomlinson <ianmtomlinson@gmail.com>; Cody Gardner <codygard4@gmail.com>; Noelle Fredland <noellefredland@gmail.com>; Rick Fredland <Rickfredland@gmail.com>; Jeremy and Kim Davis <Davis331@live.com>; Bryce Dugan <br/>
<br/>
Strycedugan1@gmail.com>; Gregory Dugan <gregorydugan@sbcglobal.net>; Ed Johnson <ekjohn61@aol.com>; Doug and Ruthann Seely <investseely@yahoo.com>; Mangus Johnson

<Mangus@mission22.com>; Sara@mission22.com <sara@mission22.com>; Jim and Marilyn Barnett
<Jbarnett@alaskan.com>; Kevin and Diane Hodgson <hodgson@u.washington.edu>; Robert Riede
<ri><riedebob@gmail.com>

Subject: Proposed RV Park at Locust and Barclay- VOICE YOUR CONCERNS

Dear Wildhorse Ridge Neighbors,

I am writing to you today to make you aware of a new development that could occur on the corner of Barclay and Locust Ave at the old Conklin Guest House.

Currently the Planning Commission has been asked to review and possibly tweak the current Tourist Commercial Zoning on that site to include an RV Park. This would not require a zone change but just amendment to the current zone language to include this use.

I am voicing my concerns to you all in hopes that you can speak up and contact the City Planner to **NOT ALLOW an RV Park** to be developed at this site. If the zoning language does change and they allow an RV park with restricted 30-day or less occupancy, the enforcement of length of stay becomes tricky. We have all seen the condition of the Sisters RV Park along Highway 20 across from Five Pine. I think we can all agree that we would not want to drive by something similar every day.

If you feel there is a better use for this property please email, or call Matt Martin <u>IMMEDIATELY!</u> Public comments will be included in the Planning commission's review before it is put to a vote by the City Council.

Matt Martin Planner City of Sisters 541-323-5208 mmartin@ci.sisters.or.us

https://www.nuggetnews.com/story/2024/02/07/news/historic-conklin-guest-house-may-have-a-future/36094.html

Sincerely, Kendra Hamerly Your Neighbor on Chestnut Drive

On Mon, Jun 19, 2023 at 9:33 PM Carol Riede < <a href="mailto:criede@msn.com">criede@msn.com</a>> wrote:

Dear HOA Members,

Attached is the agenda for the 2023 Indian Ridge HOA meeting on June 24, 2023 starting at 11:00am. To be held at the home of Jeremy and KIm Davis, 68880 Chestnut Drive Sisters, Lot 27. Look forward to seeing you all there.

Bob Riede, President

\_\_

---

### Kendra Hamerly Community Outreach



CELL: <u>858.922.7335</u> | MAIN: <u>541.330.8767</u> 2018 ENERGY STAR® Contractor of the Year

### How did we do?



### **Matt Martin**

From: Robert Riede <riedebob@gmail.com>
Sent: Thursday, February 8, 2024 10:05 PM

**To:** Cody Gardner

Craig Pfeiffer; Kendra Hamerly | GreenSavers; Carol Riede; Matt Martin; Terry Garrick;

Ruth Schaefer; Kent Wilson; Cathy Wilson; ColinLinda Lamb; Tyler Treharne; Craig Rullman; Wendy Rullman; JamesLisa Nicol; Andy Anderson; Valarie Anderson;

DaveAnnemarie Crosier; Sherry Steele; Eric Steele; Chrissie Snyder; Jeff Snyder; MlkeKari Schneider; Mark May; Kristina May; Meg Anderson; Bill Anderson; Steve Erickson; Beverly McGillicuddy; Trudy Corrigan; Carol Carpenter; Robert Hamerly; JamesGladys Murray; Darryl Helen Zucker; Les and Gail Marty; Teresa Laursen; Stephanie Siebold; Ian Tomlinson; Noelle Fredland; Rick Fredland; Jeremy and Kim Davis; Bryce Dugan; Gregory Dugan; Ed Johnson; Doug and Ruthann Seely; Mangus Johnson; Sara@mission22.com; Jim and Marilyn Barnett; Kevin and Diane Hodgson; Cissy Pfeiffer; Tess Morgridge

**Subject:** Re: Proposed RV Park at Locust and Barclay- VOICE YOUR CONCERNS

**Attachments:** HOA letter to Sisters.docx

Follow Up Flag: Follow up Flag Status: Flagged

I agree with the suggestion the HOA as well as each of us individually send out a letter to the City Planner voicing our ardent objections to this possible change to the current zoning laws. I think Tess has done a superb job in composing a proposed letter for the HOA and only ask that any member with suggested additions to the letter send an email to Tess, Robert Hamerly, Mark May, Kim Davis and Ed Johnson with the proposed additions. Also, once we have a final letter, I request each of the Board members email me with your vote so we have a record of the Board action. We need to do all this promptly so we can get the letter out before the Planning meeting. Thank you all for your concern and participation in responding to this critical matter. Bob Riede, HOA President

Sent from my iPhone

On Feb 8, 2024, at 8:42 PM, Cody Gardner < codygard4@gmail.com > wrote:

At the risk of spamming everyone, I did take a quick stab and writing up something more formal "on behalf of the HOA." Craig, if that was the intent of your email, I am behind it 100%. I offer the attachment in case that was not your intent.

I don't know what the steps are for approving a letter or who has the authority to send one, but if anyone wants to take this conversation offline with me please feel free to email me directly (tessmorg@gmail.com) or call (914-262-9792).

Best,

Tess Gardner

On Thu, Feb 8, 2024 at 8:01 PM Craig Pfeiffer < <a href="mailto:craigdpfeiffer@gmail.com">craigdpfeiffer@gmail.com</a>> wrote:

Mr. Matt Martin City of Sisters

Dear Matt,

I am writing to express sincere concern in response to the speculation that the longabandoned Conklin Property on Locust Street is being considered for an RV park.

If the speculation is true, you should expect significant opposition.

You will hear commentary associating complexity with traffic flows, community appearance, best use, etc.

I will not reiterate but I do agree.

I would like to expand the dialogue to revisiting the town's sustainable long-term goal to attract visitors and generate commercial engagement.

There is clear evidence already in town that such a facility is not an attractive real estate structure, the community is further at risk with the owner's permissions or the ignoring of their tenants property care, and the non-complementary architecture.

This unappealing presence is most notable every day during the October-May storage period! (66% of the calendar year).

There is no commercial or property use benefit to an in-town RV park vs. 3-5 miles out of town; there definitely is a quality of life and competitive attractiveness cost.

I respectfully submit this credible insight as a resident overlooking the proposed property from the peak of McKinney Butte AND AS AN RV owner (!), owning a 40 foot Tiffin Allegro Bus, and having crossed Oregon to/from Long Island/NYC 4 times in the past 3 years.

We have stayed in 30+ communities and understand all of the relevant elements.

Please nip this community speculation and widely share the fact-based input!

I am readily available to constructively discuss and provide insight and perspectives.

Craig Pfeiffer 68929 Bay Place Sisters 631-328-4255

From: Kendra Hamerly | GreenSavers < kendra.hamerly@greensavers.com>

Sent: Thursday, February 8, 2024 11:59:17 AM

To: Carol Riede < criede@msn.com>

**Cc:** Terry Garrick <<u>gmterry0o@gmail.com</u>>; Ruth Schaefer <<u>ruths@ykwc.net</u>>; Kent Wilson

<Kent@noplacelikeit.com>; Cathy Wilson <KentCathy.Wilson@gmail.com>; ColinLinda Lamb

<k7fm@teleport.com>; Tyler Treharne <Treharne.Tyler@gmail.com>; Craig Rullman

<craig@runningiron.com>; Wendy Rullman <wendy@runningiron.com>; JamesLisa Nicol

<<u>irnicol@earthlink.net</u>>; Andy Anderson <<u>CaptMooney@live.com</u>>; Valarie Anderson

<archoval@gmail.com>; DaveAnnemarie Crosier <acrosier@me.com>; Sherry Steele

<steelefly2@msn.com>; Eric Steele <steelefly@msn.com>; Chrissie Snyder

<Endoftheroadranch16@gmail.com>; Jeff Snyder <WildHorseRidge@yahoo.com>; MIkeKari Schneider

<Karischneider15@outlook.com>; Mark May <Mark.r.may@gmail.com>; Kristina May

<Kristimay@gmail.com>; Meg Anderson < MegAndersonPDX@gmail.com>; Bill Anderson

<billdanderson74@gmail.com>; Steve Erickson <serickson50@gmail.com>; Beverly McGillicuddy

<mcgillicuddyb@yahoo.com>; Trudy Corrigan <TBcorrigan@comcast.net>; Carol Carpenter

<jeepcarol95@gmail.com>; Robert Hamerly <<u>robert.hamerly@greensavers.com</u>>; JamesGladys Murray

<murraywattersrealty@gmail.com>; Craig Cissy Pfeiffer <craigdpfeiffer@gmail.com>; Darryl Helen

Zucker <hzucker@aol.com>; Les and Gail Marty <samkram101@g.com>; Teresa Laursen

<<u>Tlaurs@yahoo.com</u>>; Stephanie Siebold <<u>Stefsiebold@gmail.com</u>>; Ian Tomlinson

<ianmtomlinson@gmail.com>; Cody Gardner <codygard4@gmail.com>; Noelle Fredland

<noellefredland@gmail.com>; Rick Fredland <Rickfredland@gmail.com>; Jeremy and Kim Davis

<Davis331@live.com>; Bryce Dugan <brycedugan1@gmail.com>; Gregory Dugan

<gregorydugan@sbcglobal.net>; Ed Johnson <ekjohn61@aol.com>; Doug and Ruthann Seely

<investseely@yahoo.com>; Mangus Johnson <Mangus@mission22.com>; Sara@mission22.com

<sara@mission22.com>; Jim and Marilyn Barnett <Jbarnett@alaskan.com>; Kevin and Diane Hodgson

<hodgson@u.washington.edu>; Robert Riede <riedebob@gmail.com>

**Subject:** Proposed RV Park at Locust and Barclay- VOICE YOUR CONCERNS

### Dear Wildhorse Ridge Neighbors,

I am writing to you today to make you aware of a new development that could occur on the corner of Barclay and Locust Ave at the old <u>Conklin Guest House</u>.

Currently the Planning Commission has been asked to review and possibly tweak the current Tourist Commercial Zoning on that site to include an RV Park. This would not require a zone change but just amendment to the current zone language to include this use.

I am voicing my concerns to you all in hopes that you can speak up and contact the City Planner to <u>NOT ALLOW an RV Park</u> to be developed at this site. If the zoning language does change and they allow an RV park with restricted 30-day or less

occupancy, the enforcement of length of stay becomes tricky. We have all seen the condition of the Sisters RV Park along Highway 20 across from Five Pine. I think we can all agree that we would not want to drive by something similar every day.

If you feel there is a better use for this property please email, or call Matt Martin <a href="MMEDIATELY!">IMMEDIATELY!</a> Public comments will be included in the Planning commission's review before it is put to a vote by the City Council.

Matt Martin Planner City of Sisters 541-323-5208 mmartin@ci.sisters.or.us

https://www.nuggetnews.com/story/2024/02/07/news/historic-conklin-guest-house-may-have-a-future/36094.html

Sincerely,
Kendra Hamerly
Your Neighbor on Chestnut Drive

On Mon, Jun 19, 2023 at 9:33 PM Carol Riede < criede@msn.com > wrote:

Dear HOA Members,

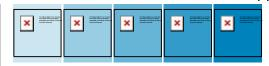
Attached is the agenda for the 2023 Indian Ridge HOA meeting on June 24, 2023 starting at 11:00am. To be held at the home of Jeremy and KIm Davis, 68880 Chestnut Drive Sisters, Lot 27. Look forward to seeing you all there.

Bob Riede, President

Kendra Hamerly
Community Outreach

CELL: 858.922.7335 | MAIN: 541.330.8767 2018 ENERGY STAR® Contractor of the Year

How did we do?



February 9, 2024

Delivered via email to: mmartin@ci.sisters.or.us

Mr. Martin,

The Wild Horse Ridge Homeowner's Association (HOA) is writing to request that the City NOT change the Tourist Commercial Zoning for the property located at 69013 Camp Polk Rd (the Conklin Guest House) to accommodate the proposed RV park. An RV park should NOT be a permitted use of this property for the following reasons:

- 1. Traffic: The roundabout planned at Locust Ave. is intended to re-route traffic from East Cascade Ave. to East Barclay Drive and alleviate traffic from semi-trucks and through-travelers from the main part of town. Allowing an RV park at this property would direct a greater stream of traffic down Locust Ave. creating more congestion, exacerbating impacts on locals and serving as a disincentive for semi-trucks and through-travelers to use the Locust Ave. route over the East Cascade route. The RV park could then, in part, counter the effectiveness of a what is anticipated to be a long and expensive transportation project.
- 2. Limited Need for the Service: Sisters has RV parks one at the rodeo grounds and one at the Creekside campground, as well as the RV hookups at the Sisters Mobile Home Park. Combined with the campgrounds and camping in the national forest, there isn't much need for another RV park.
- 3. Economic Contribution: The economic contribution of an RV park is limited compared to that of another commercial enterprise, tourist accommodation (like an inn or hotel), affordable housing development, among others. The local employment opportunities resulting from an RV park are fewer and the use of city amenities (restaurants, grocery stores, etc.) are also comparatively more limited.
- 4. Poor Siting: The current property, although in disrepair, is a beautiful piece of land with an amazing view located close to downtown. It is also located in a growing commercial and residential neighborhood that is both walkable and bikeable. An RV park would undervalue the worth of the property to the community and could impact the safety, approachability and vibrancy of the surrounding businesses and homes.

There is definitely a higher and better use for the property in question than an RV park and the City should recognize this by not permitting the zoning change required to site an RV park there.

Thank you for your time,

Residents of the Wild Horse Ridge HOA

#### **Matt Martin**

From: Craig Rullman <craig@runningiron.com>
Sent: Thursday, February 8, 2024 2:20 PM

To: Matt Martin

**Subject:** Opposition to RV Park

Follow Up Flag: Follow up Flag Status: Flagged

Mr. Martin

We are writing to express steadfast opposition to any change in zoning that would allow an RV parking facility at Barclay and Locust Drive. Surely the City of Sisters can imagine a higher use for that property than a shabby campground for tourists. A decision in favor of this development will undoubtedly impact property values of surrounding homes, such as ours, and will likely create significant public safety impacts.

The proposed development, an eyesore at best, and a haven for transients and drug addicts at worst, represents the functional entrance to our community. Therefore, we are in steadfast opposition to any proposal that would allow for, encourage, or further this development in any way, and will work vigorously with our neighbors to see it buried.

Craig & Wendy Rullman

69128 Bay Drive Sisters

#### **Matt Martin**

From: Chrissy Snyder <endoftheroadranch16@gmail.com>

Sent: Thursday, February 8, 2024 10:18 AM

To: Matt Martin

**Subject:** Proposed RV park at Barclay & Locust

Follow Up Flag: Follow up Flag Status: Flagged

Dear Matt;

I respond to the RV park proposal with a big NO.

There are several reasons this proposal is a disaster. There are no emergency services here. We are setting up failure by continuing to bring in more dwellings, cars, people.

An RV park is a horrid idea. I will be glad to see this NOT take place.

Sincerely, Christine Snyder

Chris 👺

#### **Matt Martin**

From: Luisa Stevens <luisajstevens@gmail.com>
Sent: Thursday, February 8, 2024 11:06 PM

To: Matt Martin
Subject: Proposed RV park

Follow Up Flag: Follow up Flag Status: Flagged

Matt,

It has come to our attention through the Nugget article that there is a proposed RV park at the site of the former historic Conklin house. My family is concerned that this proposed RV park will adversely affect traffic, increase noise, and lower the value of our homes.

We live off Camp Polk Road and are concerned about the location of this proposed RV park at Barclay and Locust. With the current redirection of traffic from the incoming roundabout on Locust, we will already have an increase in traffic of folks diverting around the center of E. Cascade Avenue. The proposed RV park will only add to the issues of vehicles entering into and out of the road. We are full time residents in Sisters and drive this road daily to pick up our mail, as do many others in town.

In addition, the proposed RV park does not meet a need in our community, and does not meet our city code as Tourist Commercial zoning. We already have at least two available RV parks in Sisters, as well as an extra one in Camp Sherman.

I strongly request that the city does not change the city code to appease developers. This will have a decidedly negative impact on those who live on Locust and Camp Polk road, as well as others traveling on these roads.

Thank you for your time and oversight in this process,

Regards,

Luisa Gallagher-Stevens and Tom Stevens

#### **Matt Martin**

From: Kendra Hamerly | GreenSavers < kendra.hamerly@greensavers.com>

**Sent:** Friday, February 9, 2024 9:40 AM

To: Matt Martin

**Subject:** Objection to Proposed RV Park at Old Conklin Guest House

Follow Up Flag: Follow up Flag Status: Flagged

Hello Mr. Martin,

I am writing to you, the Planning Commission and the City Council of Sisters to voice my concerns for the proposed RV Park on the Old Conklin Guest House site.

I am opposed to this type of development. I am opposed to changing the current zoning language to include RV Parks at this location. The following points highlight my opposition;

- 1. Traffic Patterns and Current Road configuration. The proposed development shows the entrance to the RV Park on Camp Polk Road. Will it be feasible for a large 40'+ RV to turn into this campground without stopping oncoming traffic? There currently are NO Sidewalks on either side of Camp Polk Road until the Barclay Dr. turn off. To have giant motorhomes on this part of the road with people walking and children riding their bikes is a recipe for a disaster. My children ride their bikes to town riding right past this location.
- <u>2. Long term residents at the Park</u> We all know that tourism is seasonal in our town and most of the revenue comes from 3 weekends (Rodeo, Quilt Show and Folk Festival). How will the owners keep their park occupied in the slow season? I am very concerned that this will turn into a quasi-residential development with long term residents. If this park is allowed to be developed I would hope the council would limit all stays to **30 days or less and restrict permanent type** improvements be made to any RV's, like insulation skirting, large propane tanks, small sheds, multiple parked vehicles, etc. I hope they would also limit any consecutive for any visitor.
- 3. Is there truly demand for RV Spaces? Is there really a need for another RV Park in this town, especially 3 within a 3 mile radius of each other? The vacation rental and hotel market's vacancy rate has been extremely high and the demand for another RV park is just not there. I would hope that the council will do their due diligence and see if there is truly <u>year round demand</u> for another park using historical and current occupancy levels to help paint a realistic picture of the current and future demand.
- <u>4. Serving the people who actually live and work in Sisters</u>. I do not feel that this use will serve the people of Sisters. An RV Park provides very little jobs and direct benefits, or amenities to the citizens who live and work in Sisters.
- <u>5. Light Pollution</u> What is the lighting plan for this development? As a resident of Wild Horse Ridge on McKinney Butte it will be very unsightly to have a huge lighted area.
- <u>6. Wildlife Corridor There are many deer that frequent the fields on the Southeast side of Locust and frequently cross right at the proposed development's entrance. Huge RV's constantly pulling in and out of this site will most definitely increase deer kill collisions along Locust.</u>

I truly hope the City Planners, Planning Commission and City Council consider what is best for the community of Sisters and not just cater to tourists. As this town continues to grow we need to be focused on the long term vision and goals for our citizens who live and work here. Our economy is changing and tourism was once the driver, <u>but a livable year round family orientated</u> <u>community is what we are becoming.</u> Just look at the growth and demand for our housing stock and our increased enrollment in our schools. We need to do what is best for our residents and provide more services and spaces for people to <u>own and operate business to serve our community.</u>

I thank you for your time.

Sincerely, Kendra Hamerly Resident of Sisters

--

---Kendi

Kendra Hamerly Community Outreach



CELL: <u>858.922.7335</u> | MAIN: <u>541.330.8767</u> 2018 ENERGY STAR® Contractor of the Year

How did we do?



#### **Matt Martin**

**From:** Craig Pfeiffer <craigdpfeiffer@gmail.com>

**Sent:** Friday, February 9, 2024 5:01 AM **To:** Robert Riede; Cody Gardner

**Cc:** Kendra Hamerly | GreenSavers; Carol Riede; Matt Martin; Terry Garrick; Ruth Schaefer;

Kent Wilson; Cathy Wilson; ColinLinda Lamb; Tyler Treharne; Craig Rullman; Wendy Rullman; JamesLisa Nicol; Andy Anderson; Valarie Anderson; DaveAnnemarie Crosier; Sherry Steele; Eric Steele; Chrissie Snyder; Jeff Snyder; MlkeKari Schneider; Mark May; Kristina May; Meg Anderson; Bill Anderson; Steve Erickson; Beverly McGillicuddy; Trudy Corrigan; Carol Carpenter; Robert Hamerly; JamesGladys Murray; Darryl Helen Zucker; Les and Gail Marty; Teresa Laursen; Stephanie Siebold; Ian Tomlinson; Noelle Fredland; Rick Fredland; Jeremy and Kim Davis; Bryce Dugan; Gregory Dugan; Ed Johnson; Doug and Ruthann Seely; Mangus Johnson; Sara@mission22.com; Jim and Marilyn Barnett;

Kevin and Diane Hodgson; Cissy Pfeiffer; Tess Morgridge

**Subject:** Re: Proposed RV Park at Locust and Barclay- VOICE YOUR CONCERNS

Follow Up Flag: Follow up Flag Status: Flagged

There is room and need for both letters!

My letter was intended to be my voice AND be content to supplement or incorporate in a HOA letter. (I agree with the process of inclusion and approval Bob described to proceed with the HOA letter)

Thanks, Craig

From: Robert Riede <riedebob@gmail.com>

Sent: Friday, February 9, 2024 1:05 AM

To: Cody Gardner < codygard4@gmail.com>

**Cc:** Craig Pfeiffer <craigdpfeiffer@gmail.com>; Kendra Hamerly | GreenSavers

<kendra.hamerly@greensavers.com>; Carol Riede <CRiede@msn.com>; Matt Martin

<mmartin@ci.sisters.or.us>; Terry Garrick <gmterry0o@gmail.com>; Ruth Schaefer <ruths@ykwc.net>; Kent

Wilson <kent@noplacelikeit.com>; Cathy Wilson <kentcathy.wilson@gmail.com>; ColinLinda Lamb

<k7fm@teleport.com>; Tyler Treharne <treharne.tyler@gmail.com>; Craig Rullman <craig@runningiron.com>;

Wendy Rullman <wendy@runningiron.com>; JamesLisa Nicol <irnicol@earthlink.net>; Andy Anderson

<captmooney@live.com>; Valarie Anderson <archoval@gmail.com>; DaveAnnemarie Crosier

<acrosier@me.com>; Sherry Steele <steelefly2@msn.com>; Eric Steele <steelefly@msn.com>; Chrissie Snyder

<Endoftheroadranch16@gmail.com>; Jeff Snyder <WildHorseRidge@yahoo.com>; MIkeKari Schneider

<Karischneider15@outlook.com>; Mark May <mark.r.may@gmail.com>; Kristina May

<kristimay@gmail.com>; Meg Anderson <megandersonpdx@gmail.com>; Bill Anderson

<br/><billdanderson74@gmail.com>; Steve Erickson <serickson50@gmail.com>; Beverly McGillicuddy

<mcgillicuddyb@yahoo.com>; Trudy Corrigan <tbcorrigan@comcast.net>; Carol Carpenter

<jeepcarol95@gmail.com>; Robert Hamerly <robert.hamerly@greensavers.com>; JamesGladys Murray

<murraywattersrealty@gmail.com>; Darryl Helen Zucker <hzucker@aol.com>; Les and Gail Marty

<samkram101@q.com>; Teresa Laursen <tlaurs@yahoo.com>; Stephanie Siebold <stefsiebold@gmail.com>;

lan Tomlinson <ianmtomlinson@gmail.com>; Noelle Fredland <noellefredland@gmail.com>; Rick Fredland

<rickfredland@gmail.com>; Jeremy and Kim Davis <davis331@live.com>; Bryce Dugan

<brycedugan1@gmail.com>; Gregory Dugan <gregorydugan@sbcglobal.net>; Ed Johnson
<ekjohn61@aol.com>; Doug and Ruthann Seely <investseely@yahoo.com>; Mangus Johnson
<mangus@mission22.com>; Sara@mission22.com <Sara@mission22.com>; Jim and Marilyn Barnett
<jbarnett@alaskan.com>; Kevin and Diane Hodgson <hodgson@u.washington.edu>; Cissy Pfeiffer
<cismom1@gmail.com>; Tess Morgridge <tessmorg@gmail.com>

Subject: Re: Proposed RV Park at Locust and Barclay- VOICE YOUR CONCERNS

I agree with the suggestion the HOA as well as each of us individually send out a letter to the City Planner voicing our ardent objections to this possible change to the current zoning laws. I think Tess has done a superb job in composing a proposed letter for the HOA and only ask that any member with suggested additions to the letter send an email to Tess, Robert Hamerly, Mark May, Kim Davis and Ed Johnson with the proposed additions. Also, once we have a final letter, I request each of the Board members email me with your vote so we have a record of the Board action. We need to do all this promptly so we can get the letter out before the Planning meeting. Thank you all for your concern and participation in responding to this critical matter. Bob Riede, HOA President

Sent from my iPhone

On Feb 8, 2024, at 8:42 PM, Cody Gardner < codygard4@gmail.com > wrote:

At the risk of spamming everyone, I did take a quick stab and writing up something more formal "on behalf of the HOA." Craig, if that was the intent of your email, I am behind it 100%. I offer the attachment in case that was not your intent.

I don't know what the steps are for approving a letter or who has the authority to send one, but if anyone wants to take this conversation offline with me please feel free to email me directly (tessmorg@gmail.com) or call (914-262-9792).

Best, Tess Gardner

On Thu, Feb 8, 2024 at 8:01 PM Craig Pfeiffer < <a href="mailto:craigdpfeiffer@gmail.com">craigdpfeiffer@gmail.com</a>> wrote: Mr. Matt Martin City of Sisters

Dear Matt,

I am writing to express sincere concern in response to the speculation that the longabandoned Conklin Property on Locust Street is being considered for an RV park.

If the speculation is true, you should expect significant opposition.

You will hear commentary associating complexity with traffic flows, community appearance, best use, etc.

I will not reiterate but I do agree.

I would like to expand the dialogue to revisiting the town's sustainable long-term goal to attract visitors and generate commercial engagement.

There is clear evidence already in town that such a facility is not an attractive real estate structure, the community is further at risk with the owner's permissions or the ignoring of their tenants property care, and the non-complementary architecture.

This unappealing presence is most notable every day during the October-May storage period! (66% of the calendar year).

There is no commercial or property use benefit to an in-town RV park vs. 3-5 miles out of town; there definitely is a quality of life and competitive attractiveness cost.

I respectfully submit this credible insight as a resident overlooking the proposed property from the peak of McKinney Butte AND AS AN RV owner (!), owning a 40 foot Tiffin Allegro Bus, and having crossed Oregon to/from Long Island/NYC 4 times in the past 3 years.

We have stayed in 30+ communities and understand all of the relevant elements.

Please nip this community speculation and widely share the fact-based input!

I am readily available to constructively discuss and provide insight and perspectives.

Craig Pfeiffer 68929 Bay Place Sisters 631-328-4255

From: Kendra Hamerly | GreenSavers < kendra.hamerly@greensavers.com>

Sent: Thursday, February 8, 2024 11:59:17 AM

To: Carol Riede <criede@msn.com>

**Cc:** Terry Garrick <<u>gmterry0o@gmail.com</u>>; Ruth Schaefer <<u>ruths@ykwc.net</u>>; Kent Wilson <<u>Kent@noplacelikeit.com</u>>; Cathy Wilson <<u>KentCathy.Wilson@gmail.com</u>>; ColinLinda Lamb

```
<a href="mailto:k7fm@teleport.com">k7fm@teleport.com</a>; Tyler Treharne < <a href="mailto:Treharne.Tyler@gmail.com">Treharne.Tyler@gmail.com</a>; Craig Rullman
<craig@runningiron.com>; Wendy Rullman <wendy@runningiron.com>; JamesLisa Nicol
<irnicol@earthlink.net>; Andy Anderson <CaptMooney@live.com>; Valarie Anderson
<Archoval@gmail.com>; DaveAnnemarie Crosier <acrosier@me.com>; Sherry Steele
<steelefly2@msn.com>; Eric Steele <steelefly@msn.com>; Chrissie Snyder
<Endoftheroadranch16@gmail.com>; Jeff Snyder <WildHorseRidge@yahoo.com>; MIkeKari Schneider
<Karischneider15@outlook.com>; Mark May <Mark.r.may@gmail.com>; Kristina May
<Kristimay@gmail.com>; Meg Anderson <MegAndersonPDX@gmail.com>; Bill Anderson
<billdanderson74@gmail.com>; Steve Erickson <serickson50@gmail.com>; Beverly McGillicuddy
<mcgillicuddyb@yahoo.com>; Trudy Corrigan <TBcorrigan@comcast.net>; Carol Carpenter
<jeepcarol95@gmail.com>; Robert Hamerly <robert.hamerly@greensavers.com>; JamesGladys Murray
<murraywattersrealty@gmail.com>; Craig Cissy Pfeiffer <<a href="mailto:craigdpfeiffer@gmail.com">craigdpfeiffer@gmail.com</a>; Darryl Helen
Zucker <hzucker@aol.com>; Les and Gail Marty <samkram101@q.com>; Teresa Laursen
<Tlaurs@yahoo.com>; Stephanie Siebold <Stefsiebold@gmail.com>; Ian Tomlinson
<ianmtomlinson@gmail.com>; Cody Gardner <codygard4@gmail.com>; Noelle Fredland
<noellefredland@gmail.com>; Rick Fredland <Rickfredland@gmail.com>; Jeremy and Kim Davis
<Davis331@live.com>; Bryce Dugan <brycedugan1@gmail.com>; Gregory Dugan
<gregorydugan@sbcglobal.net>; Ed Johnson <ekjohn61@aol.com>; Doug and Ruthann Seely
<investseely@yahoo.com>; Mangus Johnson <Mangus@mission22.com>; Sara@mission22.com
<sara@mission22.com>; Jim and Marilyn Barnett <Jbarnett@alaskan.com>; Kevin and Diane Hodgson
<hodgson@u.washington.edu>; Robert Riede <riedebob@gmail.com>
```

Dear Wildhorse Ridge Neighbors,

I am writing to you today to make you aware of a new development that could occur on the corner of Barclay and Locust Ave at the old <u>Conklin Guest House</u>.

**Subject:** Proposed RV Park at Locust and Barclay- VOICE YOUR CONCERNS

Currently the Planning Commission has been asked to review and possibly tweak the current Tourist Commercial Zoning on that site to include an RV Park. This would not require a zone change but just amendment to the current zone language to include this use.

I am voicing my concerns to you all in hopes that you can speak up and contact the City Planner to <u>NOT ALLOW an RV Park</u> to be developed at this site. If the zoning language does change and they allow an RV park with restricted 30-day or less occupancy, the enforcement of length of stay becomes tricky. We have all seen the condition of the Sisters RV Park along Highway 20 across from Five Pine. I think we can all agree that we would not want to drive by something similar every day.

If you feel there is a better use for this property please email, or call Matt Martin <a href="MMEDIATELY!">IMMEDIATELY!</a> Public comments will be included in the Planning commission's review before it is put to a vote by the City Council.

Matt Martin Planner City of Sisters 541-323-5208 mmartin@ci.sisters.or.us

https://www.nuggetnews.com/story/2024/02/07/news/historic-conklin-guest-house-may-have-a-future/36094.html

Sincerely,
Kendra Hamerly
Your Neighbor on Chestnut Drive


On Mon, Jun 19, 2023 at 9:33 PM Carol Riede < <a href="mailto:criede@msn.com">criede@msn.com</a>> wrote:

Dear HOA Members,

Attached is the agenda for the 2023 Indian Ridge HOA meeting on June 24, 2023 starting at 11:00am. To be held at the home of Jeremy and KIm Davis, 68880 Chestnut Drive Sisters, Lot 27. Look forward to seeing you all there.

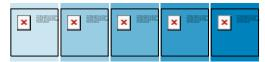
Bob Riede, President

Kendra Hamerly



CELL: <u>858.922.7335</u> | MAIN: <u>541.330.8767</u> 2018 ENERGY STAR® Contractor of the Year

How did we do?



#### **Matt Martin**

From: Kim Davis <davis331@live.com>
Sent: Monday, February 12, 2024 10:33 AM

To: Matt Martin

**Subject:** Proposed RV park on Camp Polk

Follow Up Flag: Follow up Flag Status: Flagged

City of Sisters,

As a resident that lives on McKinney Butte and uses both the Barclay/Camp Polk intersections by the airport and by the Lodge multiple times a day, this is not a good location for an RV park. The increased traffic alone would be too much for this area, as both these intersections already receive quite a bit of traffic. It would make one more obstacle for the potential of 60 large vehicles to come in and out of the location between two already busy intersections. The speed of the traffic on Camp Polk would also make it a hazard as well. I would strongly suggest an accurate traffic evaluation on this property before moving forward on this.

Thank you, Kim Davis

#### **Matt Martin**

From: Tess Gardner <tessmorg@gmail.com>
Sent: Tuesday, February 13, 2024 10:09 AM

To: Matt Martin

**Subject:** Re: Conklin Guest House Proposed Tourist Commercial Zoning Change

Follow Up Flag: Follow up Flag Status: Flagged

Mr. Martin,

Thank you for the information to provide additional context to the Nugget article. I recognize that there are additional administrative hurdles to the development described in the Nugget, but find it critical to indicate that there would be substantial opposition to and negative impacts from any changes that would make the development as envisioned and described in the article more feasible to achieve.

I would very much like to receive notifications of public hearings at the following address: PO Box 2117 Sisters, OR 97759

Thank you for your time and response, Tess Gardner

On Tue, Feb 13, 2024 at 9:21 AM Matt Martin < mmartin@ci.sisters.or.us > wrote:

Good Morning-

I believe you are referring to a recent article in *The Nugget Newspaper* that discussed the aspirations of a property owner to pursue development of a Recreational Vehicle Park. Please allow me to clarify.

On January 25, 2024, the City of Sisters Community Development Department received an application for text amendments to the Sisters Development Code (SDC) <a href="Chapter 1.3">Chapter 1.3</a> (Definitions) and <a href="Chapters 2.12">Chapters 2.12</a> (Sun Ranch Tourist Commercial District). As described by the applicant, the purpose of the proposed amendments is to expand and clarify the types of uses allowed in the Sun Ranch Tourist Commercial District and other edits for consistency with the Sisters Development Code. The proposal does include an amendment that, if approved, would allow a Recreational Vehicle (RV) Park as a permitted use option. Please note, no land use development is proposed with these amendments. Any future land use development proposal is subject to a separate land use review process as specified in SDC <a href="Chapter 4.1">Chapter 4.1</a> (Types of Applications and Review Procedures).

Pursuant to SDC <u>Chapter 4.1 (Types of Applications and Review Procedures)</u>, the proposed legislative amendments are subject to a Type IV review process. The Type IV review process first requires a public hearing before the Sisters Urban Area Planning Commission. Following the public hearing, the Planning Commission will make a recommendation to the

City Council. A subsequent public hearing is required before the City Council. Following the public hearing, the City Council will render a final decision via adoption of an ordinance. The public hearing schedule has not yet been confirmed. Notices of the public hearings will be published in *The Nugget Newspaper*, mailed to those who request it, and on the associated Planning Commission and City Council meeting agendas and materials posted on the <a href="City Calendar">City Calendar</a>. If you would like to receive mailed notice of the public hearings, please provide a mailing address.

I am in process of created a webpage for this project. I will follow up this message with a link when the page is published. Included will be the application materials, the project record, and public hearing schedule updates.

Thank you,

**Matthew Martin, AICP** 

Principal Planner

City of Sisters | Community Development Dept.

PO Box 39 | 520 E. Cascade Ave., Sisters, OR 97759

Desk: 541-323-5208 | City Hall: 541-549-6022

mmartin@ci.sisters.or.us | www.ci.sisters.or.us



This email is public record of the City of Sisters and is subject to public inspection unless exempt from disclosure under Oregon Public Records Law. This email is also subject to the City's Public Records Retention Schedule.

From: Tess Morgridge < <a href="mailto:tessmorg@gmail.com">tessmorg@gmail.com</a> Sent: Thursday, February 8, 2024 6:03 PM
To: Matt Martin <a href="mailto:mmartin@ci.sisters.or.us">mmartin@ci.sisters.or.us</a>

Subject: Conklin Guest House Proposed Tourist Commercial Zoning Change

Mr. Martin,

I am writing to ask you NOT to change the Tourist Commercial Zoning for the old Conklin Guest House at the corner of Barclay and Locust Ave. An RV park should not be a permitted use of this property for three reasons:

- 1. Traffic: The roundabout planned at Locust Ave. is intended to re-route traffic from East Cascade Ave. to East Barclay Drive and alleviate traffic from semis and through-travelers for the main part of town. By allowing an RV park at this property it would direct traffic down Locust creating greater congestion and a disincentive for semis and through-travellers to use the Locust Ave. route over the East Cascade route.
- 2. Limited Need for the Service: Sisters has RV parks one at the rodeo grounds and one at the Creekside campground, as well as the RV hookups at the Sisters Mobile Home Park. Combined with the campgrounds and camping in the national forest, there isn't much need for another RV park.
- 3. Economic Contribution: The economic contribution of an RV park is limited compared to that of another commercial enterprise, tourist accommodation (like an inn or hotel), or, better yet, affordable housing. The local employment opportunities are fewer and the use of city amenities (restaurants, grocery stores, etc.) are also comparatively more limited. Each of these alternatives would have their own impacts of traffic but could/would be addressed more thoughtfully and manifest differently than RV traffic.

The property in question is beautiful and well located, there is definitely a higher and better use for the property than an RV park.

Thank you and please do not hesitated to reach out for clarification or if there is a better forum for me to share these views again.

Tess Gardner (Sisters resident)

Tess Gardner

(c): 914-262-9792

(e): tessmorg@gmail.com

#### **Matt Martin**

From: Tom Newman < tnewman2278@gmail.com>

Sent: Tuesday, February 13, 2024 8:24 PM

To: Matt Martin
Subject: Proposed RV park

Follow Up Flag: Follow up Flag Status: Follow up

Dear Matt Martin,

My name is Tom Newman. I live at 68996 Camp Polk Rd with my wife, Joy Newman. We are directly across the street from the property for the proposed RV park. We are completely against having a RV park in our front yard. I'm going to go into great detail in the upcoming, long email as to why.

TL;DR: Absolutely against this RV park.

Prior to settling in Sisters we worked in aviation for a little over 10 years. Two of those years required extensive travel across the country. We lived in a 34' Winnebago class A motorhome because it was easier than trying to move to a new house every couple weeks or months. We stayed entirely in RV parks and resorts for those 2 years. So I feel that I have experience to comment on why we don't want this.

- 1. It's an eyesore. Aesthetically unpleasant to see a sprinter van parking lot in my front yard. I measured from my front door to the white fence that is around the property, and it's 515'. Much too close for an RV park.
- 2. After seeing the plan for the "RV park", it looks more like a sprinter van parking lot. Twenty eight van stalls, compared to 14 actual RV stalls. The vans outnumber the RVs 2 to 1. I'm also seeing 10 airstream stalls. Are those stalls exclusively for airstreams? Or will any bumper pull travel trailer be allowed to park there? Are there going to be pop-up campers with canvas walls? Are the small, class C motorhomes going to be allowed to park in the sprinter van parking? Is this area going to be held to only sprinter vans and airstreams? Are all others going to be turned away?
- 3. Light pollution. I understand Sisters has a dark sky ordinance. I'm sure the "RV park" will be held to that standard. Just like every other business in town. But I've stayed in many parks where the customers leave insanely bright LED lights on all night. Along with string and rope lights. Porch lights and the lights on the nose of fifth wheel trailers. How will the customers be held to the dark sky regulations? I'm an amateur astronomer with a rather expensive telescope. I fear this is going to ruin the night sky. Don't forget about the impact on local wildlife.
- 4. Noise pollution. RV parks are loud. Loud customers on vacation and party mode. Every park I have stayed in has quiet hours in the evening. However, there's always a few who believe the rules don't apply

to them. I've ran into the mentality of, "if you're not the loudest at the campground, what are you even doing." Will there be someone on-site 24 hours to enforce the lights and noise?

Section A. Also with noise pollution. These vans and RVs are rolling tin cans. Once the temperature hits 65° on a sunny day, they just bake in the sun. So potentially 44 RVs and vans running air conditioners and generators all day to keep cool. We all know central Oregon is hot and sunny in the summer. There are very, very few shade trees on the property.

Section B. The stage. What would a stage be used for? I moved to this house because of the quiet country setting. We don't need concerts or live music across the street. Plus a stage is taking away from downtown entertainment.

- 5. Will there be security 24/7? How will drunk and disorderly be handled? What are the rules customers will be required to follow?
- 6. Will there be full hookups? ie: water sewer and electric. Everyone's sewer smells bad. Doesn't matter if they are in a million dollar rig, or a little bumper pull travel trailer. The smell lingers after dumping the black tank. I don't need that drifting through my open windows. Especially when the wind blows out of the west. Like it mainly does.
- 7. People wander. We already have a pedestrian or a random car traveling down our driveway about once a week. My house is a little hard to see from the road with a long driveway. I don't know why people do this. Possibly they think it's a trailhead or a road to the forest. We definitely don't need a bunch of random people across the street who don't know the area.
- 8. What type of people are going to be 515' from my front door? Will there be background checks? I don't want an endless revolving door of strangers in my front yard.
- 9. Will this be a seasonal park that closes in the winter? Open year round? What is the limit for customers to stay? Are there going to be long-term, monthly guests? Are they going to be checked for a criminal record? Or sex crimes?
- 10. This is going to destroy property values. No one is going to buy a house within 1000' of a RV park. While we don't currently own the house we live in, our goal is buy it when the owner sells in next few years. But we're not going to make a 7 figure purchase to live next to an RV park.
- 11. There are 3 other places to park RVs around Sisters. The park across from the movie house. The Bend/Sisters Garden RV park. And the city park. Sprinter vans don't need an official RV park. They can park anywhere.
- 12. People that live full time in a sprinter van are all about the minimalist lifestyle. They have no interest in spending money to stay in a RV park. This park will only be attractive to van people who have homes and are on vacation. The rodeo, quilt and folk festival are the only 3 weekends that will attract visitors who will use this park.
- 13. There's a post on social media that has a few people mentioning the great views at this property. The property has 12-15 foot tall aspen trees on the south and west side. The view is literally blocked by trees. My views will be ruined by sprinter vans and RVs.

- 14. Increased traffic at an already busy intersection.
- 15. The plans show food trucks. The people staying at the "RV park" won't be as inclined to leave and spend money in town. I also read on a social media post that there could be a restaurant and tap house. I don't see that on the plan, but if this happens, people will really not leave the "RV park". It will become all-inclusive and all money will stay in the park.
- 16. The people who want to start this RV park can call it luxury or boutique all they want. But remember, on paper, communism looks good. My point is, it's going to be whole different game when customers show up. Especially when they're loud and entitled and think the rules don't apply to them.

We plan on attending the planning commission meeting on February 15th. My intention is to raise questions that people might not have thought of. Maybe to get people who are on the fence, or who don't really have an opinion to realize this is a bad thing.

Our position is we absolutely don't want this. There is nothing that can be said or done to change our mind.

This is all I have for now. If you made this far, thank you for reading and for your time.

Most sincerely,

Tom and Joy Newman

#### **Matt Martin**

From: Lisa nicol <lknicol@earthlink.net>
Sent: Wednesday, February 14, 2024 5:59 AM

**To:** Matt Martin

**Subject:** Jan 25, 2024 application for text amendments

Follow Up Flag: Follow up Flag Status: Flagged

Dear Matthew,

Please consider this a letter to both you and the Planning Commission, and place it into the record for the above text amendment application.

First of all, can you provide me with the exact language of the proposed text amendments to the Sisters Development Code (Chapters 1.3 and 2.12) that have been requested by the applicant interested in developing an RV park within the Sun Ranch Tourist Commercial District (ie the Conklins Guest House property)? This would be most helpful and appreciated as we, the affected neighbors, begin to better understand the proposal so that we may effectively prevent it from happening.

Also, I would like to go on record with you and the Planning Commission to say that I am very much against changing the development code in a way that provides even the smallest chance (ie thru a Conditional Use Permit or any other means) of an RV Park being located anywhere within the Sun Ranch Tourist Commercial District. I think that you will find this to be an extremely unpopular idea with anyone who lives or travels along North Locust Street /Camp Polk Road, and an overall detriment to the City of Sisters. I sincerely hope and expect that the Planning Commission would never open the door to such a use.

Sincerely, Lisa Nicol 69127 Chestnut Place, Sisters

Sent from my iPad



#### COMMUNITY DEVELOPMENT DEPARTMENT

Date: February 15, 2024

**To:** Oregon Department of Land Conservation and Development

From: Matthew Martin, Principal Planner

Subject: Post-Acknowledgment Plan Amendment – File No. TA 24-01: Amendments to Chapter 1.3

(Definitions) and Chapter 2.13 (Sun Ranch Tourist Commercial District)

The staff report and recommendation to the hearings body will be available for review at least seven (7) days before the hearing. All submitted evidence and materials related to the application are available for inspection at City Hall. The Planning Commission meeting is accessible to the public either in person or via Zoom online meeting. Meeting information, including the Zoom link, can be found on https://www.ci.sisters.or.us/meetings.

#### **Matt Martin**

From: Matt Martin

Sent: Wednesday, February 14, 2024 12:13 PM

To: Paul Bertagna; ehuffman@beconeng.com; pperkins@cec.coop; Randy Scheid; Joe

Bessman; Jeff Puller; Clara Butler; PIKE Brandon; ABurkus@republicservices.com

**Cc:** Carol Jenkins; Emelia Shoup; Scott Woodford

**Subject:** Request for Agency Comments - Text Amendments to the Sun Ranch Tourist

Commercial District (File No. TA 24-01)

Attachments: TA 23-01 Application Materials Combined.pdf; TA 24-01 Notice of Application.pdf

#### Good Afternoon All,

The City of Sisters Community Development Department has received the land use application described below. The supporting documents submitted with the application and Notice of Application are attached. Please send your comments and recommended conditions of approval to Matthew Martin at <a href="mailto:mmartin@ci.sisters.or.us">mmartin@ci.sisters.or.us</a> by <a href="mailto:Friday">Friday</a>, March 1, 2024, for consideration in the staff report. Please note that public hearings before the Planning Commission and City Council are required for these legislative amendments that will provide additional opportunities to participate.

**File #:** TA 24-01

**Applicant:** Ernie Larrabee - Lake House Inn, LLC

Applicant's

Consultant: John Skidmore - Skidmore Consulting, LLC

**Location:** All of Sun Ranch Tourist Commercial District Including the Following Properties:

Address: 69013 Camp Polk Road / Tax Map and Lot: 15-10-4 1101 Address: 575 E. Sun Ranch Drive / Tax Map and Lot: 15-10-4BD 1900

Address: Unaddressed / Tax Map and Lot: 15-10-4BD 1901

Request: Text Amendments to the Sisters Development Code Chapter 1.3 (Definitions) and Chapters

2.12 (Sun Ranch Tourist Commercial District). The purpose is to expand and clarify the types of uses allowed in the Sun Ranch Tourist Commercial District and other edits for consistency with the Sisters Development Code. No land use is proposed with these amendments. Any subsequent land use is subject to the land use review process required by the Sisters

Development Code.

**Applicable Criteria:** Sisters Development Code (SDC):

Chapter 1.3 – Definitions

Chapter 2.12 – Sun Ranch Tourist Commercial District Chapter 4.1 – Types of Applications and Review Procedures Chapter 4.7 – Land Use District Map and Text Amendments

City of Sisters Urban Area Comprehensive Plan.

Oregon Statewide Land Use Goals

Please let me know if you have any questions or need for additional information.

Thank you,

**Matthew Martin, AICP** 

Principal Planner

City of Sisters | Community Development Dept. PO Box 39 | 520 E. Cascade Ave., Sisters, OR 97759

Desk: 541-323-5208 | City Hall: 541-549-6022 <u>mmartin@ci.sisters.or.us</u> | <u>www.ci.sisters.or.us</u>



This email is public record of the City of Sisters and is subject to public inspection unless exempt from disclosure under Oregon Public Records Law. This email is also subject to the City's Public Records Retention Schedule.

#### **Matt Martin**

From: Randy Scheid <Randy.Scheid@deschutes.org>

**Sent:** Friday, February 16, 2024 11:39 AM

To: Matt Martin

**Subject:** FW: Request for Agency Comments - Text Amendments to the Sun Ranch Tourist

Commercial District (File No. TA 24-01)

Attachments: TA 23-01 Application Materials Combined.pdf; TA 24-01 Notice of Application.pdf;

Planning statement Building Safety Divisions code required Access.doc

Follow Up Flag: Follow up Flag Status: Flagged

Matt,

Please apply my standard comments on the attached TA's.

Thanks, Randy.



Let us know how we're doing: **Customer Feedback Survey** 

Enhancing the lives of citizens by delivering quality services in a cost-effective manner.

**Every Time Standards** 

We respond in a timely and courteous manner, identifying customer needs and striving for solutions.

We set honest and realistic expectations to achieve optimum results.

We provide knowledgeable, timely, professional, respectful service.

We take ownership of customers' needs and follow through.

We value our customers and approach them with an open mind.

From: Matt Martin <mmartin@ci.sisters.or.us> Sent: Wednesday, February 14, 2024 12:13 PM

**To:** Paul Bertagna <pbertagna@ci.sisters.or.us>; ehuffman@beconeng.com; pperkins@cec.coop; Randy Scheid <Randy.Scheid@deschutes.org>; Joe Bessman <Joe@transightconsulting.com>; Jeff Puller <JPuller@sistersfire.com>; Clara Butler <clara.butler@osp.oregon.gov>; PIKE Brandon <Brandon.PIKE@odav.oregon.gov>;

ABurkus@republicservices.com

**Cc:** Carol Jenkins <cjenkins@ci.sisters.or.us>; Emelia Shoup <eshoup@ci.sisters.or.us>; Scott Woodford <swoodford@ci.sisters.or.us>

**Subject:** Request for Agency Comments - Text Amendments to the Sun Ranch Tourist Commercial District (File No. TA 24-01)

#### [EXTERNAL EMAIL]

#### Good Afternoon All.

The City of Sisters Community Development Department has received the land use application described below. The supporting documents submitted with the application and Notice of Application are attached. Please send your comments and recommended conditions of approval to Matthew Martin at <a href="mailto:mmartin@ci.sisters.or.us">mmartin@ci.sisters.or.us</a> by <a href="mailto:Friday">Friday</a>, March 1, 2024, for consideration in the staff report. Please note that public hearings before the Planning Commission and City Council are required for these legislative amendments that will provide additional opportunities to participate.

**File #:** TA 24-01

**Applicant:** Ernie Larrabee - Lake House Inn, LLC

Applicant's

**Consultant:** John Skidmore - Skidmore Consulting, LLC

**Location:** All of Sun Ranch Tourist Commercial District Including the Following Properties:

Address: 69013 Camp Polk Road / Tax Map and Lot: 15-10-4 1101 Address: 575 E. Sun Ranch Drive / Tax Map and Lot: 15-10-4BD 1900

Address: Unaddressed / Tax Map and Lot: 15-10-4BD 1901

Request: Text Amendments to the Sisters Development Code Chapter 1.3 (Definitions) and Chapters

2.12 (Sun Ranch Tourist Commercial District). The purpose is to expand and clarify the types of uses allowed in the Sun Ranch Tourist Commercial District and other edits for consistency with the Sisters Development Code. No land use is proposed with these amendments. Any subsequent land use is subject to the land use review process required by the Sisters

Development Code.

Applicable Criteria: Sisters Development Code (SDC):

Chapter 1.3 - Definitions

Chapter 2.12 – Sun Ranch Tourist Commercial District Chapter 4.1 – Types of Applications and Review Procedures Chapter 4.7 – Land Use District Map and Text Amendments

City of Sisters Urban Area Comprehensive Plan.

Oregon Statewide Land Use Goals

Please let me know if you have any questions or need for additional information.

Thank you, Matthew Martin, AICP

**Principal Planner** 

City of Sisters | Community Development Dept. PO Box 39 | 520 E. Cascade Ave., Sisters, OR 97759 Desk: 541-323-5208 | City Hall: 541-549-6022 mmartin@ci.sisters.or.us | www.ci.sisters.or.us



This email is public record of the City of Sisters and is subject to public inspection unless exempt from disclosure under Oregon Public Records Law. This email is also subject to the City's Public Records Retention Schedule.

NOTICE: The Deschutes County Building Safety Divisions code mandates that Access, Egress, Setbacks, Fire & Life Safety, Fire Fighting Water Supplies, etc. must be specifically addressed during the appropriate plan review process with regard to any proposed structures and occupancies.

Accordingly, all Building Code required items will be addressed, when a specific structure, occupancy, and type of construction is proposed and submitted for plan review.

#### **Matt Martin**

From: Perkins, Parneli <pperkins@cec.coop>
Sent: Tuesday, February 20, 2024 9:20 AM

To: Matt Martin

Subject: RE: Request for Agency Comments - Text Amendments to the Sun Ranch Tourist

Commercial District (File No. TA 24-01)

Matt,

CEC has no concerns.

Thank you,

#### Parneli Perkins • Central Electric Cooperative, Inc. • Lands Specialist

Office: 541.312.7747 | Fax: 541.923.3549 | pperkins@cec.coop 2098 NW 6<sup>th</sup> St., PO Box 846, Redmond OR 97756 www.cec.coop

From: Matt Martin <mmartin@ci.sisters.or.us> Sent: Wednesday, February 14, 2024 12:13 PM

**To:** Paul Bertagna <pbertagna@ci.sisters.or.us>; ehuffman@beconeng.com; Perkins, Parneli <pperkins@cec.coop>;

Randy Scheid <Randy.Scheid@deschutes.org>; Joe Bessman <Joe@transightconsulting.com>; Jeff Puller

<JPuller@sistersfire.com>; Clara Butler <clara.butler@osp.oregon.gov>; PIKE Brandon

<Brandon.PIKE@odav.oregon.gov>; ABurkus@republicservices.com

**Cc:** Carol Jenkins <cjenkins@ci.sisters.or.us>; Emelia Shoup <eshoup@ci.sisters.or.us>; Scott Woodford <swoodford@ci.sisters.or.us>

**Subject:** Request for Agency Comments - Text Amendments to the Sun Ranch Tourist Commercial District (File No. TA 24-01)

WARNING: This email is from an external source.

THINK before clicking links and opening attachments.

NEVER provide your username, password, personal information, or confidential data.

#### Good Afternoon All,

The City of Sisters Community Development Department has received the land use application described below. The supporting documents submitted with the application and Notice of Application are attached. Please send your comments and recommended conditions of approval to Matthew Martin at <a href="mailto:mmartin@ci.sisters.or.us">mmartin@ci.sisters.or.us</a> by <a href="mailto:Friday">Friday</a>, March 1, 2024, for consideration in the staff report. Please note that public hearings before the Planning Commission and City Council are required for these legislative amendments that will provide additional opportunities to participate.

**File #:** TA 24-01

**Applicant:** Ernie Larrabee - Lake House Inn, LLC

Applicant's

**Consultant:** John Skidmore - Skidmore Consulting, LLC

**Location:** All of Sun Ranch Tourist Commercial District Including the Following Properties:

Address: 69013 Camp Polk Road / Tax Map and Lot: 15-10-4 1101 Address: 575 E. Sun Ranch Drive / Tax Map and Lot: 15-10-4BD 1900

Address: Unaddressed / Tax Map and Lot: 15-10-4BD 1901

**Request:** Text Amendments to the Sisters Development Code Chapter 1.3 (Definitions) and Chapters

2.12 (Sun Ranch Tourist Commercial District). The purpose is to expand and clarify the types of uses allowed in the Sun Ranch Tourist Commercial District and other edits for consistency with the Sisters Development Code. No land use is proposed with these amendments. Any subsequent land use is subject to the land use review process required by the Sisters

Development Code.

Applicable Criteria: Sisters Development Code (SDC):

Chapter 1.3 - Definitions

Chapter 2.12 – Sun Ranch Tourist Commercial District Chapter 4.1 – Types of Applications and Review Procedures Chapter 4.7 – Land Use District Map and Text Amendments

City of Sisters Urban Area Comprehensive Plan.

Oregon Statewide Land Use Goals

Please let me know if you have any questions or need for additional information.

Thank you, **Matthew Martin, AICP** 

Principal Planner

City of Sisters | Community Development Dept. PO Box 39 | 520 E. Cascade Ave., Sisters, OR 97759 Desk: 541-323-5208 | City Hall: 541-549-6022 mmartin@ci.sisters.or.us | www.ci.sisters.or.us



This email is public record of the City of Sisters and is subject to public inspection unless exempt from disclosure under Oregon Public Records Law. This email is also subject to the City's Public Records Retention Schedule.

#### **Matt Martin**

From: PIKE Brandon < Brandon.PIKE@odav.oregon.gov>

Sent: Thursday, February 29, 2024 9:26 AM

To: Matt Martin

**Subject:** ODAV Comments on City of Sisters File No. TA 24-01

Follow Up Flag: Follow up Flag Status: Flagged

Good morning Matthew,

Thank you for providing the opportunity for the Oregon Department of Aviation (ODAV) to comment on file number(s): TA 24-01

ODAV has reviewed the proposal and prepared the following comment(s):

- 1. In accordance with FAR Part 77.9 and OAR 738-070-0060, future development at this site will be required to undergo aeronautical evaluations by the FAA and ODAV. The aeronautical evaluations are initiated by the applicant providing separate notices to both the FAA and ODAV to determine if the proposal poses an obstruction to aviation safety. The applicant should receive the resulting aeronautical determination letters from the FAA and ODAV prior to approval of any building permits.
- 2. The subject property is under the transitional surface of Sisters Eagle Airport. Pursuant to the State of Oregon's Airport Land Use Compatibility Guidebook, some forms of development are not considered compatible land uses when located near a public-use airport. Per Table 3-4: Compatible Land Uses per FAR Part 77 Surfaces and FAA Safety Areas, the following land uses are identified as incompatible developments when located under the transitional surface of public-use airports: residential uses, places of public assembly, most recreational uses, and resource production and extraction uses.

ODAV does not recommend approval of development in conflict with the Airport Land Use Compatibility Guidebook. The applicant is advised to contact Brandon Pike, Aviation Planner with ODAV (see contact information below) to discuss potential aviation-related concerns or limitations with the property.

Please reach out if you have questions or concerns.

Best,

BRANDON PIKE OREGON DEPARTMENT OF AVIATION AVIATION PLANNER







**PHONE** 971-372-1339

EMAIL brandon.pike@odav.oregon.gov

3040 25TH STREET SE, SALEM, OR 97302

WWW.OREGON.GOV/AVIATION

\*\*\*\*\*CONFIDENTIALITY NOTICE\*\*\*\*

This e-mail may contain information that is privileged, confidential, or otherwise exempt from disclosure under applicable law. If you are not the addressee or it appears from the context or otherwise that you have received this e-mail in error, please advise me immediately by reply e-mail, keep the contents confidential, and immediately delete the message and any attachments from your system.

#### **Matt Martin**

		_	
-		_	

jonski826@gmail.com

Sent:

Monday, March 4, 2024 5:11 PM

To:

From:

Matt Martin

Subject:

TC Text Amendment Documents

**Attachments:** 

030424 TC Zoning Clean.docx; 030424 Exhibit A - Proposed Text Amendment (Track

Changes).docx

Hi Matt,

Again, I apologize for the inconsistencies in the documents. Attached are a track changes and a clean version that are consistent in terms of what has been struck and what is left.

A few items:

First, I removed section 2.12.200E which referenced the formula foods regulations. It seemed a bit out of place and the Eating & Drinking Establishments as well as the Cideries, Distilleries, Wineries and Breweries both reference 2.5.300L in the special provisions column. I assume that works.

Second, I took another look at the retail use we had in one version. I think it makes sense to retain the retail ability but in a limited manner – so I used the "retail sales establishment" language from other parts of the code and suggest a 1000 square foot limit.

I would like to chat about this to make sure we're on the same page regarding some other items – like why we removed some of the very specific uses and rely more on the accessory uses. I'm around this week so let me know.

Thanks!

Jon

#### Chapter 2.12 – Sun Ranch Tourist Commercial (TC)

#### Sections:

2.12.100 Purpose

2.12.200 Uses

2.12.300 Development Standards

2.12.400 Off-Street Parking

#### 2.12.100 Purpose

The purpose of the Sun Ranch Tourist Commercial district is to establish a variety of uses associated with tourism such as options for overnight accommodations, dining, entertainment, and recreation and to provide gathering space and uses that attract business travelers, tourists and members of the Sisters community alike.

#### 2.12.200 Uses

- A. <u>Permitted uses</u>. Uses permitted in the TC District are listed in Table 2.12.1 with a "P." These uses are allowed if they comply with the development standards and other regulations of this Code.
- B. <u>Special Provisions</u>. Uses that are allowed in the TC District subject to special provisions are listed in Table 2.12.1 with a reference to the applicable Sisters Zoning Code standard.
- C. <u>Conditional uses</u>. Uses that are allowed in the TC District with approval of a conditional use permit are listed in Table 2.12.1 with a Conditional Use "CU." These uses must comply with the criteria and procedures for approval of a conditional use set forth in Chapter <u>4.4</u> of this Code.
- D. <u>Similar uses</u>. Similar use determinations shall be made in conformance with the procedures in Chapter <u>4.8</u> Code Interpretations.

Land Use Category	Permitted/Special Provisions/Conditional Uses	
Commercial Uses		
Hotel & Lodging Establishments.	Р	
Hostel	P	
Eating and Drinking Establishments	Р	
	See section 2.5.300L	

Land Use Category	Permitted/Special Provisions/Conditional Uses
Retail sales establishment limited to 1000 square feet	P
Neighborhood Market	P See section 1.3
Community Centers and similar uses	Р
Cideries, Distilleries, Wineries and Breweries	P See section 2.5.300L
RV Park, including caretaker's residence.	Р
Park	Р
Similar uses.	P See section 4.8 Code Interpretations.
Accessory uses.	Р
Prohibited Uses	
Auto-dependent uses and drive-through uses.	

#### 2.12.300 Development Standards

The following property development standards shall apply to all land, buildings, and uses in the Sun Ranch Tourist Commercial District.

**Table 2.12.2** 

Development Standard	Tourist Commercial District	Comments/Other Requirements
Minimum Lot Area	Lot size determined by spatial requirements for proposed use and associated landscaping and parking.	



Height Regulations	30 feet	Compliance with the requirements of the Runway Protection Zone is required.
Front Yard Setbacks	New buildings shall be at least 10 feet from property line.	
Side Yard Setbacks	No minimum side yard setback.	
Rear Yard Setbacks	No minimum side yard setback.	
Lot Coverage	No maximum lot coverage standard but must comply with landscape, parking, and circulation standards.	
Buffering	Any outside storage area including trash/recycling receptables shall be buffered by masonry wall, site obscuring fence or other materials compatible with color of primary structures on site. See Section 3.2, Landscaping and Screening.	

#### 2.12.400 Off-Street Parking

The off-street parking requirements for uses in the Sun Ranch Tourist Commercial district shall meet the standards in Chapter 3.3 - Vehicle and Bicycle Parking.



## Chapter 2.12 – Sun Ranch Tourist Commercial (TC)

#### Sections:

2.12.100	Purpose
2.12.200	Applicability Uses
2.12.300	Permitted Uses Development Standards
2.12.400	Lot Requirements Off-Street Parking
2.12.500	Height Regulations
2.12.600	Setbacks and Buffering
2.12.700	Lot Coverage
2.12.800	Off-Street Parking
2.12.900	Landscape Area Standards
2.12.1000	Special Standards for Certain Uses
2.12.1100	Design Theme

#### 2.12.100 Purpose

The purpose of the Sun Ranch Tourist Commercial district is to establish landmark lodging a variety of uses associated with tourism such as options for overnight accommodations, dining, entertainment, and recreation destinations and and to provide gathering places-space and uses that attract for business travelers, tourists and the residents of the areamembers of the Sisters community alike. The district is for commercial properties in transition areas between residential, light industrial and commercial areas. This district establishes commercial uses to complement adjacent mixed-use light industrial and residential districts. Special design standards apply to create a rural ranch setting separate from, but compatible with, the 1880s Western Frontier Architectural Design Theme. Another purpose of this district is to provide flexibility for expansion of lodging facilities and improve accessory components of the commercial lodging establishment such as meeting facilities, restaurant, bar, neighborhood market, etc.

#### 2.12.200 Applicability

The standards of the Sun Ranch Tourist Commercial district, as provided for in this section, shall apply to those areas designated Sun Ranch Tourist Commercial district on the City's Zoning Map. All structures within the Sun Ranch Tourist Commercial district shall meet the design requirements contained in the Special/Limited Use Standards in this chapter.

#### 2.12,300-200 Permitted Uses

A. <u>Permitted uses</u>. Uses permitted in the TC District are listed in Table 2.12.300-1 with a "P." These uses are allowed if they comply with the development standards and other regulations of this Code. Being

listed as a permitted use does not mean that the proposed use will be granted an exception or variance to other regulations of this Code.

- B. <u>Special Provisions</u>. Uses that are allowed in the TC District subject to special provisions are listed in Table 2.12.300 with an "SP." These uses are allowed if they comply with the special provisions in Chapter <u>2.15</u>.
- C. <u>Conditional uses</u>. Uses that are allowed in the TC District with approval of a conditional use permit are listed in Table 2.12.300 with either a Minor Conditional Use "MCU" or a Conditional Use "CU." These uses must comply with the criteria and procedures for approval of a conditional use set forth in Chapter <u>4.4</u> of this Code.
- D. <u>Similar uses</u>. Similar use determinations shall be made in conformance with the procedures in Chapter <u>4.8</u> Code Interpretations.

Land Use Category	Permitted/Special Provisions/Conditional Uses	Special Use References
Commercial		
Cottages. The types of cottages are:	P	See
1. Studio, one, and two bedroom detached cottage		Section <u>2.12.1000</u>
units.		
2. Studio, one, and two bedroom attached cottage	" "	
units (max. 3 units per building).		
Lodging facilities Hotel & Lodging Establishments.	Р	-
Office Hostel	Р	-
Restaurant, bar and food services Eating and	Р	-
<u>Drinking Establishments</u>	See section 2.5.300L	
Saunas, steam rooms, hot tubs, exercise equipment	Р	= -
facilities and other spa-related uses.	SS	
Amusement Uses (e.g. game rooms and other entertainment) oriented uses primarily for enjoyment	Р	7

#### Table 2.12.300-1 Use Table for the Sun Ranch Tourist Commercial District

Land Use Category	Permitted/Special Provisions/Conditional Uses	Special Use References
<u>Park</u>	<u>P</u>	
Similar uses.	P See section 4.8 Code Interpretations.	-
Accessory uses.	P	-
Utility service lines.	P	-
Prohibited Uses		
Auto <del>-oriented</del> - <u>dependent</u> uses and drive-through uses.	Р	
Telecommunications equipment, other than telecommunication service lines and cell towers.	Р	
Industrial, residential, and public and institutional uses except as allowed in Table 2.12.300	Р	

**Key:** P = Permitted SP = Special Provisions

MCU = Minor Conditional Use Permit CU = Conditional Use Permit

E. <u>Formula Food Establishments</u>. The City of Sisters has developed a unique community character in its commercial districts. The City desires to maintain this unique character and protect the community's economic vitality by ensuring a diversity of businesses with sufficient opportunities for independent entrepreneurs. To meet these objectives, the City does not permit Formula Food Establishments within this zone.

#### 2.12.400 300 Lot Requirements Development Standards

Lot requirements for the Sun Ranch Tourist Commercial district will be determined by the spatial requirements for that use, associated landscape areas, and off street parking requirements The following property development standards shall apply to all land, buildings, and uses in the Sun Ranch Tourist Commercial District.

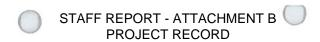


### Table 2.12.300-1 Use Table for the Sun Ranch Tourist Commercial District

Land Use Category	Permitted/Special Provisions/Conditional Uses	Special Use References
by guests staying in the cottages or lodging facilities within the Sun Ranch Tourist Commercial district including, but not limited to, bicycle rentals, canoe rentals and movie rentals, etc. Retail sales establishment limited to 1000 square feet.		
Neighborhood Market	P See section 2.12.1000	See Section <u>2.12.1000</u>
Laundry Establishment focusing on providing for needs of guests staying in the cottages or lodging facilities within the Sun Ranch Tourist Commercial district.	₽	Section <u>2.12.1000</u>
Multi use trails and paths.	P	-
Small chapels, ceremonial pavilions and outdoor seating areas. Such uses designed to accommodate occupancies of 300 persons or more shall require a Conditional Use Review.	<del>P/CU</del>	-
Decks, docks and other areas to provide enjoyment of the ponds.	Р	-
Special events/meeting facility, reception hall or community center. Such uses designed to accommodate occupancies of 300 persons or more shall require a Conditional Use Review. Community Centers and similar uses.	P/ <del>CU</del>	-
Cideries, Distilleries, Wineries and Breweries	P See section 2.5.300L	-
RV Park, including caretaker's residence.	P	

#### Table 2.12.2

<b>Development Standard</b>	Tourist Commercial District	Comments/Other Requirements
Minimum Lot Area	Lot size determined by spatial requirements for proposed use and associated landscaping and parking.	
Height Regulations	30 feet	Compliance with the requirements of the Runway Protection Zone is required.
Front Yard Setbacks	New buildings shall be at least 10 feet from property line.	
Side Yard Setbacks	No minimum side yard setback.	The second of th
Rear Yard Setbacks	No minimum side yard setback.	
Lot Coverage	No maximum lot coverage standard but must comply with landscape, parking and circulation standards.	
Buffering	Any outside storage area including trash/recycling receptables shall be buffered by masonry wall, site obscuring fence or other materials compatible with color of primary structures on site.	
Landscaping	A minimum of 10 percent of the gross site area shall be landscaped according to section 3.2 Landscaping and Screening.	



#### 2.12.500 Height Regulations

No building or structure shall be hereafter erected, enlarged or structurally altered to exceed a height of 30 feet.

#### 2.12.600 Setbacks and Buffering

All building setbacks within the Sun Ranch Tourist Commercial district shall be measured from the property line to the building wall or foundation, whichever is less.

Decks and/or perches greater than 30" in height that require a building permit are not exempt from setback standards. Setbacks for decks and porches are measured from the edge of the deck or porch to the property line. The setback standards listed below apply to primary structures as well as accessory structures. A Variance is required in accordance with Chapter 5.1 to modify any setback standard.

#### A. Front Yard Setback

New buildings shall be at least ten feet from the front property line except buildings and structures adjacent to Camp Polk Road or Barclay Drive shall have a minimum of a 20 foot setback from the edge of the right of way.

#### B. Side Yard Setback

There is no minimum side yard setback required except where clear vision standards apply. However, structures adjacent to Camp Polk Road or Barclay Drive shall have a minimum of a 20 foot setback from the edge of the right of way. Buildings shall conform to applicable fire and building codes.

#### C. Rear Yard Setback

There is no minimum rear yard setback required except where clear vision standards apply. However, structures adjacent to Camp Polk Road or Barclay Drive shall have a minimum of a 20 foot setback from the edge of the right of way. Buildings shall conform to applicable fire and building codes.

#### D. Buffering

Any outside storage area (including trash/recycling receptacles) associated with a use on any site shall be buffered by masonry wall, site obscuring fencing or other measures using materials that are compatible with the color and materials of the primary buildings on site.

#### 2.12.700 Lot Coverage



There is no maximum lot coverage requirement, except that complying with other sections of this code (landscape and pedestrian circulation, parking, etc.) may preclude full lot coverage for some land uses.

#### 2.12.800 400 Off-Street Parking

The off-street parking requirements for uses in the Sun Ranch Tourist Commercial district may be satisfied by off-site parking lots or garages shall meet the standards in per Chapter 3.3 – Vehicle and Bicycle Parking. Parking Location and Shared Parking. Parking requirements for uses are established by Chapter 3.3 – Vehicle and Bicycle Parking, of the Sisters Development Code.

#### 2.12.900 Landscape Area Standards

A minimum of 10 percent of the gross site area of proposed developments shall be landscaped according to Chapter 3.2 of the Sisters Development Code.

#### 2.12.1000 Special Standards for Certain Uses

A. Neighborhood Market and Laundry Establishment

A neighborhood market and self-serve laundry establishment shall:

- Be focused on meeting the needs of the Sun Ranch Mixed Use Community residents, workers and guests.
- Such uses shall not operate past 10:00 p.m.
- 3. Structures housing such uses shall be setback from Camp Polk Road and Barclay Drive by at least 50 feet.
- Structures housing such uses shall not exceed 1000 square feet, excluding storerooms.

#### B. Cottages

1. A maximum of 30 cottage units are permitted in the Sun Ranch Tourist Commercial Zone.

#### 2.12.1100 Design Theme

A. All structures proposed within the Sun Ranch Tourist Commercial district shall be consistent with the early 1900's Rural Farm/Ranch House design standards outlined below. Figures 2.12.1100 A and B provide illustrations of examples of architectural styles that are consistent with the theme.

1. Era. Rural farm and ranches of the early 1900s.

- 2. Architecture. Buildings shall be designed to emulate rural farm and ranch outbuildings of the era. Such buildings typically have simple gable and shed roof forms, small pane wood windows and wooden doors.
- 3. Exterior Materials. Rough sawn boards and/or board and batten walls, rough stone and brick. Dimensional composition shingle roofs.
- 4. Roof Pitches. A majority of 8:12 pitched main roof forms, with 6:12 and 4:12 sheds.



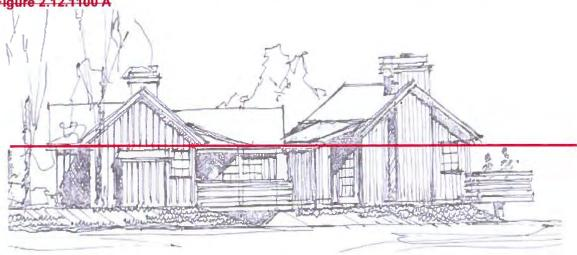
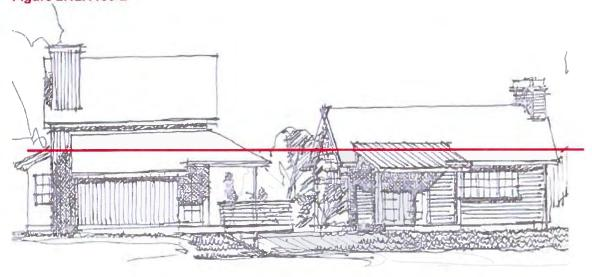


Figure 2.12.1100 B





Addition to Chapter 1.3.300 Meaning of Specific Words and Terms

<u>Lodging establishment</u> - any hotel, motel, resort, building, or structure that is used to provide sleeping accommodations to the public for charge.



# PLANNING COMMISSION Agenda Item Summary

Meeting Date: March 7, 2024 Staff: Martin

Type: Workshop Dept: CDD

Subject: Sun Ranch Tourist Commercial District Text Amendments – File No. TA 24-01

**Action Requested:** Workshop to prepare for the public hearing before the Planning Commission on March 21, 2024. The workshop is for informational purposes only and is not a forum for deliberating the merits of the proposal, but questions may be asked of staff by the Planning Commission for clarification on the proposal

#### **SUMMARY POINTS:**

The Community Development Department has received an application proposing text amendments to Chapters 1.3 and 2.12 of the Sisters Development Code (File No. TA 24-01). The purpose of this workshop is to introduce the proposal to the Planning Commission (Commission) in preparation for a public hearing on March 21, 2024. This staff report includes the following:

- I. APPLICATION
- II. LOCATION
- III. APPLICABLE CRITERIA
- IV. DISTRICT HISTORY AND PURPOSE
- V. SUBSEQUENT LAND USE REVIEW AND APPLICABLE STANDARDS
- VI. PROJECT RECORD
- VII. NEXT STEPS

#### I. APPLICATION

The Applicant, Skidmore Consulting, LLC (Jon Skidmore), on behalf of property owner Lake House Inn, LLC (Ernie Larrabee), filed a land use application for Text Amendments to Sisters Development Code (SDC) Chapter 1.3 - Definitions and Chapter 2.12 - Sun Ranch Tourist Commercial District (Attachment A). The applicant indicates the purpose is to expand and clarify the types of uses allowed in the Sun Ranch Tourist Commercial (TC) District and other edits for consistency with the SDC. Section D (page 3) of the Basic Findings in the attached Application Narrative provides a background of the TC District. Also described are changes in the Sisters community and the tourism industry since the TC District was created that the applicant believe warrant the proposed amendments.

In summary, the proposed text amendments include but are not limited to the following key items:

- Define the term "Lodging Establishment" in Chapter 1.3.
- Update the Purpose statement in Chapter 2.12.
- Add uses permissible in Chapter 2.12 including Lodging Establishment, Hostel, RV Park including Caretaker's Residence, and Park.
- Removal of specifically listed uses that qualify as "Accessory Uses." Examples of this include Saunas, Laundry Establishment, and Multi-use trails and paths."
- Remove special standards for Neighborhood Market, Laundry Establishment, and Cottages.
- Remove the 1900s Rural Farm/Ranch House design theme and by default, implement the City's Western Frontier Architectural Design Theme.
- Changes to the setback requirements.
- Format Chapter 2.12 for consistency with other sections of the SDC.

Staff notes no specific land use proposal is included with these amendments. Any subsequent land use is subject to the land use review process required by the SDC.

In review of the submitted application materials, staff has identified minor inconsistencies with the proposed changes to Chapter 2.12 as specified in Exhibits A and B1 of the application materials. It appears Exhibit A includes preliminary edits and comments and Exhibit B1 is the final product. Staff is coordinating with the applicant to address these inconsistencies and will provide updated information and a detailed overview of the proposed changes at the workshop and public hearing.

#### II. LOCATION

The TC District is located in the northeast portion of the City of Sisters at the intersection of E. Barclay Drive and Camp Polk Road (see Figure 1) and includes the following properties:

- The entirely of:
  - Lot #1: Address: 69013 Camp Polk Road / Tax Map and Lot: 15-10-4 1101
- A portion of:
  - Lot #2: Address: 575 E. Sun Ranch Drive / Tax Map and Lot: 15-10-4BD 1900
  - o Lot #3: Address: Unaddressed / Tax Map and Lot: 15-10-4BD 1901

TA 24-01 2 of 6



Figure 1. TC District and vicinity. (Source: Deschutes DIAL)

The TC District encompasses approximately 6.20 acres and is generally rectangular in shape. Both E. Barclay Drive and Camp Polk Road are classified as collector streets by the City's Transportation System Plan (TSP). Lot #1 is developed with a building in disrepair that was intended for use as a restaurant, but not completed, and previously used as a bed and breakfast along with multiple accessory structures and associated improvements. Lot #2 is developed with a distillery and associated improvements. Lot #3 is undeveloped and located in the Runway Protection Zone associated with the Sisters Eagle Air Airport and, therefore, the types of uses and structures that can be developed on the property is limited.

The property directly west of the southern half of the district is developed with a mini-storage facility. Directly west of the north portion of the district is vacant land within the Runway Protection Zone associated with the Sisters Eagle Airport. The property to the east, across Camp Polk Road, is developed with a single-family dwelling and located outside the city limits of Sisters. The property to the south, across E. Barclay Drive, is vacant and zoned Downtown Commercial.

#### III. APPLICABLE CRITERIA

The Commission review and recommendation must be based on the merits of the project record and findings of whether the proposal complies with the following applicable standards and criteria:

- Sisters Development Code (SDC)<sup>1</sup>:
  - o Chapter 1.3 Definitions
  - Chapter 2.12 Sun Ranch Tourist Commercial District
  - Chapter 4.1 Types of Applications and Review Procedures
  - o Chapter 4.7 Land Use District Map and Text Amendments

<sup>&</sup>lt;sup>1</sup> Sisters Development Code: <a href="https://www.codepublishing.com/OR/Sisters/">https://www.codepublishing.com/OR/Sisters/</a>
TA 24-01

- Sisters Urban Area Comprehensive Plan<sup>2</sup>
- Oregon's Statewide Land Use Goals<sup>3</sup>

The forthcoming staff report for the public hearing will outline and provide analysis of the specific applicable standards and criteria found in each of these chapters.

#### IV. DISTRICT HISTORY AND PURPOSE

The TC District was established along with the Sun Ranch Light Industrial District (a.k.a. North Sisters Business Park) and Sun Ranch Residential District by the City Council on April 26, 2007, via adoption of Ordinances 366 and 267. The proposal to establish these zone districts was applicant initiated through file nos. CP 06-01/CP 06-02/Z 06-01. As specified in SDC 2.12.100, the purpose of the TC District is as follows:

The purpose of the Sun Ranch Tourist Commercial district is to establish landmark lodging, dining, and recreation destinations and gathering places for business travelers, tourists and the residents of the area. The district is for commercial properties in transition areas between residential, light industrial and commercial areas. This district establishes commercial uses to complement adjacent mixed-use light industrial and residential districts. Special design standards apply to create a rural ranch setting separate from, but compatible with, the 1880s Western Frontier Architectural Design Theme. Another purpose of this district is to provide flexibility for expansion of lodging facilities and improve accessory components of the commercial lodging establishment such as meeting facilities, restaurant, bar, neighborhood market, etc.

It is important to note that, while changes to the purpose statement are proposed, the intent of the district to accommodate tourism-oriented uses remains unchanged. Given that this is an applicant-initiated proposal, this is not an opportunity to "overhaul" the district that in a way that is inconsistent with the purpose of the district.

#### V. SUBSEQUENT LAND USE REVIEW AND APPLICABLE STANDARDS

As previously noted, no specific land use proposal is included with these amendments. Any subsequent land use is subject to the applicable review process and development standards of the SDC. All uses are subject to the applicable provisions of the TC District such as setbacks, building height, and other onsite development standards. As indicated in SDC 4.2.200, most of the current and proposed uses permitted in the TC District will also require Site Plan Review and compliance with the following SDC chapters:

Chapter 4.2 - Site Plan Review. Requires review of adequacy of facilities, traffic safety and circulation (vehicle, bicycle, and pedestrian), noise and visual buffering, and conformance with other applicable standards (public works, building, fire, etc.).

4 of 6

<sup>&</sup>lt;sup>2</sup> Sisters Comprehensive Plan: https://www.ci.sisters.or.us/community-development/page/comprehensive-plan

<sup>&</sup>lt;sup>3</sup> Oregon's Statewide Land Use Planning Goals: <a href="https://www.oregon.gov/lcd/OP/Pages/Goals.aspx">https://www.oregon.gov/lcd/OP/Pages/Goals.aspx</a>

• Chapter 3 - Design standards. Requires review of access and circulation (vehicle, bicycle, pedestrian), parking (vehicle, bicycle), landscaping, and public improvements.

It is noteworthy that a prominent amendment included in the proposal is the addition of a Recreational Vehicle (RV) Park as permitted use. Staff notes that, in addition to standards identified above, an RV Park is also subject to the special use standards of SDC 2.15.1700 that include standards for internal roadways, trash receptacles, parking, restrooms, and screening.

#### VI. PROJECT RECORD

The complete record for the project will be formally presented to the Commission in the packet for the March 21st meeting. The record is also available for review at Sisters City Hall and on the project specific page on the City of Sisters webpage.<sup>4</sup> Staff notes the record includes several public comments citing concerns with the development an RV Park in the TC District that appear to be in response to an article in The Nugget Newspaper that included a conceptual plan for an RV Park in relation to the proposed text amendments<sup>5</sup>. While these comments are not explicitly directed at the text amendment proposal and no development is proposed with this application, staff finds the comments relevant for inclusion in the record and consideration.

#### VII. **NEXT STEPS**

Pursuant to SDC 4.1.200(D), the proposal is a legislative matter subject to the Type IV procedures as outlined in SDC 4.1.600. Notice of Public Hearing will be provided in accordance with SDC 4.1.500(B).

The Commission is scheduled to conduct a public hearing on March 21, 2024. The staff report will be prepared in advance of the public hearing and available no less than seven (7) prior to the public hearing. At the conclusion of the public hearing, the Commission will provide a recommendation for consideration by the City Council. The City Council will consider this recommendation and all other record submittals at a public hearing. At the conclusion of the public hearing, the City Council will make a final decision.

#### **ATTACHMENTS**

- Attachment A Application Materials
  - Master Planning Application Form
  - o Title Report
  - Application Narrative
  - Exhibit A Proposed Text Amendment (Track Changes)

5 of 6 TA 24-01

<sup>&</sup>lt;sup>4</sup> Project Webpage: https://www.ci.sisters.or.us/community-development/page/text-amendments-sun-ranch-touristcommercial-district-%C2%A0

<sup>&</sup>lt;sup>5</sup> Bartlett, B. (2024, February 6). Historic Conklin Guest House may have a future. *The Nugget Newspaper*. https://www.nuggetnews.com

- o Exhibit B1 Proposed Text Amendments Chapter 2.12 TC District (Clean)
- o Exhibit B2 Proposed Text Amendments Chapter 1.3 Definitions (Clean)
- o Exhibit C Neighborhood Meeting Notice Draft and Sign In Sheet
- o Exhibit D RV Industry Association (RVIA Oregon Annual Impact
- o Exhibit E Sisters Visitor Opportunity Study
- o Exhibit F Lancaster Mobley Trip Generation and Transportation Planning Rule Analysis

TA 24-01 6 of 6

520 E. Cascade Avenue   PO Box 39 - S	isters, Or 97759   ph. (541) 549-6022   <u>ww</u>	w.ci.sisters.or.us			
☐ Accessory Dwelling	Lot Consolidation	☐ Re-plat			
☐ Annexation (III/IV)	☐ Lot Line Adjustment	Short Term Rental			
☐ Appeal	☐ Lot of Record Verification	☐ Site Plan Review			
Code Text Amendment	☐ Master Plan	Subdivision			
Comp. Plan Amendment	☐ Minor Conditional Use	☐ Temporary Use Permit			
Conditional Use Permit	☐ Minor/Major Variance	☐ Time Extension			
☐ Final Plat Review	☐ Modification	☐ Zone Change			
Home Occupation	Partition	Other Text Amendment			
unlicent information					
	orrespondence and contact from the City unless other				
Skidmore Consulting, LLC		Jon Skidmore			
Name		Phone			
211 NW Wilmington Ave, I	Bend, OR 97703	jonski826@gmail.com			
Address	Email				
Property Owner Information					
Lake House Inn, LLC	Ernie Larrabee				
lame 160 S. Oak Street #147	Phone ernest@larrabeeroofing.com				
Address		Email			
Property Information					
69013 Camp Polk Road		4.61 Acres			
Address		Property Size (Acres or Square Feet)			
15-10-04, Tax lot 1101					
ax Lot Number(s)					
Sun Ranch Tourist Commercial	Commercial				
existing Zoning of Property	Comprehensive Plan Designation				
Describe Project/Request: A series	of text amendments are req	uested for the Sun Ranch			
Tourist Commercial Zoning	g District to expand the type	s of uses permissible on site			
clarify uses permissible, a	nd edit for consistency with	Sisters Development Code.			
Applicant Signature:	Quoe	Date: 0//19/24			
Property Owner Signature:	Lanales	Date: 1/16/24			
Office Use Only		A P			
ate Received: 1/25/24	File No.: TA 24-01	Check No. 1296/549			
ate neceived.	Amount Paid: 4500.				

Use this table to determine the documents/maps needed to complete your application package. Incomplete application packets will delay the	Fee	Analysis		ons				ort			lan	uc			БL	c
x – Information is required, O – Other Information may be required, SEE PLANNING STAFF	Application & Filing	Burden of Proof / Needs Analysis	Other Studies	Existing Site Conditions	Proposed Site Plan	Elevations	Floor Plans	Preliminary Title Report	Tentative Plat	Landscape Plan	Drainage / Grading Plan	Letter of Authorization	Legal Description	Dark Skies Lighting	PDFs of Each Drawing	Refer to Code section
Annexation	X	X	0					Х				X	X			X
Appeal	Χ	X	Х							(m. project)	(		I COLUM	Production of	Tana kan	X
Code Interpretation	Х	X														X
Code Text Amendment	X	X	0				7-1	programme and				4				X
Comp. Plan Amend.	X	X	0											<u>G</u>	1011	X
Conditional Use Permit	Χ	Х	0	Х	X	Х	Х	Х		Х	Х	X	0	And and a second	Х	X
Development Review	X	X		X	X	0	0	X	177			X		Y(e)	0	X
Flood Plain Review	X	X	36.11	X	X	No.	1-11	X			762	X		No.	Х	X
Home Occupation Permit	X	No.		Х	X	Х	X	X			0	X			X	X
Lot Line Adjustment	Х	Х						Х	Х			X	Х		Х	X
Lot Consolidation	X	X						Х	X			X	Х	1-11	X	X
Master Plan Development	Χ	Х	0	X	X	0	0	X	Х	Х	X	Χ	Х	12 mm c	Х	X
Partition	X	X	0	Х	X			X	Х		V 4	X			X	Х
Replat	Χ	Х	0	Х	X			Х	Х		h 11 ( - 11	X		1	Х	X
Site Plan Review	X	X	0	X	X	Х	Х	X		X	X	X	Х	X	X	Х
Subdivision	Х	X	0	Х	X			Х	Х			X			Х	X
Temporary Use Permit	X	X	0	х	Х	0	0	х		1		X	J.	4,3	X	Х
Time Extension	Х										10.2	0	1, , =			X
Variance	Х	X	0	Х	X	0	0	Х	0	0	0	X			Х	X
Zone Change	Х	Х	0					Х				Х				Х
Accessory Dwelling	X	X	0	х	X	X	X	X				0	-	X	Х	X

### **Application Requirements**

	ral copies upon staff's request.
	APPLICATION (one copy) with FEE. Note: Please refer to fee schedule.
	<b>PDF's OF EACH DRAWING</b> . PDF's of all application materials listed in this section shall be provided at the time of application.
	<b>BURDEN OF PROOF</b> or <b>NEEDS ANALYSIS</b> . Scope of this document will vary according to the complexity of the Code Standards and Criteria that are used to review each application. Burden of proof shall include references to <u>all</u> applicable code sections. Questions regarding which code sections apply shall be directed to the Community Development Department staff.
	<b>OTHER STUDIES</b> . Other studies, such as a Traffic Study, Impact Study or Soils Study may be required by the Community Development Director or designee according to the applicant's request. If required, the specific requirements needed by the City will be identified clearly/in writing, and within 30 days from the date the application is submitted to the City.
	SITE PLAN (Existing Conditions). One (1) 18 x 24-inch minimum site plan and one (1) 11 x 17 reduction of the site plan.
	SITE PLAN (Proposed Project). One (1) 18 x 24-inch minimum site plan and one (1) 11 x 17 reduction of the site plan.
	<b>ELEVATIONS</b> . One (1) 18 x 24 inch minimum elevation drawing, and one (1) 11 x 17 reduction of the elevation drawings.
	FLOOR PLANS. One (1) 18 x 24 inch minimum floorplan drawing, and one (1) 11 x 17 reduction of the floorplan drawings.
	<b>PRELIMINARY TITLE REPORT</b> . A preliminary title report, subdivision guarantee, deed or equivalent documentation not older than six (6) months which shows any and all easements affecting the project site. Note: this document must disclose easements recorded on the subject property, or it will not be accepted as meeting the submittal criteria.
	<b>TENTATIVE PLAT</b> . One (1) copy of a tentative subdivision or parcel plat; $18 \times 24$ inches minimum. One (1) $11 \times 17$ reduced copy of the subdivision or partition plat shall also be provided.
	LANDSCAPE PLAN. One (1) 18 x 24-inch minimum landscape plan and one (1) 11 x 17 reduction of the landscape plan. Plan shall show tree / plant specie(s), coverage and sizes at time of planting, and approximate / type of irrigation system(s) to be used. Significant trees (8" or greater DBH) shall be mapped and identified for preservation or removal.
	<b>GRADING AND DRAINAGE PLAN</b> . One (1) 18 x 24-inch minimum grading / drainage plans and one (1) 11 x 17 reduced version. Plan shall show on-site water retention, and shall be engineered to a 10 year / 24 hour event.
	<b>LETTER OF AUTHORIZATION</b> . A letter signed by the property owner and containing the original signature which authorizes an agent or representative to act in the behalf of the owner during the planning review process.
	<b>LEGAL DESCRIPTION</b> . A legal description of the entire project site (metes and bounds; subdivision or comparable acceptable legal description).
	<b>DARK SKIES LIGHTING</b> . A cut-sheet and/or photometric study identifying any exterior lighting fixtures to be installed for the development. The information will be evaluated for compliance with the Dark Skies Ordinance (SDC 2.15.2400).

Ver. 06/02/2022



RECEIVED

JAN 2 5 2024

CITY OF SISTERS

220 S Pine Street, Suite 102, Sisters, OR 97759 (541)548-9180 FAX (541)588-6601

#### PRELIMINARY REPORT

ESCROW OFFICER: Tiana L. VanLanduyt

tvanlanduyt@westerntitle.com

541-548-9182

**ORDER NO.:** WT0145313

Revision 4-update taxes, add tax

account

TITLE OFFICER:

Sally Rust-Campbell

TO: Western Title & Escrow Company 220 S Pine Street, Suite 102

Sisters, OR 97759

ESCROW LICENSE NO.: 201110072 OWNER/SELLER: Sun Ranch Inn LLC BUYER/BORROWER: Lake House Inn, LLC

PROPERTY ADDRESS: 69013 Camp Polk Rd., Sisters, OR 97759

EFFECTIVE DATE: November 6, 2017, 05:00 PM

1. THE POLICY AND ENDORSEMENTS TO BE ISSUED AND THE RELATED CHARGES ARE:

	<b>AMOUNT</b>	PREMIUM
ALTA Owner's Policy 2006	\$ 1,425,000.00	\$ 2,738.00
Owner's Standard		
Proposed Insured: Lake House Inn, LLC		
ALTA Loan Policy 2006	\$ 1,282,500.00	\$ 100.00
Standard Lender's		
Proposed Insured: Dutch Pacific Properties Limited Partnership		
Government Lien Search		\$ 25.00

2. THE ESTATE OR INTEREST IN THE LAND HEREINAFTER DESCRIBED OR REFERRED TO COVERED BY THIS REPORT IS:

Fee Simple

TITLE TO SAID ESTATE OR INTEREST AT THE DATE HEREOF IS VESTED IN:

Sun Ranch Inn LLC, an Oregon limited liability company

4. THE LAND REFERRED TO IN THIS REPORT IS SITUATED IN THE COUNTY OF DESCHUTES, STATE OF OREGON, AND IS DESCRIBED AS FOLLOWS:

SEE EXHIBIT "A" ATTACHED HERETO AND MADE A PART HEREOF

Order No.: WT0145313 Revision 4-update taxes, add tax account

## **EXHIBIT "A"**Legal Description

A portion of the Southeast quarter of the Northwest quarter (SE1/4 NW1/4) and a portion of the Northeast Quarter of the Southwest Quarter (NE1/4 SW1/4) of Section Four (4), Township Fifteen (15) South, Range (10) East of the Willamette Meridian, Deschutes County, Oregon, described as follows:

Beginning at the center of Section Four (4); thence South 00° 05' 01" East, 329.94 feet; thence South 89° 49' 54" West, 396.08 feet; thence North 00° 05' 01" West, 329.94 feet; thence North 89° 49' 54" East, 33.65 feet; thence North 00° 05' 01" West, 240.38 feet; thence North 89° 49' 54" East, 362.43 feet; thence South 00° 05' 01" East, 240.38 feet to the Point of Beginning.

Order No.: WT0145313 Revision 4-update taxes, add tax account

AS OF THE DATE OF THIS REPORT, ITEMS TO BE CONSIDERED AND EXCEPTIONS TO COVERAGE IN ADDITION TO THE PRINTED EXCEPTIONS AND EXCLUSIONS IN THE POLICY FORM WOULD BE AS **FOLLOWS:** 

#### **GENERAL EXCEPTIONS:**

- Taxes or assessments which are not shown as existing liens by the records of any taxing authority that 1. levies taxes or assessments on real property or by the Public Records; proceedings by a public agency which may result in taxes or assessments, or notices of such proceedings, whether or not shown by the records of such agency or by the Public Records.
- 2. Any facts, rights, interests or claims, which are not shown by the Public Records but which could be ascertained by an inspection of the Land or by making inquiry of persons in possession thereof.
- Easements, or claims of easement, which are not shown by the Public Records; reservations or 3. exceptions in patents or in Acts authorizing the issuance thereof; water rights, claims or title to water.
- Any encroachment (of existing improvements located on the Land onto adjoining land or of existing 4. improvements located on adjoining land onto the subject Land), encumbrance, violation, variation or adverse circumstance affecting the Title that would be disclosed by an accurate and complete land survey of the subject Land.
- 5. Any lien or right to a lien for services, labor, material, equipment rental or workers compensation heretofore or hereafter furnished, imposed by law and not shown by the Public Records.

#### SPECIFIC ITEMS AND EXCEPTIONS:

Note: Property taxes for the fiscal year shown below are paid in full. 6.

Fiscal Year:

2017-2018

Amount:

\$3,766,63

Levy Code:

6001

Account No.:

142999

Map No.:

1510040001101

Note: Property taxes for the fiscal year shown below are paid in full.

Fiscal Year:

2017-2018

Amount:

\$1,771.57

Levy Code:

6045

Account No.:

243693

Map No.:

1510040001101

Prior to close of escrow, please contact the Tax Collector's Office to confirm all amounts owing, including current fiscal year taxes, supplemental taxes, escaped assessments and any delinquencies.

- [Intentionally Deleted] 7.
- Regulations, including levies, liens, assessments, water and irrigation rights and easements for ditches 8. and canals of the Three Sisters Irrigation District.

Order No.: WT0145313 Revision 4-update taxes, add tax account

9. Easement(s) shown below and rights incidental thereto, as granted in a document:

Granted to:

State of Oregon acting by and through the State Board of Aeronautics

Recording Date:

June 29, 1967

Recording No:

154-14

Terms, provisions and conditions, including, but not limited to, maintenance provisions, and a covenant to 10. share the costs of maintenance, contained in Easement

Recording Date:

November 19, 1987

Recording No.:

154-2881

11. Note: Well Ownership Identification Form containing a Well Identification Number and other information. This informational note will not appear in the title insurance policy as this recorded form is not a matter within the scope of policy coverages.

Recording Date: 09/13/1999 Recording No.: 99-44043

12. Easement(s) shown below and rights incidental thereto, as granted in a document:

Granted to:

State of Oregon, by and through its Department of Transportation

Recording Date:

November 8, 2012

Recording No:

2012-044959

Utility Reimbursement Agreement, including the terms and provisions thereof, 13.

Recording Date:

April 25, 2014

Recording No.:

2014-12627

14. Utility Reimbursement Agreement, including the terms and provisions thereof,

Recording Date:

April 25, 2014

Recording No.:

2014-12628

15. Shared Well Use Agreement and Access Easement,

Recording Date:

July 1, 2015

Recording No.:

2015-026612

Re-Recording Date: October 28, 2015

Recording No.:

2015-044307

- 16. Existing leases and tenancies, if any, and any interests that may appear upon examination of such leases.
- The Company will require an ALTA/ACSM LAND TITLE SURVEY. If the owner of the Land the subject of 17. this transaction is in possession of a current ALTA/ACSM LAND TITLE SURVEY, the Company will require that said survey be submitted for review and approval; otherwise, a new survey, satisfactory to the Company, must be prepared by a licensed land surveyor and supplied to the Company prior to the close of escrow.

The Company reserves the right to add additional items or make further requirements after review of the requested documentation.

Order No.: WT0145313
Revision 4-update taxes, add tax account

18. The Company will require the following documents for review prior to the issuance of any title insurance predicated upon a conveyance or encumbrance from the entity named below.

Limited Liability Company: Sun Ranch Inn

- a. A copy of its operating agreement, if any, and any and all amendments, supplements and/or modifications thereto, certified by the appropriate manager or member.
- b. If a domestic Limited Liability Company, a copy of its Articles of Organization and all amendment thereto with the appropriate filing stamps.
- c. If the Limited Liability Company is member-managed a full and complete current list of members certified by the appropriate manager or member.
- d. A current dated certificate of good standing from the proper governmental authority of the state in which the entity was created
- e. If less than all members, or managers, as appropriate, will be executing the closing documents, furnish evidence of the authority of those signing.

The Company reserves the right to add additional items or make further requirements after review of the requested documentation.

Notice: Please be aware that due to the conflict between federal and state laws concerning the cultivation, distribution, manufacture or sale of marijuana, the Company is not able to close or insure any transaction involving Land that is associated with these activities.

- A. In addition to the standard policy exceptions, the exceptions enumerated above shall appear on the final 2006 ALTA Policy unless removed prior to issuance.
- B. Note: There are NO conveyances affecting said Land recorded within 24 months of the date of this report.
- C. Note: There are no matters against the party(ies) shown below which would appear as exceptions to coverage in a title insurance product:

Parties: Lake House Inn, LLC

Order No.: WT0145313 Revision 4-update taxes, add tax account

The Company will require the following documents for review prior to the issuance of any title insurance D. predicated upon a conveyance or encumbrance from the entity named below.

Limited Liability Company: Lake House Inn, LLC

- a. A copy of its operating agreement, if any, and any and all amendments, supplements and/or modifications thereto, certified by the appropriate manager or member.
- b. If a domestic Limited Liability Company, a copy of its Articles of Organization and all amendment thereto with the appropriate filing stamps.
- c. If the Limited Liability Company is member-managed a full and complete current list of members certified by the appropriate manager or member.
- d. A current dated certificate of good standing from the proper governmental authority of the state in which the entity was created
- e. If less than all members, or managers, as appropriate, will be executing the closing documents, furnish evidence of the authority of those signing.

The Company reserves the right to add additional items or make further requirements after review of the requested documentation.

Note: In the event title to said Land is acquired by the party(s) named below, the policy(s), when issued, E. will show the following additional item(s) in Schedule B, unless disposed of to the satisfaction of the Company:

Party(s):

Ernest Larrabee and Amy Renae Larrabee

A tax lien for the amount shown and any other amounts due, in favor of the United States of America, assessed by the District Director of Internal Revenue.

Federal Serial No.: 280541517

Taxpayer:

Ernest and Amy Larrabee

Amount:

\$112,758.40

Recording Date:

October 10, 2017

Recording No:

2017-40387

- THE FOLLOWING NOTICE IS REQUIRED BY STATE LAW: YOU WILL BE REVIEWING, APPROVING F. AND SIGNING IMPORTANT DOCUMENTS AT CLOSING. LEGAL CONSEQUENCES FOLLOW FROM THE SELECTION AND USE OF THESE DOCUMENTS. YOU MAY CONSULT AN ATTORNEY ABOUT THESE DOCUMENTS. YOU SHOULD CONSULT AN ATTORNEY IF YOU HAVE QUESTIONS OR CONCERNS ABOUT THE TRANSACTION OR ABOUT THE DOCUMENTS. IF YOU WISH TO REVIEW TRANSACTION DOCUMENTS THAT YOU HAVE NOT SEEN, PLEASE CONTACT THE ESCROW AGENT.
- Note: This map/plat is being furnished as an aid in locating the herein described Land in relation to G. adjoining streets, natural boundaries and other land. Except to the extent a policy of title insurance is expressly modified by endorsement, if any, the Company does not insure dimensions, distances or acreage shown thereon.

Order No.: WT0145313 Revision 4-update taxes, add tax account

H. Note: Recording charge per document for:
 Deschutes County - \$53.00 for the first page, \$5.00 for each additional page

E-recording fee is an additional \$5.00 per document

Send Recording Packages to:

Western Title & Escrow Company Attention: Recording 360 SW Bond, Suite 100 Bend, OR 97702

Email: desrecording@westerntitle.com

# IN A MATTER BEFORE THE CITY OF SISTERS COMMUNITY DEVELOPMENT DEPARTMENT SUN RANCH TOURIST COMMERCIAL ZONE TEXT AMENDMENT REQUEST APPLICATION NARRATIVE

**Property** 

Lake House Inn

Owner/Applicant

160 S. Oak Street #147

Sisters, OR 97759

**Applicant's** 

Skidmore Consulting, LLC

**Planning** 

Jon Skidmore

Consultant

211 NW Wilmington Ave.

Bend, OR 97703

jonski826@gmail.com

**Applicant's** 

Jennifer Bass Landscape Architecture

Landscape

2985 NE Worthington Ct.

Architect

Bend, OR 97701 541.241.6687 www.jb-la.com

Applicant's

**Lancaster Mobley Engineering** 

Transportation

Melissa Webb

**Engineer** 

321 SW 4th Avenue, Suite 400

Portland, OR 97204

**Applicant's Civil** 

Ashley & Vance Engineering

**Engineer** 

Jack Mitchell, PE 33 NW Franklin Ave. Bend, OR 97703

**Subject Property** 

69013 Camp Polk Road, Sisters, OR 97759 (Township 15 South, Range 10

East, Section 04, Tax lot 1101)

Proposal:

Applicant requests approval for a Development Code Text Amendment to

section 2.12 of the Sisters Development Code (Sun Ranch Tourist

Commercial District) and section 1.3 of the Sisters Development Code to

add a new term (Lodging Establishment).

#### I. APPLICABLE REVIEW CRITERIA:

The following laws provide the relevant approval criteria for the City's review of this application:

#### The City of Sisters Comprehensive Plan

Section 1 – Public Involvement

Section 2 – Land Use

Section 8 – Economy

City of Sisters Economic Opportunities Analysis

#### The City of Sisters Development Code (SDC)

Chapter 1.3, Definitions

Chapter 2.12, Sun Ranch Tourist Commercial

Chapter 4.1.600, Type IV Procedure (Legislative)

Chapter 4.7, Land Use District Map and Text Amendments

#### II. BASIC FINDINGS:

- **A. LOCATION:** The subject property is located 69013 Camp Polk Road on the northeast side of the city of Sisters. It is located at the northwest corner of Camp Polk Road and E. Barclay Avenue.
- **B. ZONING AND PLAN DESIGNATION:** The property is designated Commercial on the City's Comprehensive Plan map and zoned Sun Ranch Tourist Commercial (SRTC) per the City's zoning map and development code.
- **C. SITE DESCRIPTION:** The Sun Ranch Tourist Commercial Zone applies to roughly 6.20 acres of property described as:
  - 15-10-04, Tax lot 1101 (69013 Camp Polk Road)
  - The southern 100+/- feet of tax lot 1900 on Map 15-10-04BD (575 E Sun Ranch Drive)
  - The southern 100+/- feet of tax lot 1901 on Map 15-10-04BD (No address)

The property owned by the applicant is roughly 4.61 acres in size and is generally rectangular in shape with the longer sides running in a north/south direction. The property is bound by E. Barclay Drive on the south and Camp Polk Road on the east. E. Barclay Drive is classified as a collector by the City's Transportation System Plan (TSP). Camp Polk Road is also classified as a collector street by the TSP.

The property directly west on the southern half of the subject property is developed with a mini-storage facility (Sisters Self Storage). Directly west of the north portion of the property is vacant land within the Runway Protection Zone associated with the Sisters Eagle Airport. The lot directly north of the property is developed with a distillery business (Cascade Street

Distillery). The southern 100 feet of those two properties are within the Sun Ranch Tourist Commercial zoning district.

The property has an existing house on it that is in a state of disrepair. According to the Deschutes County Tax Assessor's office, it is 4067 square feet. That building has sat in a state of disrepair for more than 15 years and can't be remodeled in an economically feasible manner.

There are three other accessory buildings on site ranging in size from 80 to 440 square feet that are in various states of disrepair. A well house is on the western side of the property. The site once had two irrigation ponds on the north and south sides of the property which is evident from review of aerial photographs or walking the property. The property has certificated water rights for 4.95 acres per Permit G-13441 that will be used to irrigate landscaping and potentially for water features, such as ponds, on site.

The structures onsite will likely be torn down in preparation for a new development proposal. The existing structures will need to be demolished to assure safe use of the site for various anticipated future uses.

The lot is generally level, except for the areas where ponds once were. The southern frontage and the south half of the western property line is lined with arborvitaes. There are several mature conifer and deciduous trees scattered throughout the property. The ground cover consists of a variety of grasses, shrubs and brushes. A white fence runs along the eastern and southern property lines.

**D. BACKGROUND:** The subject property enjoys a long history in the Sisters community. The site once had a schoolhouse on it. The old residential structure onsite was originally constructed in 1947. That house was used as the home of the Hitchcock family and then the Conklin family. The house was used as a bed and breakfast from the 1980s through the early 2000s.

In 2004/2005, the previous owner of the subject property purchased this property and the 35+/- acres adjacent to the north and west. That owner worked with the City to create the Sun Ranch Industrial Park, Sun Ranch Residential District, and the Sun Ranch Tourist Commercial zone. These zoning districts were planned cohesively to leverage uses within the various districts for the benefit of residents and workers within those districts. For instance, the industrial district was planned to provide jobs for people who may live in the residential district. The Tourist Commercial district was planned to provide amenities such as eating and drinking establishments or overnight accommodations for the benefit of the residents of the residential zone or workers in the industrial park. That interplay is still very much a goal for the subject property. The zone was also planned to invite tourists as well as other Sisters community members t. The proposed text amendments seek to expand and clarify the permissible uses on site with those objectives in mind.

The SRTC district was created around a specific vision for the property. The uses permissible were tightly tailored to that vision. From 2004 through 2007, the previous owner worked with the city to create the entirety of the Sun Ranch concept. The bed and breakfast structure was meant to be a centerpiece of the SRTC zone. Remodeling of the bed and breakfast commenced to house a high-end restaurant about 2006/2007. The restaurateur that was heading the effort abandoned the project. The structure that was mid-renovation has sat unfinished since that time and is boarded up for safety reasons.

The vision for the SRTC zone in the mid-2000s is outdated at this point. Sisters was a different place at the time that the TC zoning district was created. For instance, Five Pine was still in initial phases of development. The housing stock in Sisters was extremely limited. There were fewer eating and drinking establishments in Sisters.

In 2007, the population of Sisters was 1,825 per the Portland State University Population Research Center <u>statistics</u>. PSU's Population Research Center <u>estimates</u> that the population of Sisters in 2025 will be 3,890. Since the economic recovery following the Great Recession, the Sun Ranch area has developed with a variety of businesses and residential units. This reality creates an opportunity to create a set of regulations that permit various uses in keeping with the intent of attracting tourists and locals alike. The vision for the property still includes overnight accommodations and food & beverage establishments but in different forms. This new vision includes higher end RV spaces that cater to the "vanlife" market and things like food carts, a tap house, corn hole, pickleball, small concert stage and other items that attract local and tourist visitors.

Currently, the purpose of the TC zone is:

"The purpose of the Sun Ranch Tourist Commercial district is to establish landmark lodging, dining, and recreation destinations and gathering places for business travelers, tourists and the residents of the area. The district is for commercial properties in transition areas between residential, light industrial and commercial areas. This district establishes commercial uses to complement adjacent mixed-use light industrial and residential districts. Special design standards apply to create a rural ranch setting separate from, but compatible with, the 1880s Western Frontier Architectural Design Theme. Another purpose of this district is to provide flexibility for expansion of lodging facilities and improve accessory components of the commercial lodging establishment such as meeting facilities, restaurant, bar, neighborhood market, etc."

The proposed, new language still aims to provide various tourism related uses to attract locals and tourists and to provide community gathering spaces.

"The purpose of the Sun Ranch Tourist Commercial district is to establish a variety of uses associated with tourism such as options for overnight accommodations, dining, entertainment, and recreation and to provide gathering space and uses that attract business travelers, tourists and members of the Sisters community alike."

Uses such as cabins for overnight rental are not as high in demand as other types of overnight accommodation. Food carts, tap rooms and recreational opportunities create places where people gather. The proposed text amendments seek to expand and clarify the types of uses on site but still honor the purpose of the district in its relationship to the community and the traveling public. Further, based on feedback from City staff, the proposed text amendments will put the SRTC zoning district into a format that is more consistent with the rest of the Sisters Development Code.

E. PROPOSAL: The applicant seeks approval of a series of text amendments to the existing SRTC zoning district (Chapter 2.12) and Chapter 1.3 of the Sisters Development Code. Some of the proposed amendments are based on staff feedback to gain consistency between the SRTC and the other sections of the Sisters Development Code (SDC). However, the majority of the text amendments proposed are geared towards expanding and clarifying the types of uses permitted on site. These uses provide the ability to serve the needs of the local community and serve the needs of travelers to Sisters. This has always been, and will continue to be, the focus and intent of the SRTC.

The proposed text amendments include but are not limited to the following key items:

- Define the term "Lodging Establishment" in Chapter 1.3 of the SDC.
- Update the Purpose Statement in Chapter 2.12 (SRTC).
- Add uses permissible in Chapter 2.12 (SRTC) including Hostel, RV Park including caretaker's residence, and Park.
- In consultation with City staff, remove many listed uses in the current SRTC as those
  uses would qualify as "Accessory uses." Examples of this include "Saunas", "Laundry
  establishment focusing on providing for the needs of guests", and "Multi-use trails
  and paths."
- Remove special standards for neighborhood market, laundry establishment and cottages.
- Remove the 1900s Rural Farm/Ranch House design theme and by default, implement the City's Western Frontier Architectural Design Theme.
- Format the SRTC in a manner more like the rest of the SDC including introduction of a table format for development requirements.

#### III. ANALYSIS & CONCLUSIONS:

**Sisters Development Code:** 

**Chapter 4.7 – Land Use District Map and Text Amendments** 

#### 4.7.100 Purpose

The purpose of this Chapter is to provide standards and procedures for legislative and quasi-judicial amendments to this Code and the Land Use District map. These amendments will be referred to as "map and text amendments." Amendments may be necessary from time to time to reflect changing community conditions, needs and desires, to correct mistakes, or to address changes in the law.

#### 4.7.200 Legislative Amendments

Legislative amendments are policy decisions made by City Council. They are reviewed using the Type IV procedure in Chapter 4.1, Section 600 and shall conform to Section 4.7.600, as applicable.

**RESPONSE:** The text amendments are proposed for some of the reasons listed in the purpose statement above in Section 4.7.100 – changing community conditions, needs and desires. This is detailed further below in this narrative. The proposed text amendments are considered Legislative in nature as the amendments will impact the entirety of the Sun Ranch Tourist Commercial Zone and the entirety of the city with the proposed definition of "Lodging establishment." As such, the narrative addresses the criteria for the Type IV procedure found in Chapter 4.1.600. Section 4.7.600 is addressed below and in more detail addressing the criteria related to the Transportation Planning Rule in Chapter 4.1.600. Exhibit F is the Trip Generation and Transportation Planning Rule Analysis memo from Lancaster Mobley Engineers.

The proposed text amendments to the SRTC zone are attached as Exhibit A which is the track changes version, and Exhibit B provides a clean version of the proposed changes.

#### 4.7.600 Transportation Planning Rule Compliance

- A. When a development application includes a proposed comprehensive plan amendment or land use district change, the proposal shall be reviewed by the City to determine whether it significantly affects a transportation facility, in accordance with Oregon Administrative Rule (OAR) 660-012-0060. Significant means the proposal would:
  - 1. Change the functional classification of an existing or planned transportation facility. This would occur, for example, when a proposal is projected to cause future traffic to exceed the capacity of "collector" street classification, requiring a change in the classification to an "arterial" street, as identified by the Transportation System Plan; or
  - 2. Change the standards implementing a functional classification system; or
  - 3. Allow types or levels of land use that would result in levels of travel or access what are inconsistent with the functional classification of a transportation facility; or

- 4. The effect of the proposal would reduce the performance standards of a public utility or facility below the minimum acceptable level identified in the Transportation System Plan.
- B. Amendments to the Comprehensive Plan and land use standards which significantly affect a transportation facility shall assure that allowed land uses are consistent with the function, capacity, and level of service of the facility identified in the Transportation System Plan. This shall be accomplished by one of the following:
  - 1. Limiting allowed land uses to be consistent with the planned function of the transportation facility; or
  - 2. Amending the Transportation System Plan to ensure that existing, improved, or new transportation facilities are adequate to support the proposed land uses consistent with the requirement of the Transportation Planning Rule; or,
  - 3. Altering land use designations, densities, or design requirements to reduce demand for automobile travel and meet travel needs through other modes of transportation.

**RESPONSE:** The applicant's transportation engineer, Melissa Webb, PE with Lancaster Mobley Engineers provided a memo that analyses the trip generation from the proposed text amendments and addresses the Transportation Planning Rule (Exhibit F). This is further explained in the response to the criteria related to the Transportation Planning Rule in 4.1.600 below. Generally, what the memo explains is that the proposed new uses do not generate the volume of trips that would "significantly affect" the transportation system per OAR 660-012-0060.

The analysis compares the reasonable worse case scenarios from a trip generation standpoint comparing the trips that result from developing the property relying on the existing zoning allowances to trips resulting from the proposed new uses for the site (RV Park and Park). The analysis found that the trip generation potential from the existing zoning district language would produce a much higher volume of trips than the trips produced if the site were developed exclusively with the proposed new uses. Therefore, the proposed amendments do not adversely affect the City's transportation facilities.

#### Chapter 4.1 – Types of Applications and Review Procedures

#### 4.1.100 Purpose

The purpose of this chapter is to establish standard decision-making procedures that will enable the City, the applicant, and the public to reasonably review applications and participate in the local decision-making process in a timely and effective way.

#### 4.1.200 Description of Permit/Decision-Making Procedures

All land use and development permit applications, except building permits, shall be decided by using the procedures contained in this Chapter. General provisions for all permits are contained in Section 4.1.700. Specific procedures for certain types of permits are contained in Section 4.1.200 through 4.1.600. The procedure "type" assigned to each permit governs the decision-making process for that permit. There are four types of permit/decision-making procedures: Type I, II, III, and IV. These procedures are described in subsections A-D below. In addition, Table 4.1.200 lists all of the City's land use and development applications and their required permit procedure(s).

D. <u>Type IV Procedure (Legislative)</u>. Type IV procedures apply to legislative matters. Legislative matters involve the creation, revision, or large-scale implementation of public policy (e.g., adoption of land use regulations, zone changes, and comprehensive plan amendments which apply to entire districts). Type IV matters are considered initially by the Planning Commission with final decisions made by the City Council and appeals possible to the Oregon Land Use Board of Appeals.

**RESPONSE:** The applicant proposes text amendments to the SRTC zone and Chapter 1.3 (Definitions) of the City's Development Code. Again, the proposed text amendments include but are not limited to the following key items:

- Define the term "Lodging Establishment" in Chapter 1.3 of the SDC.
- Update the Purpose Statement in Chapter 2.12 (SRTC).
- Add uses permissible in Chapter 2.12 (SRTC) including Hostel, RV Park including caretaker's residence, and Park.
- In consultation with City staff, remove many listed uses in the current SRTC as those
  uses would qualify as "Accessory uses." Examples of this include "Saunas", "Laundry
  establishment focusing on providing for the needs of guests", and "Multi-use trails
  and paths."
- Remove special standards for neighborhood market, laundry establishment and cottages.
- Remove the 1900s Rural Farm/Ranch House design theme and by default, implement the City's Western Frontier Architectural Design Theme.
- Format the SRTC in a manner more like the rest of the SDC including introduction of a table format for development requirements.

The proposed text amendments to the SRTC district, if approved will apply to the entire zoning district. The proposed new definition for "Lodging establishment" will apply citywide. Therefore, this proposal is legislative in nature and will be reviewed through the City's Type IV procedures. The specific language proposed for the SRTC can be reviewed in Exhibits A (track changes version) and B (clean version).

**Chapter 4.1.600, Type IV Procedure (Legislative)** 

A. Application requirements. See 4.1.700.

**RESPONSE:** As mentioned above, the proposed text amendments will be implemented through the entirety of the SRTC zoning district and the proposed new term "Lodging Establishment" will apply citywide. Therefore, this application is a legislative amendment despite the relatively small area impacted by the change. Section 4.1.700 of the Sisters Development Code primarily details the required materials for submittal for such a proposal. The applicant has conferred with staff and has submitted the required materials. Per section 4.1.700(D), the applicant's consultants met with City staff for pre-application meeting on November 14, 2023.

Sections  $4.1.600 \, B - D$  provide the detail for required hearings for the Legislative procedure, notice requirements for hearings, and other related items. Sections  $4.1.600 \, F - J$  provide detail on the required process and decision-making actions of the Planning Commission and the City Council. These sections do not contain approval criteria. The approval criteria to address for the proposed text amendment application are found in section 4.1.600E and these are addressed below.

- E. <u>Decision-Making Considerations</u>. The recommendation by the Planning Commission and the decision by the City Council shall be based on consideration of the following factors:
  - 1. Approval of the request is consistent with the Statewide Planning Goals;

**FINDING:** The proposed text amendments to the SDC, primarily concern the types of uses permissible within the SRTC zone and more specifically, on the subject property so that the property is positioned to develop the types of uses in demand by the traveling public and locals in Sisters. The amendment also proposes a new definition for "Lodging establishment."

These changes primarily concern the following Statewide Planning Goals:

Goal 1 - Citizen Involvement

Goal 2 – Land Use Planning

Goal 8 – Recreational Needs

Goal 9 - Economic Development

Goal 12 - Transportation

A brief discussion about how the proposal is consistent with those goals follows below. The following Goals are not applicable to the proposed Text Amendment:

**Goal 3** – Agricultural Lands. The property contains no property planned or zoned for agricultural uses.

Goal 4 – Forest Lands. The property contains no property planned or zoned for forest uses.

**Goal 5** — Natural Areas, Scenic and Historic Areas, and Open Spaces. There are no Goal 5 inventoried natural areas, scenic area, historic areas, or open spaces.

**Goal 6** – Air, Water and Land Resources. None of the uses proposed for the site generate the types of pollution, contaminants or industrial byproducts that Goal 6 seeks to regulate.

**Goal 7** – Areas Subject to Natural Hazards. The subject property does not contain areas subject to Natural Hazards such as a flood plain or other.

**Goal 10** – Housing. The subject property is planned and zoned for commercial uses. It is not property that is planned to address the city of Sisters' housing needs.

Goal 11 – Public Facilities. The property is located within the City's Urban Growth Boundary (UGB) and will be served by city services such as sewer, water, and transportation. The Goal 11 rules focus on the need for cities of over 2500 in population to plan for needed urban services. The City of Sisters has adopted sewer, water and transportation plans that demonstrate that the city has the ability to serve lands within the city's UGB with those essential urban services, including the subject property.

**Goal 13** – Energy Conservation. The City of Sisters was required to "consider the effects of its comprehensive planning decision on energy consumption.<sup>1</sup>" This proposal does not affect the City's energy conservation efforts.

**Goal 14** – Urbanization. Goal 14 focuses on planning for orderly growth within UGBs and for areas added to UGBs. The subject property is already within the City's UGB and is adequately planned for needed infrastructure to allow orderly growth. This proposal does not impact the Goal 14 planning conducted by the City of Sisters.

Goals 15 - 19 do not apply in Central Oregon.

The following Statewide Planning Goals and Guidelines <u>are applicable</u> to this proposed text amendment.

**Goal 1** – Citizen Involvement. Oregon's land use planning system, as implemented by the City of Sisters provides opportunities for public involvement throughout the land use decision making process. As the City's Comprehensive Plan explains, "Sisters is home to an active and

Oregon Statewide Planning Goal 13, https://www.oregon.gov/lcd/OP/Pages/Goal-13.aspx

engaged community, with residents who care deeply about the future of their city.<sup>2</sup>" This proceeding has had and will have opportunities for interested community members to engage.

The Sisters Development Code does not have a prescribed neighborhood meeting requirement rather, "Applicants are encouraged to meet with adjacent property owners and neighborhood representatives in order to solicit input and exchange information about the proposed development. In some cases, the Community Development Director or designee may require the applicant to meet with adjacent property owners or neighborhood representatives prior to accepting an application as complete.<sup>3"</sup>

The applicant held a neighborhood meeting in advance of submitting the Text Amendment application. The applicant held a neighborhood meeting on Wednesday, January 10 at 5:00 pm which was held at the Sisters Coffee Company at 273 W Hood Street in Sisters. The applicant sent notice of the neighborhood meeting to property owners within 500-feet of the Tourist Commercial zoning district boundaries and invited other community stakeholders.

Approximately 15 people attended the meeting. Eight of the attendees provided information on the sign-in sheet. The applicant provided a brief presentation on the history of the existing Tourist Commercial zoning, tourist market data relating to Sisters, and why the applicant is proposing the changes to the zoning text. The applicant's landscape architect provided and described illustrative plans for potential development concepts for the property in addition to "idea boards" showing examples of developments that may be considered on site.

There was one question asked. A neighbor asked about the development timeline for the property.

The notice for the meeting and the sign-in sheet are attached as Exhibit C.

This application will require public hearings in front of the City's Planning Commission and City Council providing the public with additional opportunities to provide comment on the record for the proposed text amendments (both written and in-person comments). The proposal is consistent with Goal 1.

Goal 2 – Land Use Planning. Goal 2 requires counties and cities to develop and adopt Comprehensive Plans and implementing regulations (such as the Sisters Development Code) based on a factual base. Policy 2.1.2 of the City's Comprehensive Plan requires that City "maintain, enhance, and administer land use codes and ordinances that are based on an adequate factual basis." The applicant provides evidence of various changes and market realities that provide the factual basis to support the proposed amendments. This is detailed below in 4.1.600(E)(2) relating to consistency with the Comprehensive Plan. Goal 2 also requires consistency between the Comprehensive Plan and implementing regulation. This is

<sup>&</sup>lt;sup>2</sup> Sisters 2040 Comprehensive Plan, page 19.

<sup>&</sup>lt;sup>3</sup> Sisters Development Code, Section 4.1.100(A)

also detailed in 4.1.600(E)(2). The proposed text amendments and suggested findings are consistent with Goal 2.

**Goal 8** – Recreation Needs. This goal states "Local, state, and federal agencies and the private sector must co-ordinate their plans for recreation facilities and activities to protect our recreation resources and to help nearby communities prepare to meet the demand these recreation destinations place on public services and facilities such as roads. Goal 8 requires local governments to plan for the recreation needs of their residents and visitors." The City coordinates with the Sisters Park and Recreation District for recreational planning needs.

The proposed text amendments will allow a "Park" use that provides for limited recreational opportunities due to the size of the property and the mix of uses that could be developed onsite. The proposed "RV Park" use will attract visitors to the City in keeping with the economic development goals in the City's Comprehensive Plan and Economic Opportunities Analysis. The proposed text amendment based on the size of the subject property will not introduce facilities that will overburden recreational resources or the public facilities within the City of Sisters that serve the subject property. This is further explained in the response to criterion 4.1.600(E)(3). The proposed text amendments are consistent with Goal 8.

Goal 9 – Economic Development. "The purpose of Goal 9 planning is to make sure cities and counties have enough land available to realize economic growth and development opportunities." Per Goal 9, the City has adopted an Economic Opportunities Analysis that identifies economic land needs, target industries and other local policies aimed at assuring economic opportunities within Sisters. The City has identified a continued focus on tourism related industries (hospitality, overnight accommodations, food and beverage services, etc.) and expansion of those types of uses to attract tourism activity in the shoulder season. The proposed text amendment does not remove property from the employment lands designation and aims to expand the types of uses permissible within the SRTC potentially attracting tourists in the slower seasons. This is further explained in the responses below related to the City's economic development policies contained in such documents. The proposed text amendments are consistent with Goal 9.

**Goal 12** – Transportation. "Goal 12 requires cities, counties and the state to create a transportation system plan that takes into account all relevant modes of transportation: mass transit, air, water, rail, highway, bicycle and pedestrian. The <u>Transportation Planning</u>
<u>Rules</u> (TPR) implements Goal 12."

The City adopted an updated Transportation System Plan in December 2021. The subject property is bound on two sides by Collector level streets (E. Barclay Avenue & Camp Polk Road). The City will be rebuilding E. Barclay Avenue and the applicant has begun discussions with City staff regarding a proposed bicycle/pedestrian connection to that road. The applicant has hired a transportation engineer to analyze the text amendments in light of the Transportation Planning Rule (TPR) and found that the amendments are consistent with TPR and as a result, Goal 12. This is further discussed in findings related to criteria in 4.7.600 and 4.1.600(3)&(4).

Exhibit F is the Trip Generation and Transportation Planning Rule Analysis memo from Melissa Webb, PE with Lancaster Mobley Engineers.

#### 2. Approval of the request is consistent with the Comprehensive Plan; and

**RESPONSE:** The proposed text amendments to the Tourist Commercial zone are consistent with the Sisters 2040 Comprehensive Plan and its supporting documents. The amendments will allow uses that will deliver on some of the tourism industry related economic development ambitions identified in the Plan, the City's adopted Economic Opportunities Analysis and the community created Sisters Country Vision. In consultation with City staff, the following citations and policies from the Plan are applicable to the proposal.

#### Section 1 - Public Involvement

#### **POLICY 1.2.4**

The City shall actively encourage community participation in planning processes and shall implement strategies to reach underrepresented or marginally-involved populations.

#### **POLICY 1.2.6**

The City shall provide options for community members to view and participate in all official City meetings in-person or remotely, consistent with State requirements, in order to reduce barriers to participation.

#### **POLICY 1.3.1**

The City shall provide information necessary to reach policy decisions at City Hall, on the City's website, and via other avenues as appropriate.

City staff suggested that the applicant hold a neighborhood meeting which was hosted by the applicant on January 10, 2024 at the Sisters Coffee House. Notice was mailed to property owners within 500 feet of the Tourist Commercial zoning district. Further, the applicant reached out to various stakeholders including the Nugget newspaper editor to inform the community about the proposal.

This proposal will require hearings in front of the Sisters Planning Commission and City Council providing additional opportunities for community input. The City has adopted a hybrid approach to public meetings allowing remote and in-person attendance. Further, the application file and contents of the record will be available at City Hall for review by interested parties.

Section 2- Land Use POLICY 2.1.2

The City of Sisters shall continue to maintain, enhance, and administer land use codes and ordinances that are based on an adequate factual basis, the goals and policies of this Comprehensive Plan, and applicable local, state, and federal regulations.

The proposed text amendments are geared towards updating and clarifying the permissible uses within the Tourist Commercial zone. Comprehensive Plans and Development Codes are living documents that require routine updates based on changes in federal and state law, local policy direction, and response to changing market conditions. In this instance, the applicant is proposing text amendments to the Tourist Commercial zone that will contribute to many of the goals and policies of the Comprehensive Plan and supporting documents as discussed below. Identifying the applicable Comprehensive Plan policies and explaining how the amendments are consistent with and will contribute to various policy ambitions provides the factual basis needed to support the changes. Changes that have occurred since the SRTC zone was adopted on the subject property, within the Sisters community and amongst travel behavior of tourists that also support these proposed amendments.

As detailed in Section C, Background of this document, the Tourist Commercial Zone was crafted by the previous owner of the 69013 Camp Polk Road property to deliver on a vision for the property in 2005 or so. The Tourist Commercial zone was a unique zoning district that was tailored to provide a "boutique" commercial hub for the Sun Ranch Industrial Park, residential areas in proximity and the traveling public. One focus was going to be the establishment of a high-end restaurant within the old residential structure on site. Further, cabins were planned to be developed on site to provide overnight accommodations for business travelers and tourists. Other uses were permissible on site including a neighborhood market and others that would typically be considered "accessory" to hotel uses like fitness center or saunas. The zoning district contained "movie rentals" as one permissible use – evidence of the need to update. Further, the zoning district prohibited uses such as "Auto-oriented uses and drive-through uses."

A lot has changed in Sisters since the Tourist Commercial District was adopted to complement the boutique industrial and residential areas. Please note, the proposed text amendments would still provide complementary uses that can be enjoyed by users of the Sun Ranch Business Park and the surrounding residential areas, but the types of amenities proposed differ.

First, the residential structure that is on site that was constructed in 1947 and was used to house a bed and breakfast from the 1980s through the early 2000s, has sat in a state of disrepair for 15+ years. The structure was in the beginning phases of demolition/remodeling when the restaurateur abandoned the project. It is financially infeasible to repurpose the structure for commercial use at this point.

Second, the entirety of Sisters has grown substantially and on a micro-level the growth within the Sun Ranch Business Park and the adjacent residential areas has been equally robust. Sisters

has more than doubled in size from its 2007 population of 1700 to more than 3500 today. The SRTC property still has significant potential to attract workers and residents from those areas. However, the types of uses that generate such interest currently aren't contained in the current zoning district. By adding and clarifying uses permissible in the district, it provides better flexibility to develop the types of uses that will cater to locals and travelers. For instance, the "Park" use is proposed as a permissible use which allows the property owner to consider development of a dog park area or pickleball court both of which are popular activities.

The number of more traditional overnight accommodations such as hotel rooms, cabins and short-term rentals have increased substantially within the community. For instance, when the SRTC zone was created, many of the uses at Five Pine had not been developed. The GrandStay Hotel had not been developed. The vision for the SRTC focused on cabin-like structures to provide overnight accommodations.

Likely aided by the pandemic, travel behavior has changed. The increase in the number of people who travel by RV has increased substantially. RV ownership has increased 60% over the past 20 years with an increasing number of younger RV buyers<sup>4</sup>. Remote working abilities has also led to an increase in such travel as all that is needed to work remotely is an internet connection. An RV Park on the subject property would cater to that growing segment of the tourism market.

The proposed text amendments seek to provide consistency with other portions of the Sisters Development Code but also enjoy the flexibility such consistency provides. For instance, the proposed text amendments will add "Eating and Drinking Establishments" consistent with other districts in the SDC as opposed to the current zoning language that includes "Restaurant, bar and food services." This will allow the owners to propose various types of eating and drinking establishments from food carts to a tap house, to a more traditional restaurant or other similar use.

As documented in the City's Comprehensive Plan, the City's Economic Opportunities Analysis (EOA) and the Sisters Country Vision, tourism has been and will continue to be an economic driver for the community. The EOA explains that uses that attract tourists provide desirable amenities for locals as well.

The Sisters Country Vision states:

As to its future economy, Sisters Country recognizes that tourism and the arts and recreational economies will continue to be a major source of its future prosperity<sup>5</sup>.

The City's adopted EOA states the following:

<sup>&</sup>lt;sup>4</sup> https://www.rvia.org/go-rving-rv-owner-demographic-profile

<sup>&</sup>lt;sup>5</sup> Sisters Country Final Vision Action Plan, page 6.

The City of Sisters has developed a robust mix of lifestyle retail stores and restaurants, providing a strong base for ongoing development and a range of amenities that can support tourist activities. The amenities that tourism traffic supports are largely consistent with what is desirable to residents. Quality retail, restaurant, recreation, and hospitality tenants make a community an attractive place to live and work. Studies have shown that amenity-related supportive uses also benefit and attract residents and businesses.<sup>6</sup>

The proposed text amendments will allow establishment of food and beverage, recreation and hospitality uses that drive visitor interest and local interest. In addition, the EOA identifies four strategies to pursue a prosperous economy. The first strategy reads as such:

Strategy 1: Four-Season Tourism and Visitor Destination Encourage ongoing tourism and destination economy, with a focus on shoulder season and winter events. This supports the following target industries:

- Leisure and Hospitality
- Accommodation and Food Services
- Retail Trade

The proposed text amendments allow for various uses, such as a park or food services, that can be enjoyed year-round by residents and tourists. The uses proposed focus on leisure and hospitality, accommodation and food services. One use proposed, "RV Park" has the potential to be a year-round facility that will attract visitors to the city to enjoy the various amenities in the slower seasons as well. For instance, RVers could stay at the RV park on site while enjoying Nordic or alpine skiing in the vicinity during the day. This would allow such travelers to enjoy the outdoor recreation amenities outside of the city during the day while frequenting the city's various amenities in the evening.

Another fact that supports the proposed changes relates to the changing travel behaviors of tourists. Over the past decade, RV ownership has increased substantially and world events such as the COVID Pandemic have changed how people engage in tourism resulting in many new RVers. According to the Recreational Vehicle Industry Association (RVIA) RV ownership has increased 60% over the last 20 years with now more than 11 million families owning RVs<sup>7</sup>. Ownership amongst the younger generations (Millenials and Gen Z) represents a growing segment of the market. This is understandable based on changing perspectives on remote work and other advances that allow for flexibility in travel and work.

It is important to consider the economic impact of RVing. According to RVIA, RVing had a \$4 Billion annual impact on Oregon's economy including \$652 Million spent on RV campgrounds and travel (See Exhibit D). Further, the cost to travel via RV compared to traditional modes of travel (airline flights, rental cars, and hotel rooms) is much more affordable.

<sup>&</sup>lt;sup>6</sup> City of Sisters Economic Opportunities Analysis, Page 33.

<sup>&</sup>lt;sup>7</sup> https://www.rvia.org/go-rving-rv-owner-demographic-profile

Allowing a more affordable method of visiting Sisters is in keeping with feedback from the study the City commissioned by EcoNorthwest in 2021, the Sisters Visitors Opportunities Study (Exhibit E). Visitors were surveyed about their attitudes on visiting Sisters. Amongst many findings, there were two key complaints identified in that study that support changes to the Tourist Commercial zone including the ability to permit the RV Park use – lack of affordability in general and the lack of affordable accommodations. An RV Park in the City would offer a more affordable form of overnight accommodations.

As part of due diligence efforts, the applicant conducted a brief market study of Sisters this past summer. The study revealed that in July of 2023, the cheapest hotel room in Sisters was \$249/night. On the other end of the spectrum, a visitor to Sisters can easily spend more than \$600/night on the higher end accommodations in the city. The Creekside Campground offers a variety of RV spaces at more affordable rates (\$55/night for a full hookup 50 amp site). That facility is very popular with occupancy rates close to 70% (with a limited ability to track reservations made by the remote kiosk on site). The addition of a year-round RV park provides another option for travelers that can stay in Sisters, recreate, and spend money in local businesses without incurring the cost of staying in one of the City's hotels. This added overnight accommodation within the city diversifies the offerings to potential visitors to Sisters.

The proposed text amendments provide additional flexibility that will allow the property owner to respond to the changing tourism market and develop the property in a manner that will contribute to one of the City's main economic development platforms, tourism. The information provided in this response provides a sound factual base which supports the proposed changes.

### **POLICY 2.1.4**

The City shall notify and engage partner organizations, residents, property owners, and businesses as part of processes to update and amend the City's Comprehensive Plan and Development Code.

### **POLICY 2.1.7**

The City shall continue to explore opportunities to incorporate new regulatory approaches and other best practices to implement the Comprehensive Plan in a manner that can be administered effectively and efficiently.

The applicant appreciates this opportunity to propose updates to the development code in keeping with Policy 2.1.4. Text amendments that allow property owners to respond to changing market conditions and travel behavior is an effective way to adjust the city's development code to deliver on the tourism economic development policy ambitions in the City's Comprehensive Plan, EOA and the Sisters Country Vision. The City's Comprehensive Plan contains a policy that is geared towards amending the portions of the development code that regulate residential development to respond to changing housing market realities (Policy 5.1.4).

It may be worth considering a similar policy related to commercial and industrial development standards.

Chapter 8 of the City's Comprehensive Plan contains numerous policies that support the proposed text amendment and the types of development that could result due to the focus on attracting tourist activity and the economic benefits associated.

### POLICY 8.1

The City shall maintain and enhance the appearance and function of the Commercial Districts by providing a safe and aesthetically pleasing pedestrian environment, encouraging mixed use development and unique design using the City's Western Frontier Architectural Design Theme.

### POLICY 8.3

The City shall promote pedestrian scale developments in the commercial zones. Autooriented developments such as restaurants with drive-up windows will be discouraged, limited or prohibited in the Downtown area; in other areas, they shall be limited and managed to minimize their impacts.

### **POLICY 8.5**

The City shall promote and incentivize mixed-use development within the Commercial Districts, and in transitional light- industrial areas such as the Sun Ranch and Three Sisters Business Parks (as previously noted in the findings), and small commercial uses and home occupation mixed with residential uses.

### **POLICY 8.18**

The City shall strategically develop and continue to support the tourism and destination economy through strategies such as increasing the number of "shoulder season" (spring/fall) and winter events and attractions, including performances, festivals, retreats, educational speaker series, trainings, and outdoors sports tournaments.

The applicant has proposed the text amendments to allow development of a mix of uses on site. The applicant is seeking to remove the requirement to adhere to a 1900s Rural Farm/Ranch House and to instead implement the 1880s Western Design Theme for commercial structures on the property. Although RV Parks require the use of automobiles, it is not an auto-oriented use like a drive-through. Nor is it an "auto-dependent use" as defined in section 1.3 of the SDC.

The applicant has contacted the City's Public Works Director regarding a bicycle/pedestrian connection on the south end of the property to connect to the newly constructed bicycle/pedestrian facilities that will be constructed as part of the E. Barclay Avenue

reconstruction project this summer. This will provide bike and pedestrian access from the site and into the core of the city.

The applicant contemplates an RV Park that will be open year-round which will attract winter visitors who can engage in the various winter recreational activities surrounding the city and enjoy the amenities offered in the city. The mix of uses permissible will allow development that can attract shoulder season visitors.

The City's EOA supports the continued focus on tourism-related sectors as a Target Industry. The proposed text amendments are geared to unlock the potential that this property holds in terms of its ability to develop with a mix of commercial uses that will attract visitors to the property and to enjoy (and spend money at) the various restaurants, breweries, distilleries, retail stores and other businesses in Sisters. The update of the Tourist Commercial zone is consistent with the City's Comprehensive Plan and will modernize the zoning district in a manner that will allow the zone to better deliver on the tourism-related economic ambitions in the city's economic development planning documents.

3. The property and affected area is presently provided with adequate public facilities, services and transportation networks to support the use, or such facilities, services and transportation networks are planned to be provided concurrently with the development of the property. The applicant must demonstrate that the property and affected area shall be served with adequate public facilities, services and transportation networks to support maximum anticipated levels and densities of use allowed by the District without adversely impacting current levels of service provided to existing users; or applicant's proposal to provide concurrently with the development of the property such facilities, services and transportation networks needed to support maximum anticipated level and density of use allowed by the District without adversely impacting current levels of service provided to existing users.

**RESPONSE:** The Text Amendment application is not seeking approval for a specific development on the property at 69013 Camp Polk Road. However, the subject property is within the City's UGB and is provided with the necessary sewer, water, and transportation infrastructure to serve the proposed uses in the SRTC zone based on the city's adopted capital facilities plans.

### SEWER:

The City's adopted Wastewater System Capital Facilities Update (2016) analyzed the city's ability to provide necessary sewer service based on development that could occur within the existing zoning districts and forecast population growth. There are four sewer laterals serving the property from the City's 12-inch gravity sewer line in Camp Polk Road.

The City's 2016 sewer facilities update found "Most gravity lines appear to be sufficiently sized for 2035 flows with existing zoning and provide capacity for growth with the exception of the

main 18" gravity main and the 10" main that serves the Industrial Park, which may reach their capacity with increasing density of development and property annexations. The property is not served by the 18" or 10" mains in the industrial park. The City's sewer system was sized appropriately to accommodate commercial level flows from the property. The proposed text amendments do not introduce new uses that exceed sewer needs of the uses permissible in the existing SRTC zoning district.

### WATER:

There is an existing 1" water service connection to the subject property from a 12-inch water line in E. Barclay Avenue. The City's 2017 Water Capital Facilities Plan Update analyzed the city's ability to serve the community with water based on the existing zoning districts and forecast population through 2037. This analysis included the SRTC zoning for the property. Although the City has identified maintenance and capital projects to meet the needs of the growing community, the impacts from the commercial development of this site were factored into the system analysis. The City's water system has the capacity to serve this property. The exact size of the needed water service line and meter for future development of the subject property will need to be evaluated when such plans are developed.

### TRANSPORTATION:

The City adopted a Transportation System Plan (TSP) update in 2021. Figure 4-3 from the TSP shows that the subject property has frontage on two collector roads, E. Barclay Drive on the south frontage and Camp Polk Road on the east property line. Per figure 3-3 from the TSP, Camp Polk Road contains a bicycle lane.

In discussions with City staff, the applicant is aware of the City's planned reconstruction of E. Barclay Drive as part of developing an Alternate Route to address Highway 20 congestion. That project will provide bicycle and pedestrian facilities along E. Barclay Drive. The City has indicated that vehicular access onto E. Barclay Drive will not be permitted, however, bicycle and pedestrian accesses from the subject property onto E. Barclay Drive are permissible.

The property contains enough linear frontage along Camp Polk Road to provide multiple access points in compliance with the city's access separation standards. The planned bicycle/pedestrian connection to E. Barclay and various opportunities for connections to Camp Polk Road will disperse trips in multiple modes and locations from the site.

The transportation impacts resulting from the proposed text amendments are analyzed in the attached Trip Generation & Transportation Planning Rule Analysis by Melissa Webb, PE with Lancaster Mobley transportation engineers (Exhibit F). Based on the trip generation analysis, the proposed new and clarified uses will not generate more trips than what can be developed under the current zoning (6000 square foot restaurant). As a result, the proposed text amendments do not introduce uses that will "adversely impact current levels of service provided to existing users."

<sup>8</sup> Wastewater System Capital Facilities Update (2016), at 6-6

4. Compliance with 4.7.600, Transportation Planning Rule (TPR) Compliance

**RESPONSE:** The Trip Generation and Transportation Planning Rule Analysis provided by Melissa Webb, PE with Lancaster Mobley Engineers is attached as Exhibit F. The analysis compares the reasonable worse case scenarios from a trip generation standpoint comparing the trips that result from developing the property relying on the existing zoning allowances to trips resulting from the proposed new uses for the site (RV Park and Park). The analysis found that the trip generation potential from the existing zoning district language would produce a much higher volume of trips than the trips produced if the site were developed exclusively with the proposed new uses. Therefore, the proposal will not "degrade the performance of any planned or existing transportation facility. Accordingly, the TPR is satisfied, and no mitigation is necessary or recommended in conjunction with the proposed text amendment.<sup>9"</sup>

### **4.1.1000 Neighborhood Meetings**

A. <u>Neighborhood Meeting Requirement</u>. Applicants are encouraged to meet with adjacent property owners and neighborhood representatives prior to submitting their application in order to solicit input and exchange information about the proposed development. In some cases, the Community Development Director or designee may require the applicant to meet with adjacent property owners or neighborhood representatives prior to accepting an application as complete.

**RESPONSE:** As detailed above, the applicant held a neighborhood meeting on Wednesday, January 10 at 5:00pm at the Sisters Coffee Company in Sisters. The applicant's team presented a summary of the proposed text amendments, a brief history of the SRTC zone, and reasons behind the proposed amendments. Approximately 15 people attended the meeting. One question was asked relating to development timelines for the property.

### IV. CONCLUSION:

The applicant has demonstrated consistency with state law, the applicable City Comprehensive Plan policies, and supporting documents. Further, the applicant's proposed text amendments allow the property to better meet select economic development policies and ambitions identified in adopted City documents. For the reasons set forth herein, the proposed Text Amendments to the Sun Ranch Tourist Commercial zone and Chapter 1.3 of the Sisters Development Code warrant approval.

<sup>&</sup>lt;sup>9</sup> Webb, Melissa, Trip Generation & TPR Analyis Memo, page 7.

### **Exhibit List**

Exhibit A – Proposed Text Amendments (Track Changes)

Exhibit B – Proposed Text Amendments (Clean Version)

Exhibit C – Neighborhood Meeting Notice and Meeting Sign-In Sheet

Exhibit D - RVIA Oregon's Annual Impact

Exhibit E - Sisters Visitors Opportunities Study

Exhibit F - Lancaster Mobley Trip Generation and Transportation Planning Rule Analysis

### Chapter 2.12 – Sun Ranch Tourist Commercial (TC)

### Sections:

2.12.100	Purpose
2.12.200	<b>Applicability</b> <u>Uses</u>
2.12.300	Permitted Uses Development Standards
2.12.400	Lot-Requirements Off-Street Parking
2.12.500	Height Regulations
2,12,600	Setbacks and Buffering
2.12.700	Lot Coverage
2.12.800	Off-Street Parking
2.12.900	Landscape Area Standards
2.12.1000	Special Standards for Certain Uses
2.12.1100	Dosign Thoma

### 2.12.100 Purpose

The purpose of the Sun Ranch Tourist Commercial district is to establish landmark-lodging a variety of uses associated with tourism such as options for overnight accommodations, dining, entertainment, and recreation destinations and and to provide gathering places space and uses that attract for business travelers, tourists and the residents of the area members of the Sisters community alike. The district is for commercial properties in transition areas between residential, light industrial and commercial areas. This district establishes commercial uses to complement adjacent mixed use light industrial and residential districts. Special design standards apply to create a rural ranch setting separate from, but compatible with, the 1880s Western Frontier Architectural Design Thome. Another purpose of this district is to provide flexibility for expansion of lodging facilities and improve accessory components of the commercial lodging establishment such as meeting facilities, restaurant, bar, neighborhood market, etc.

### 2.12.200 Applicability

The standards of the Sun Ranch Tourist Commercial district, as provided for in this section, shall apply to those areas designated Sun Ranch Tourist Commercial district on the City's Zoning Map. All structures within the Sun Ranch Tourist Commercial district shall meet the design requirements contained in the Special/Limited Use Standards in this chapter.

### 2.12.300-200 Permitted Uses

A. <u>Permitted uses</u>. Uses permitted in the TC District are listed in Table 2.12.300-1 with a "P." These uses are allowed if they comply with the development standards and other regulations of this Code. Being

listed as a permitted use does not mean that the proposed use will be granted an exception or variance to other regulations of this Code.

- B. <u>Special Provisions</u>. Uses that are allowed in the TC District subject to special provisions are listed in Table 2.12.300 with an "SP." These uses are allowed if they comply with the special provisions in Chapter <u>2.15</u>.
- C. <u>Conditional uses</u>. Uses that are allowed in the TC District with approval of a conditional use permit are listed in Table 2.12.300 with either a Minor Conditional Use "MCU" or a Conditional Use "CU." These uses must comply with the criteria and procedures for approval of a conditional use set forth in Chapter <u>4.4</u> of this Code.
- D. <u>Similar uses</u>. Similar use determinations shall be made in conformance with the procedures in Chapter <u>4.8</u> Code Interpretations.

Table 2.12.300.1	Use Table for the Sun	Ranch Tourist	Commercial District

Land Use Category	Permitted/Special Provisions/Conditional Uses	Special Use 4 References
Commercial		
Cottages. The types of cottages are:	Р	See
1. Studio, one, and two bedroom detached cottage	Maximum of 30 cottage	Section 2.12.1000
units.	<u>units</u>	
2. Studio, one, and two bedroom attached cottage		
units (max. 3 units per building).		
Lodging facilities Hotel & Lodging Establishments.	Р	-
Bed and Breakfast Inn	<u>P</u>	
Office Hostel	Р	- •
Restaurant, bar and food services. Eating and	Р	-
<u>Drinking Establishments</u>	See section 2.5.300L	
Short-term rentals		

Formatted Table

**Commented [JS1]:** Do we just cover this with Hotel or lodging facilities?

Commented [JS2]: Not sure if I follow the use table for Hostel in the Highway Commercial district

Formatted Table

Land Use Category	Permitted/Special Provisions/Conditional Uses	Special Use + References	Formatted Table
Saunas, steam rooms, hot tubs, exercise equipment facilities and other spa related uses.	P	- +	Formatted Table  Commented [JS3]: Accessory Uses? Using the Webster's
Amusement Uses (e.g. game rooms and other entertainment) criented uses primarily for enjoyment by guests staying in the cottages or lodging facilities within the Sun Ranch Tourist Commercial district including, but not limited to, bicycle rentals, cance rentals and movie rentals, etc. Accessory retail uses	Р		Definition for hotel, these would be considered "various personal services for the public."
limited to 800 square feet.			Commented [JS4]: Meant to capture ability for bike ren or similar on site.
Neighborhood Market	P See section 2.12.1000	Section <u>2.12.1000</u>	
Laundry Establishment focusing on providing for needs of guests staying in the cottages or lodging facilities within the Sun Ranch Tourist Commercial district	P	See Section <u>2.12.1000</u>	
Multi-use trails and paths.	Р		Commented [JS5]: Accessory Use
Small chapels, ceremonial pavilions and outdoor seating areas. Such uses designed to accommodate occupancies of 300 persons or more shall require a	P/CU	-	Commented [JS6]: Do we need this as a permitted use of is more of a site development item? Isn't this an accessor use?
Conditional Use Review.			Commented [JS7]: This is a bit dated - and a pavilion could be an accessory use.
Dacks, docks and other areas to provide enjoyment of the pends.	P	-	Commented [JS8]: Accessory use.
Special events/meeting facility, reception hall or community center. Such uses designed to accommodate occupancies of 300 persons or more	P/CU		Commented [JS9]: How is this dealt with in other
shall require a Conditional Use Review.			districts?  Commented [JS10R9]: Community Centers and similar
Cideries, Distilleries, Wineries and Breweries	P	-	uses - might want to make consistent

Land Use Category	Permitted/Special Provisions/Conditional Uses	Special Use References	•	Formatted Tabl
	See section 2.5.300L			
RV Parks with TBD or less spaces, including caretaker's residence.				
Recreation Facility, Private	<u>P</u>			
Similar uses.	P See section 4.8 Code Interpretations.	+	•	Formatted Table
Accessory uses.	Р	_		
Utility service lines.	₽	-		
Prohibited Uses		ar a second	- 1	
Auto- <del>oriented</del> -dependent uses and drive-through uses.	Р			
Telecommunications equipment, other than telecommunication service lines and cell towers.	P		•	Formatted Table
Industrial, residential, and public and institutional uses except as allowed in Table 2.12.300	P			

Key: P = Permitted SP = Special Provisions

MCU = Minor Conditional Use Permit CU = Conditional Use Permit

E. <u>Formula Food Establishments</u>. The City of Sisters has developed a unique community character in its commercial districts. The City desires to maintain this unique character and protect the community's economic vitality by ensuring a diversity of businesses with sufficient opportunities for independent entrepreneurs. To meet these objectives, the City does not permit Formula Food Establishments within this zone.

2.12.400 300 Lot Requirements Development Standards

Lot requirements for the Sun Ranch Tourist Commercial district will be determined by the spatial requirements for that use, associated landscape areas, and off-street parking requirements. The following property development standards shall apply to all land, buildings, and uses in the Sun Ranch Tourist Commercial District.

### Table 2.12.2

Development Standard	Tourist Commercial District	Comments/Other Requirements	Formatted: Font: Bold
Minimum Lot Area	Lot size determined by spatial requirements for proposed use and associated landscaping and parking.		Formatted Table
Height Regulations	40 feet	Compliance with the requirements of the Runway Protection Zone is required.	
Front Yard Setbacks	New buildings shall be at least 10 feet from property line.		
Side Yard Setbacks	No minimum side yard setback.		
Rear Yard Setbacks	No minimum side yard setback.		
<u>Lot Coverage</u>	No maximum lot coverage standard but must comply with landscape, parking and circulation standards.		
Buffering	Any outside storage area including trash/recycling receptables shall be buffered by masonry wall, site obscuring fence or other materials compatible with color of primary structures on site.		

Landscaping	A minimum of 10 percent of the	
<u>Landoodping</u>		
	gross site area shall be	
	landscaped according to section	
	3.2 Landscaping and Screening.	

### 2.12.500 Height Regulations

No building or structure shall be hereafter erected, enlarged or structurally altered to exceed a height of 30 feet.

### 2,12,600 Setbacks and Buffering

All building setbacks within the Sun Ranch Tourist Commercial district shall be measured from the property line to the building wall or foundation, whichever is less.

Decks and/or porches greater than 30" in height that require a building permit are not exempt from setback standards. Setbacks for decks and porches are measured from the edge of the deck or porch to the property line. The setback standards listed below apply to primary structures as well as accessory structures. A Variance is required in accordance with Chapter 5.1 to modify any setback standard.

### A. Front Yard Setback

New buildings shall be at least ten feet from the front property line except buildings and structures adjacent to Camp Polk Road or Barclay Drive shall have a minimum of a 20 foot selback from the edge of the right of way.

### B. Side Yard Setback

There is no minimum side yard setback required except where clear vision standards apply. However, structures adjacent to Camp Polk Road or Barclay Drive shall have a minimum of a 20 foot setback from the edge of the right of way. Buildings shall conform to applicable fire and building codes.

### C. Rear Yard Setback

There is no minimum rear yard setback required except where clear vision standards apply. However, structures adjacent to Camp Polk-Read or Barclay Drive shall have a minimum of a 20 feet setback from the edge of the right of way. Buildings shall conform to applicable fire and building codes.

### D. Buffering

Commented [JS11]: Allows for three stories - or tall ceiling on first floor and a floor above (apartment or similar).

Any outside storage area (including trash/recycling receptacles) associated with a use on any site shall be buffered by masonry wall, site obscuring fencing or other measures using materials that are compatible with the color and materials of the primary buildings on site.

### 2.12.700 Lot Coverage

There is no maximum let coverage requirement, except that complying with other sections of this code (landscape and pedestrian circulation, parking, etc.) may preclude full let coverage for some land uses.

### 2.12.800-400 Off-Street Parking

The off-street parking requirements for uses in the Sun Ranch Tourist Commercial district may be satisfied by off-site parking lots or garagesshall meet the standards in -per Chapter 3.3 – Vehicle and Bicycle Parking. Parking Location and Shared Parking. Parking requirements for uses are established by Chapter 3.3 – Vehicle and Bicycle Parking, of the Sisters Development Code.

### 2.12.900 Landscape Area Standards

A minimum of 10 percent of the gross site area of proposed developments shall be landscaped according to Chapter 3.2 of the Sisters Development Code.

### 2.12.1000 Special Standards for Cortain Uses

A. Neighborhood Market and Laundry-Establishment

A neighborhood market and self-serve laundry establishment shall:

- Be focused on meeting the needs of the Sun Ranch Mixed Use Community residents, workers and guests.
- 2. Such uses shall not operate past 10:00 p.m.
- Structures housing such uses shall be setback from Camp Polk Road and Barclay Drive by at least 50 feet.
- 4. Structures housing such uses shall not exceed 1000 square feet, excluding storerooms.

### B. Cottages

1. A maximum of 30 cottage units are permitted in the Sun Ranch Tourist Commercial Zone.

### 2,12,1100 Design Theme

Formatted: Indent: Left: 0"

A.—All structures proposed within the Sun Ranch Tourist Commercial district shall be consistent with the + early 1900's Rural Farm/Ranch House design standards outlined below. Figures 2.12.1100 A and B provide illustrations of examples of architectural styles that are consistent with the theme.

Formatted: Level 3, Space Before: 12 pt, After: 0 pt

1. Era. Rural farm and ranches of the early 1900s.


Formatted: Level 3, Indent: Left: 0", Space Before: 12 pt, After: 0 pt

- Architecture. Buildings shall be designed to emulate rural farm and ranch outbuildings of the era.
   Such buildings typically have simple gable and shed reef forms, small pane wood windows and weeden doors.
- 3. <u>Exterior Materials</u>. Rough sawn boards and/or board and batten walls, rough stone and brick. Dimensional composition shingle roofs.
- 4. Roof Pitches. A majority of 8:12 pitched main roof forms, with 6:12 and 4:12 sheds.

Figure 2,12,1100 A



Formatted: Left, Level 3, Space After: 0 pt



Formatted: Font: (Default) Arial, 10 pt

Addition to Chapter 1.3,300 Meaning of Specific Words and Terms

<u>Lodging establishment</u> - any hotel, motel, resort, building, or structure that is used to provide sleeping accommodations to the public for charge.

Formatted: Font: (Default) Arial, 10 pt

Formatted: Font: (Default) Arial, 10 pt

Formatted: Font: (Default) Arial, 10 pt

Formatted: Font (Default) Arial, 10 pt

Formatted: Font: (Default) Arial, 10 pt

Exhibit B

### DRAFT

### Chapter 2.12 – Sun Ranch Tourist Commercial (TC)

### Sections:

2.12.100 Purpose2.12.200 Uses2.12.300 Development Standards

2.12.400 Off-Street Parking

### 2.12.100 Purpose

The purpose of the Sun Ranch Tourist Commercial district is to establish a variety of uses associated with tourism such as options for overnight accommodations, dining, entertainment, and recreation and to provide gathering space and uses that attract business travelers, tourists and members of the Sisters community alike.

### 2.12.200 Uses

- A. <u>Permitted uses</u>. Uses permitted in the TC District are listed in Table 2.12.1 with a "P." These uses are allowed if they comply with the development standards and other regulations of this Code.
- B. <u>Special Provisions</u>. Uses that are allowed in the TC District subject to special provisions are listed in Table 2.12.1 with a reference to the applicable Sisters Zoning Code standard.
- C. <u>Conditional uses</u>. Uses that are allowed in the TC District with approval of a conditional use permit are listed in Table 2.12.1 with a Conditional Use "CU." These uses must comply with the criteria and procedures for approval of a conditional use set forth in Chapter <u>4.4</u> of this Code.
- D. <u>Similar uses</u>. Similar use determinations shall be made in conformance with the procedures in Chapter <u>4.8</u> Code Interpretations.

Land Use Category	Permitted/Special Provisions/Conditional Uses
Commercial Uses	Bellins Co.
Hotel & Lodging Establishments.	Р
Hostel	Р
Eating and Drinking Establishments	P See section 2.5.300L

### **DRAFT**

Land Use Category	Permitted/Special Provisions/Conditional Uses
Neighborhood Market	P
	See section 1.3
Community Centers and similar uses	Р
Cideries, Distilleries, Wineries and Breweries	P
	See section 2.5.300L
RV Park, including caretaker's residence.	Р
Park	Р
Similar uses.	P
	See section 4.8 Code Interpretations.
Accessory uses.	Р
Prohibited Uses	
Auto-dependent uses and drive-through uses.	

### 2.12.300 Development Standards

The following property development standards shall apply to all land, buildings, and uses in the Sun Ranch Tourist Commercial District.

**Table 2.12.2** 

Development Standard	Tourist Commercial District	Comments/Other Requirements
Minimum Lot Area	Lot size determined by spatial requirements for proposed use and associated landscaping and parking.	
Height Regulations	30 feet	Compliance with the requirements of the Runway Protection Zone is required.

### **DRAFT**

	T	r
Front Yard Setbacks	New buildings shall be at least 10 feet from property line.	
Side Yard Setbacks	No minimum side yard setback.	
Rear Yard Setbacks	No minimum side yard setback.	
Lot Coverage	No maximum lot coverage standard but must comply with landscape, parking, and circulation standards.	
Buffering	Any outside storage area including trash/recycling receptables shall be buffered by masonry wall, site obscuring fence or other materials compatible with color of primary structures on site. See Section 3.2, Landscaping and Screening.	

### 2.12.400 Off-Street Parking

The off-street parking requirements for uses in the Sun Ranch Tourist Commercial district shall meet the standards in Chapter 3.3 – Vehicle and Bicycle Parking.

Exhibit B

### **DRAFT**

### **Chapter 1.3 – Definitions**

The following definition is proposed for section 1.3 of the Sisters Development Code as part of the text amendment for the Sun Ranch Tourist Commercial District. It is proposed to provide clarity on what types of development or structures qualify as lodging establishments to remove uncertainty.

Addition to Chapter 1.3.300 Meaning of Specific Words and Terms

<u>Lodging establishment - any hotel, motel, resort, building, structure, or other habitable space</u> that is used to provide sleeping accommodations to the public for charge.




### **Neighborhood Meeting Notice**

A neighborhood meeting will be held to discuss proposed text amendments to section 2.12 of the Sisters Development Code, the Sun Ranch Tourist Commercial Zone and section 1.3, Definitions.

**WHEN/WHERE:** The meeting will be held at Sisters Coffee Company at 273 W Hood Avenue, Sisters, 97759 on Wednesday, January 10, 2024, at 5:00pm.

**PROPOSAL**: Text Amendments to Chapters 1.3 (Definitions) and 2.12 of the Sisters Development Code (Sun Ranch Tourist Commercial Zone). The amendments clarify what types of uses are permitted within the Sun Ranch Tourist Commercial Zone and to permit additional uses within the Sun Ranch Tourist Commercial Zone.

**PROPERTY LOCATION:** The Sun Ranch Tourist Commercial zone is located at the northwest corner of Camp Polk Road and E. Barclay Avenue and is shown outlined in yellow on the map below:



The Sun Ranch Tourist Commercial Zone applies to roughly 6.20 acres of property described as:

- 15-10-04, Tax lot 1101 (69013 Camp Polk Road)
- The southern 100+/- feet of tax lot 1900 on Map 15-10-04BD (575 E Sun Ranch Drive)
- The southern 100+/- feet of tax lot 1901 on Map 15-10-04BD (No address)

OWNER: Lake House Inn, LLC, 160 S. Oak Street, #147, Sisters, OR 97759

The Text Amendment application is proposed to clarify what types of uses are permitted within the Sun Ranch Tourist Commercial Zone, add specific uses that will be permissible in the zone, remove specific uses permissible in the zone, and edit for consistency with other sections of the Sisters Development Code. The proposed amendments are aimed at modernizing the zoning district language while staying consistent with the purpose of the zone (including uses that cater to tourists and local community members).

Please note, this Text Amendment application seeks only to approve the proposed text changes to the Sisters Development Code. The application does not seek approval of any specific development proposal for the zone or the applicant's property. A future site design review application and associated building permits will need to be approved by the city of Sisters prior to any specific development on site.

Attached is a draft copy of the proposed amended version of the Sun Ranch Tourist Commercial Zone, and a draft copy of the proposed amendment to section 1.3, Definitions within the Sisters Development Code. To view the current Sun Ranch Tourist Commercial Zoning district please visit the following URL:

https://www.codepublishing.com/OR/Sisters/#!/SistersDevCode02/SistersDevCode0212.html# 2.12

The neighborhood meeting will allow the property owners and their consultant team to present the proposed text amendments. There will be an opportunity for community members to ask questions about the proposed text amendments and associated items. The owner will submit an application for the text amendments to the city of Sisters for review following the neighborhood meeting.

### Sun Ranch Tourist Commercial Text Amendment Neighborhood Meeting Wednesday, January 10, 2024 Sisters Coffee Company Sign-in Sheet

NAME	ADDRESS	EMAIL
Rod Cooper	69274 Stetson	rod coopers 5 erreagon co
Kristy Cooper	/(	Kristyc53@reagun.com
ERIK FITCH ETT	575 SUN RANCH	BRIK. FITCHETTE CASCADE SPIETISCO.CO:
Erc Strokel	6.9991 Neadow VIEW Road	erice edco. A for com
Matil Beasley	575 SUN PANCH	ratic Beaslay & cascado spintsca com
Modilyn larrabee	3/0-733-8360	madialarrabaery has
Brille Toraley	541-654-6414	Brieful rabula 1 . 2 M
BEAFF SKIDM	ONE 903 ERANG	GEOFF SKIDM NETTERGO





### A \$140 BILLION AMERICAN INDUSTRY

**OREGON'S ANNUAL ECONOMIC IMPACT** 

\$4 Billion



\$3 Billion

RV Manufacturers & Suppliers



\$866 Million



\$652 Million

### **SUPPORTS**



Businesses



**20,529**Jobs



\$1 Billion
Wages



\$482 Million

Taxes Paid



18,628 RVs Produced



\$559 Million

In Retail Value



### A \$140 BILLION AMERICAN INDUSTRY

### ANNUAL ECONOMIC IMPACT



\$74 Billion



\$31 Billion



\$36 Billion
RV Campgrounds & Trave





31,540 Businesses



678,114



\$48 Billion



\$14 Billion



600,000 RVs Produced



### 65 MILLION AMERICANS PLAN ON GOING RVING IN THE NEXT YEAR



TOWABLE





10%

MOTORIZED







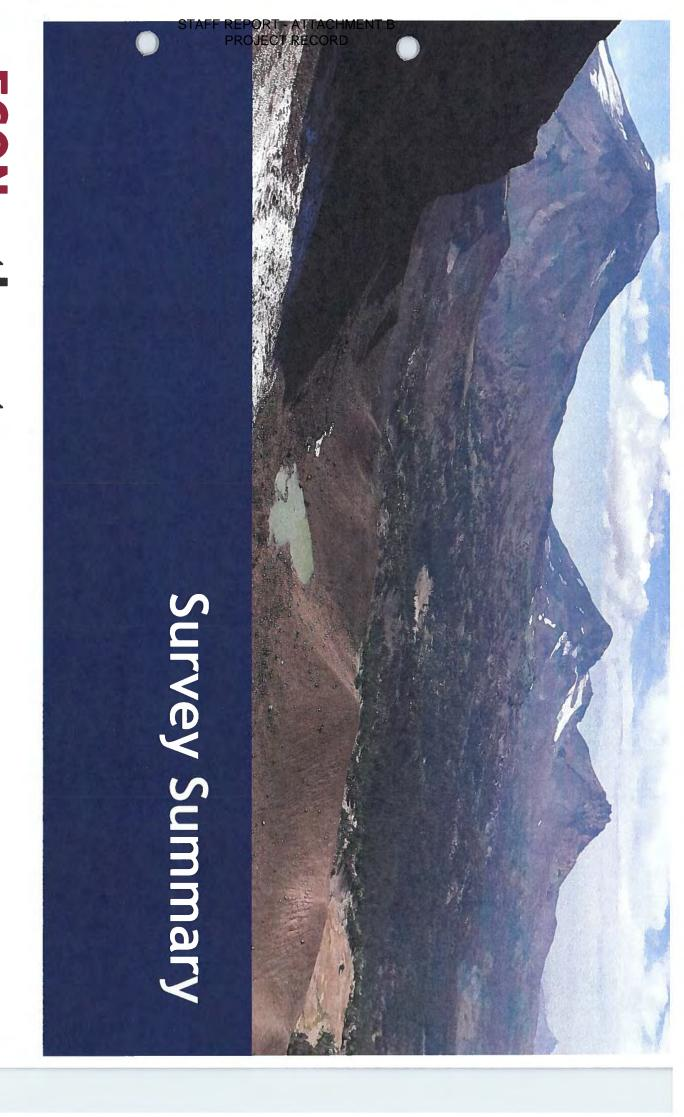


### Sisters Visitor Opportunities Study

Survey Results

**ECONorthwest** 

ECONOMICS · FINANCE · PLANNING



Survey Opened

August 12, 2021

Survey Closed
September 8, 2021

Survey Intercepts Conducted

Fri, August 13 - Mon, August 16, 2021

- Intercept sites included:
- Local restaurants and shops (Three Creeks Brewery, Sisters Coffee, Sisters Bakery)
- Trails, trailheads and rec sites (Peterson Ridge, Wychus Creek, Three Creek Lake, Suttle Lake
- Black Butte Ranch and Camp Sherman
- Online distribution via email lists and social media:
- Creekside Campground, Sisters Folk, Quilt Festival, others

### This survey is being conducted by ECONorthwest on behalf of Crosscurrent Collective and the Sisters Destination Management project team that includes:

Survey Card

City of Sisters

Sisters Chamber of Commerce

Sisters Country Economic Development

Central Oregon Visitors Association


U.S. Forest Service



Please take this survey by September 6, 2021

https://www.surveymonkey.com/r/YXGQQY

1




### **Sisters Visitor Opportunities Study**

Trip Overview

1. Are you:

- A permanent resident of the Sisters area (Sisters, Black Butte, Camp Sherman)
- A temporary or seasonal resident of the Sisters area
- A visitor to the Sisters area



## Survey Response Rates

### Total respondents:

Total collected on-site:

259

1,470

Total collected online:

1,211

Incomplete surveys:


Total completed surveys:

(207)

1,263

### Notes and Caveats:

- and Creekside CG Majority of respondents were from events (folk festival, quilt show)
- Survey includes visitors to Sisters within previous 3 years.
- only and full surveys are presented here. campground visitors are different. Results from both the on-site Visitor characteristics and motivations for festival, event, and



# Survey Respondents by State/County

## Total Responses by State/Region

East:	South:	Midwest:	Other western states:	California:	Washington:	Oregon:
24	26	34	90	140	171	721

STAFF REPORT - ATTACHMENT B

### Top 5 counties:


			-
		7	18
	C	٧	
		+	
	-	₹	
	_	,	
	0	1	
	-		
		3	
		5	
	7		
	u	ונ	
	-	)	
	-		4
	-		A
	-	-	
	C	d	
		4	
	100	2	
		4	
	جرا	,	
	~	-	
		J.	•
		7	
	ואוטונווסווומוו ליסטוונץ (דבב)		ø
	V	b	
	H	4	
	V	b	
3	W	Ď	
			03

Clackamas County (96)

Deschutes County (80) Washington County (73)

Lane County (58)

### ECONOMICS - FINANCE - PLANNING



# Key Findings: Overall Summary

improving visitor experience and encouraging repeat visits Visitors to Sisters are in general highly satisfied with their experience, but we find several key areas for

with friends/family or vacation rentals. Visitor profile: Visitors tend to be older, traveling without children, on 3-4 night destination vacations staying

Most popular activities: Restaurants, hiking, shopping, breweries, and visiting parks/natural areas are the most popular activities

Recreation sites: McKenzie Pass/Santiam Pass Scenic Byway, Suttle Lake/Scout Lake, Three Sisters Wilderness, Smith Rock, Black Butte and Metolius River are the most popular recreation sites

<u>factors</u> to visitors when deciding whether or not to visit. Most important factors for visiting: Scenic beauty, relaxation, and local dining were rated most important

among main complaints deterring people from visiting the area more. What visitors disliked: Traffic, lack of availability of restaurants and accommodations, and affordability were

What visitors liked: Restaurants/food, scenic beauty, events, and time spent with family were most common positive feedback from visitors


thinking of Sisters for a longer vacation (6+ nights). Future visits: Most visitors are likely to return and would plan future visits of 3-5 nights. Not many are

choose not to visit again Why would they choose not to return? Distance, cost and crowding are among main reasons people would

# On-Site Respondents vs. All Respondents

those who picked up a survey card at a local business visitors. The on-site sample includes visitors intercepted in-person, and sample, which was heavily weighted towards event and campground representation of the average visitor to Sisters compared to the online Note, we assume that on-site surveys provide a more accurate

sample are included for each quantitative survey question in this In the summary analyses that follow, we use the on-site subsample presentation. written feedback. Graphic results for both the on-site subsample and full the full sample (n=1263) to describe visitor satisfaction, trip planning, and (n=212) to describe visitor characteristics and activity participation, and



### STAFF REPORT - ATTACHMENT B PROJECT RECORD

Visitors primarily stayed in Sisters or Black Butte

Visitor Overview

accommodation Staying with family and friends is the most common type of

Only 27% of visitors stayed at a hotel, motel or resort.

camped About 25% stayed at a private rental and 20% of visitors

destination for 56% of visitors Sisters was a destination trip, rather than a stopover on a trip to another


PCT hikers, are common Most travel by car or camper/RV, but other travelers, such as bikers and

vacations. Visitors tend to be older, traveling without children, on 3 to 4-night

<	
	3
U	)
	Ą
	4
	)
	7
>	
\\\\\\\\\\\\\\\\\\\\\\\\\\\\\\\\\\\\\\	0000

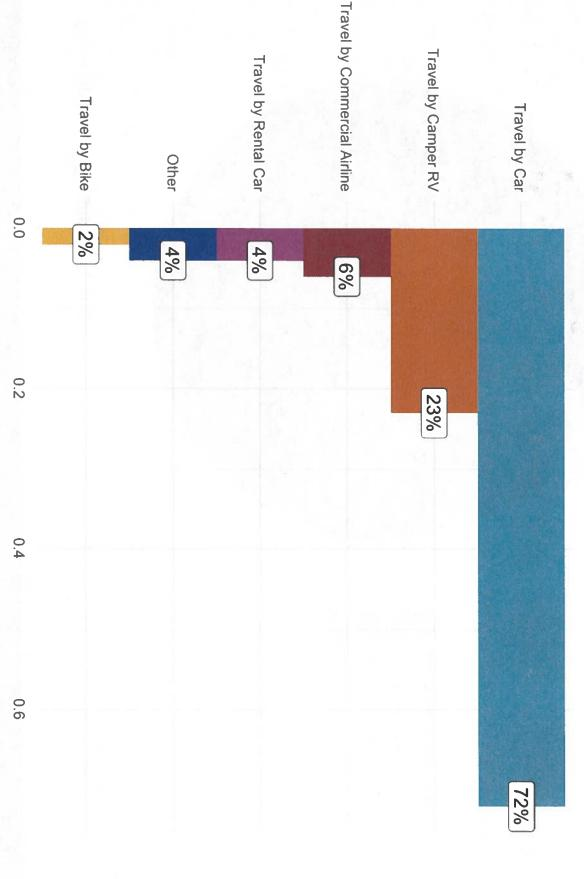
4.6 hours	Average Length of Day Trips
29%	Percent of Visitors on Day Trips
3.8 nights	Average Length of Overnight Trips
71%	Percent of Visitors on Overnight Trips
28%	Percent of Visitors Traveling with Children
0.6	Number of Children
2.6	Number of Adults
3.2	Average Group Size

## How Visitors Traveled to Sisters Area





STAFF REPORT - ATTACHMENT B PROJECT RECORD

## How Visitors Traveled to Sisters Area




### Was Sisters a Destination Trip?

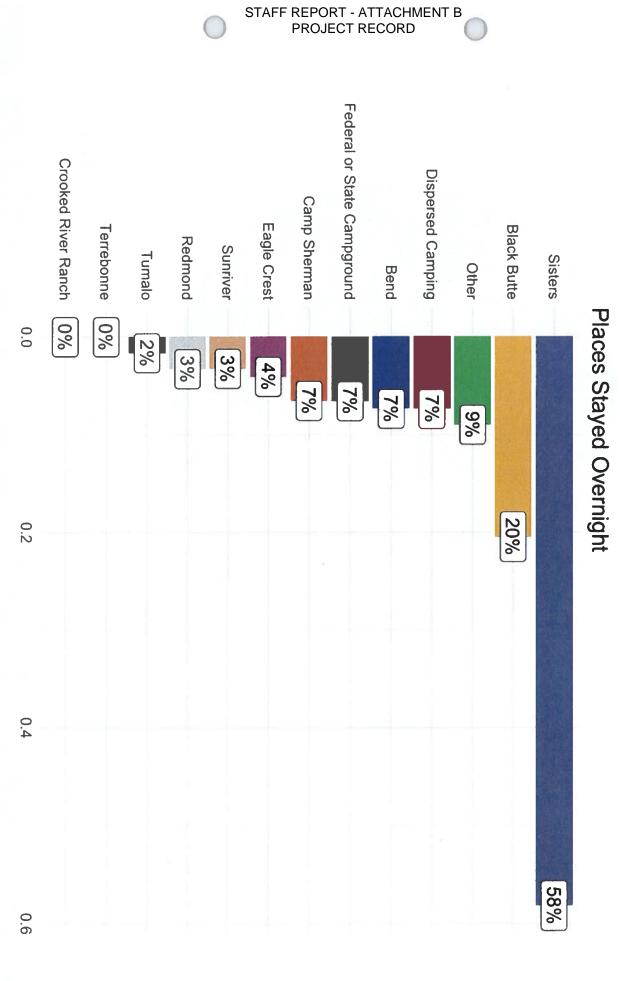




Spur of the Moment Stop


Was Sisters a Destination Trip?



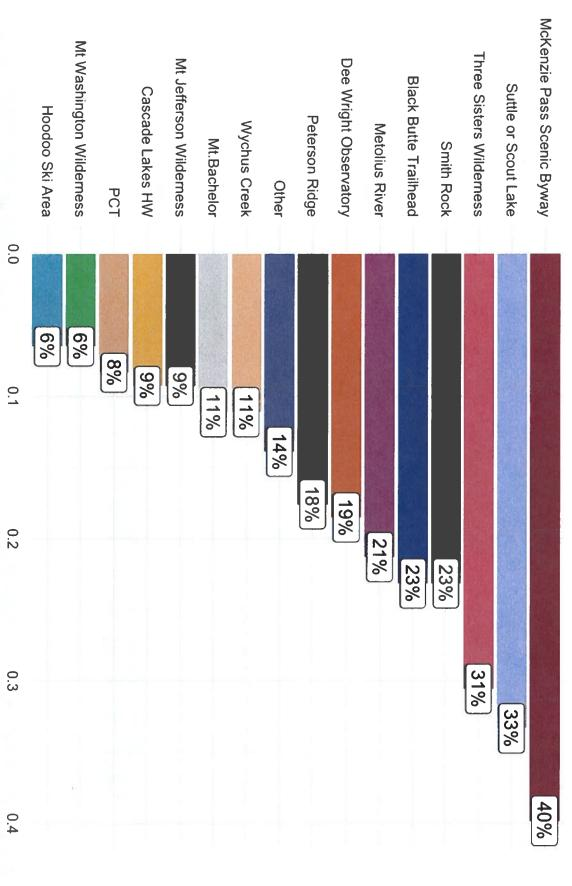


### STAFF REPORT - ATTACHMENT B PROJECT RECORD

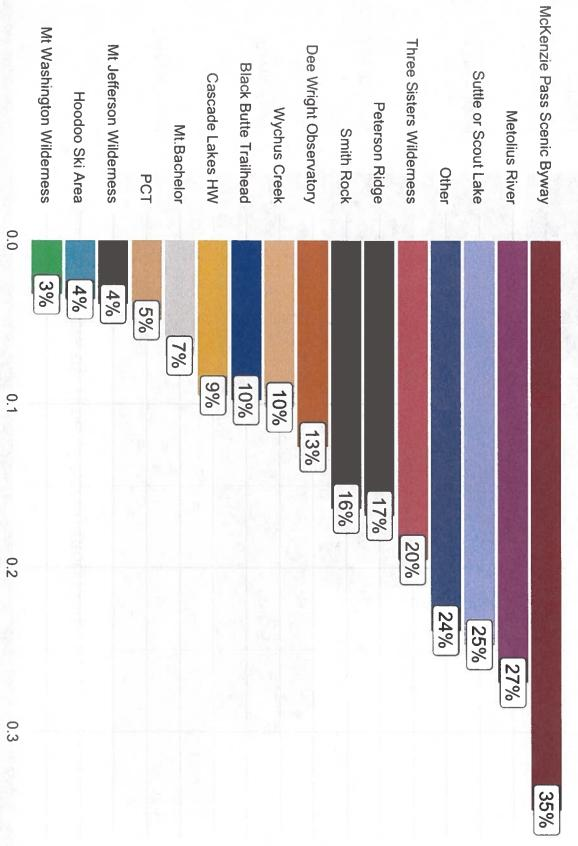
### Places Stayed Overnight




## Parks and Outdoor Recreation Sites Visited



## Parks and Outdoor Recreation Sites Visited





Bed and Breakfast

0%

Private Rental

Hotel or Motel

Resort

6%

43%

Proportion of Visitors by Type of Accommodation



19%



18%



0.0


0.1






### 0.4

## Average Nights Stayed by Type of Accommodation



STAFF REPORT - ATTACHMENT B PROJECT RECORD




# Differences by Visitor Demographics

likely to stay in a campground (36%) than the overall sample (19%). Low-income visitors (less than \$50,000 household income) were **more** 

for all respondents). Low-income visitors took shorter visits to the area (3.3 nights vs. 3.8 night

respondents). nite visitors were more likely to be on day trips (37% vs. 29% for all

(Note: statistical significance of differences across groups was not tested.) Modes of transportation were similar across all races and incomes



## Primary reasons for visiting Sisters area:

Visitor Activities

Outdoor Recreation: 45%

Dining: 23%

Visit family, friends, relatives: 21%


Festival, event or wedding: 8%

Other: 3%

Eating at local restaurants, hiking and shopping are the most common activities


### Top 10 Activities Particpated In

Visitor Activities



## Visitor Activities

## Top 10 Activities Particpated In



Motorized boating

Geocaching Disc golf Attending a wedding

Climbing

Downhill skiing/snowboarding

Horseback riding

Cross country skiing or snowshoeing

Taking a guided tour trip

Attending a conference or business meeting

River rafting

Visiting a ranch

Hunting Snowmobiling

### STAFF REPORT - ATTACHMENT B PROJECT RECORD

Golfing

Participating in a sports competition

Running

Off highway vehicle driving

4.2%

4.7%

### Hiking Shopping Birdwatching Visiting a park Camping Attending a festival or event Backpacking Paddleboarding Visiting a winery or tasting room Road cycling Visit cultural or heritage sites Visiting historical sites **Fishing** Kayaking/canoeing Other **Picnicking** Swimming Viewing wildlife, geology, and botany Leisure bicycling (easy low-traffic pathways) Mountain biking Photography Visiting an art gallery, museum, or theater Visiting a brewery, cidery or distillery Visiting friends, relatives Eating at local restaurant(s)/cuisine Farmers market Activity Percent 13.3% 13.8% 13.9% 16.2% 16.9% 19.6% 19.6% 23.7% 26.5% 28.8% 29.2% 35.4% 37.8% 50.0% 8.2% 8.9% 6.2% 6.7% 6.7% 8.0% 8.1% 7.0% 7.0% 7.7%

Visitor Activities

0.4%

0.8%

1.5% 1.3%

1.0%


1.8%

1.7% 1.7% 4.0% 2.8% 2.8% 2.1%

2.1%


## Visitor Activities

Top 10 Primary Motivators for Visiting Sisters Area



STAFF REPORT - ATTACHMENT B PROJECT RECORD

## Visitor Activities



STAFF REPORT - ATTACHMENT B PROJECT RECORD Attending conferences and/or business meetings

1%

## Visitor Activities

Visiting a brewery / cidery / distillery	Swimming	Kayaking or canoeing	Backpacking	Wildlife / Geology / Botany viewing	Visiting an art gallery, museum or theater	Photography	Attending a wedding	Leisure bicycling (easy low-traffic pathways)	Fishing	Road cycling	Attending or participating in a sports competition	Shopping	Hiking	Eating at local restaurant(s)/cuisine	Other	Mountain biking	Visiting friends, relatives	Camping	Attending a festival or event	Primary Activity
1%	1%	1%	1%	1%	1%	1%	1%	1%	1%	2%	2%	4%	6%	7%	7%	9%	9%	12%	32%	Percent

factors to visitors. Scenic beauty, relaxation, and local dining were rated most important Why did visitors choose to come?

Visitor Satisfaction

### How satisfied were they?

visitors. Satisfaction ratings exceeded importance ratings for all factors rated by

### Exceeding expectations:

culture, and visiting a farm or ranch most exceeded the average ratings for Learning about the cultural history of the area, viewing local art and importance

## Possible room for improvement:

satisfaction rating relative to their importance Local restaurants, affordability, and outdoor recreation had the lowest

## Visitor Satisfaction

## How Important Were the Following Factors in Deciding to Visit?



A Place to Relax

Outdoor Recreation

**Eating at Local Restaurants** 

Affordability and Ease of Access

STAFF REPORT - ATTACHMENT B PROJECT RECORD


Viewing Local Art and Culture

Visiting Family, Friends and Colleagues

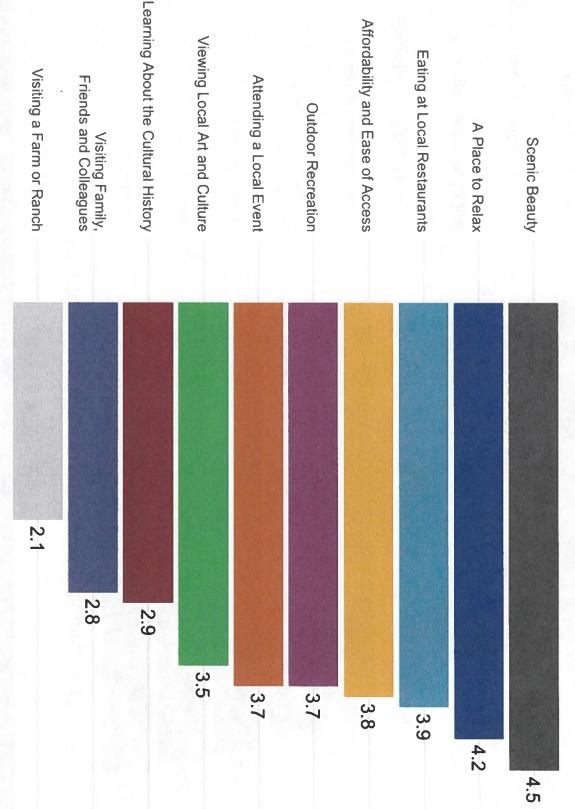
Learning About the Cultural History

Attending a Local Event

Visiting a Farm or Ranch



## How Important Were the Following Factors in Deciding to Visit?



## Visitor Satisfaction

## How Satisfied Were Visitors with the Following Qualities?



A Place to Relax

**Outdoor Recreation** 

Visiting Family, Friends and Colleagues

Eating at Local Restaurants

STAFF REPORT - ATTACHMENT B PROJECT RECORD


Affordability and Ease of Access

Viewing Local Art and Culture

Learning About the Cultural History


Attending a Local Event


Visiting a Farm or Ranch




### STAFF REPORT - ATTACHMENT B PROJECT RECORD

## How Satisfied Were Visitors with the Following Qualities?







Types of activity participation were similar across races and incomes.


Differences by Visitor Demographics

sample. Low-income visitors were more likely to go camping than the overall

less likely to go hiking than the overall sample. Nonwhite visitors were slightly more likely to do shopping and biking, and

SCORP (2018) shows racial minorities have less access to info about outdoor recreation and less exposure to outdoor recreation

Visitor satisfaction was similar across races and incomes.



# Trip Planning and Future Visits

advertising and information for visitors Word of mouth and personal experience provided some of the best

This is what the current average length is (3.8 nights). Future visitors were most likely to want to stay 3-5 nights on a future visit.


swimming) in future visits, but were less likely to have done so on their last Visitors want to participate in water-based recreation (kayaking, SUP, and

**vacation** (only 13% said they would visit for 6+ nights) Respondents generally did not view Sisters as a destination for a full

\$217 per party per night on overnight visits to Sisters. On average, visitors spent about \$133 per party per day on day visits and

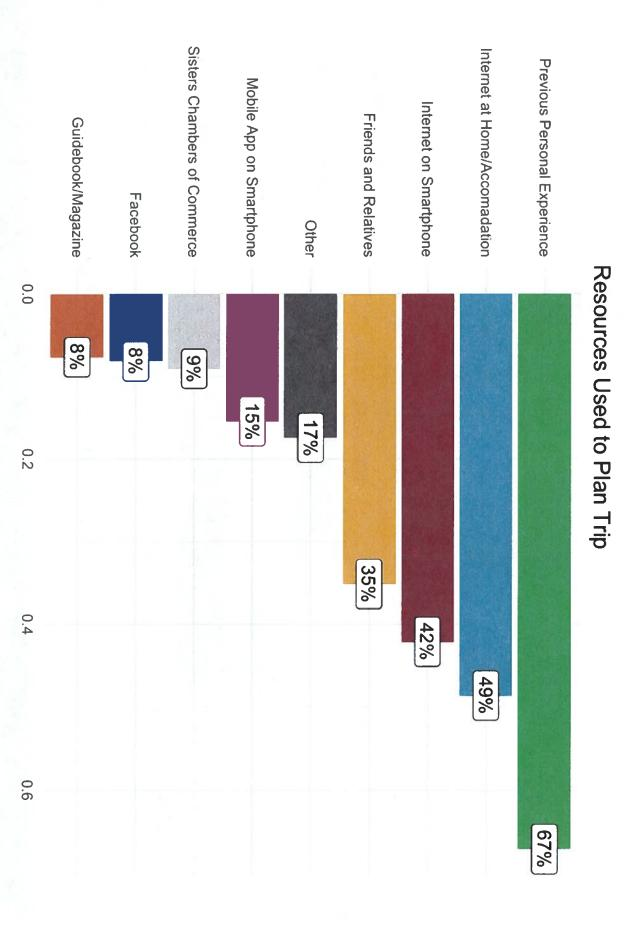
visitors were much less likely to consider visiting Sisters for an event. Event successes: event visitors are likely to return for events. Non-event

# rip Planning and Future Visits




STAFF REPORT - ATTACHMENT B PROJECT RECORD


## Irip Planning and Future Visits



## How Long Would a Future Trip Be?


Irip Planning and Future Visits






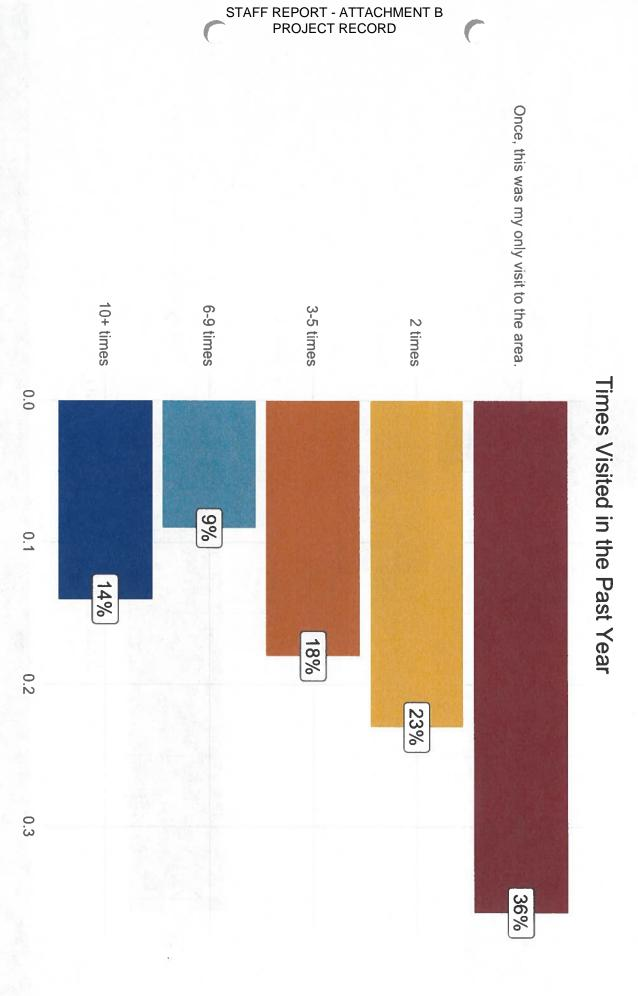
# Trip Planning and Future Visits

How Long Would a Future Trip Be?






# Irip Planning and Future Visits




# Trip Planning and Future Visits





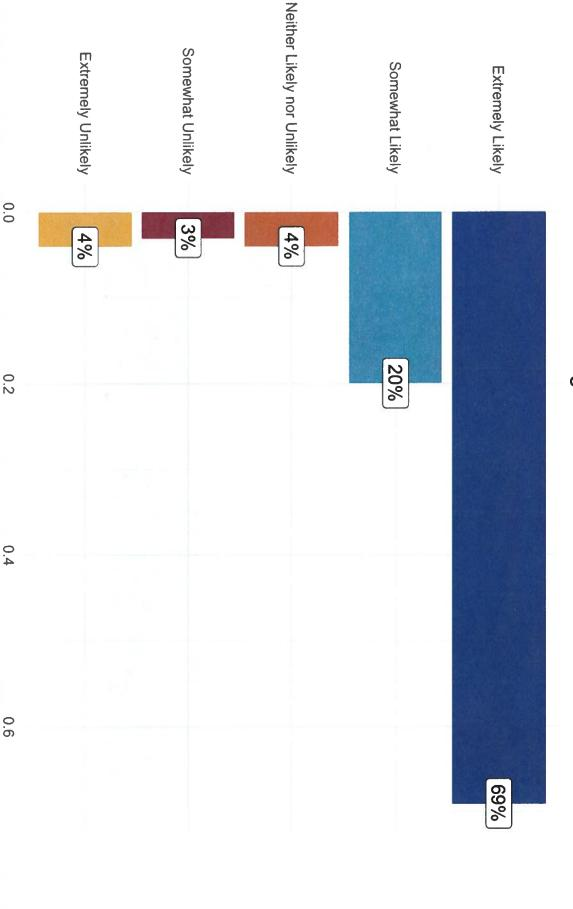
# rip Planning and Future Visits



STAFF REPORT - ATTACHMENT B PROJECT RECORD

# Trip Planning and Future Visits

## Likelihood to Visit Again in the Next Two Years



STAFF REPORT - ATTACHMENT B PROJECT RECORD

56%

STAFF REPORT - ATTACHMENT B PROJECT RECORD

Companion/Family Prefers Other Things

11%



0.0

0.2

0.4

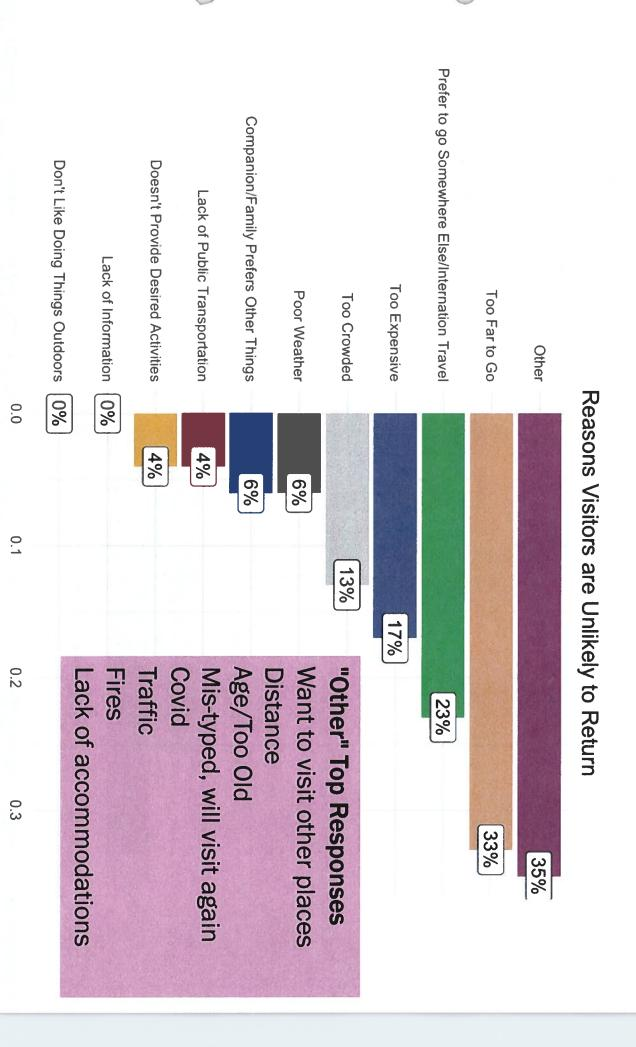
Don't Like Doing Things Outdoors  $\left\{0\%\right\}$ 

Lack of Information

0%

Other 0%

## Trip Planning and Future Visits

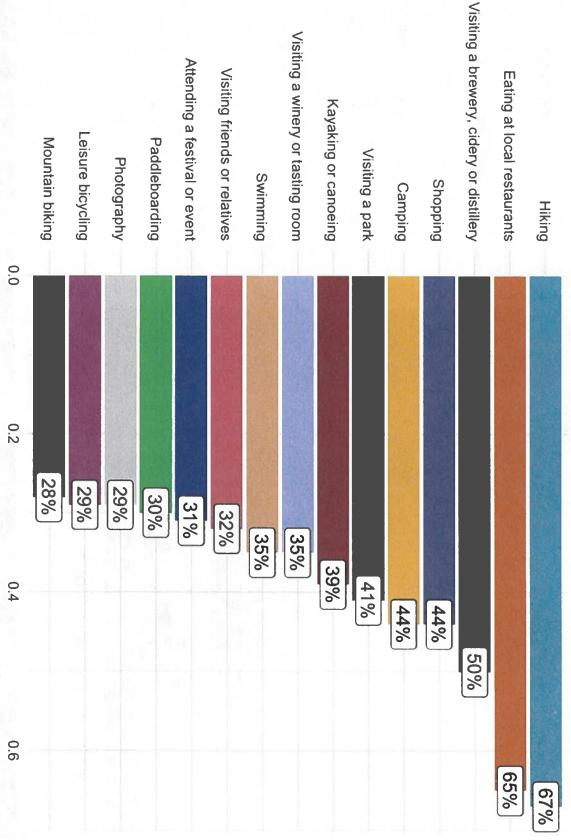


STAFF REPORT - ATTACHMENT B

PROJECT RECORD

# Irip Planning and Future Visits






STAFF REPORT - ATTACHMENT B

PROJECT RECORD

## Irip Planning and Future Visits

## Activities People Would Like to Do on Future Visits



2%	Consider establishing a pusiness or residence
2%	
2%	Snowmobile
2%	Hunting
2%	Motorized boating
3%	Attending a conference or business meeting
3%	Geocaching
3%	Climbing
4%	Disc golf
6%	Other
6%	Guided tour trip
6%	Sports competition
6%	Off highway driving
7%	Visiting a ranch
7%	Running
7%	Horseback riding
8%	Downhill skiing, snowboarding
8%	Golfing
11%	Cross country skiing, snowshoeing
11%	River rafting
12%	Road cycling
13%	Backpacking
14%	Birdwatching
15%	Paddleboarding
18%	Visiting cultural heritage sites
18%	Fishing
20%	Attending a farmers market
20%	Swimming
21%	Visiting historical sites
21%	Picnicking
23%	Wildlife geology and botany viewing
23%	Photography
23%	Mountain biking
24%	Visiting a winery or tasting room
26%	Kayaking or canoeing
27%	Visiting an art gallery, museum, or theatre
27%	Leisure bicycling
28%	Visiting friends or relatives
33%	Visiting a park
40%	Visiting a brewery, cidery or distillery
43%	Camping
49%	Hiking
51%	Shopping
55%	Attending a festival or event
67%	Eating at local restaurants
Percent	Activity

rip Planning and Future Visits

# Differences by Visitor Demographics


shopping and visit the farmer's market than the overall sample. Low-income visitors were more likely to want to eat at local restaurants, go

- -> Low-income visitors are less likely to want to go hiking in the
- expensive than the average visitor. -> Low-income visitors were 2.4x more likely to rate Sisters as too

Sisters area in the next two years Nonwhite respondents were less likely to be "extremely likely" to visit the

(60% of nonwhite respondents, vs. 69% of all respondents and 79% of all on-site respondents).


## Economic Impact




62

## Economic Impact


Money Spent Per Party Per Trip: Hotel and Vacation Rental Guests




STAFF REPORT - ATTACHMENT B PROJECT RECORD



## Economic Impact





## Visitors Liked

## Visitors Disliked

Restaurants, bars and dining

Traffic and parking

Natural beauty

**Events and festivals** 

STAFF REPORT - ATTACHMENT B

PROJECT RECORD

Lack of availability of restaurants

accommodations


Lack of availability or expense of


Relaxation and family time

Situational-covid, smoke, staffing

Nice lodging and access to outdoor recreation


Cost or expense





-eedback: What Visitors Enjoyed

# Feedback: Difficulties Encountered by Visitors



## Quotes: What Visitors Enjoyed

- Hiking to surrounding waterfalls and taking walks through Sisters. Also enjoyed the restaurants.
- Music, picnic in the park in the center of town enjoying food from a local restaurant.
- I enjoy so much about the Sisters area, and used to live there. The Folk hiking, backpacking, skiing, all things outdoors! Fest was my reason for my last trip, but I also go for the wilderness
- I like the Sister Creekside CG. there is a bit of traffic noise, but nice campground, close to Peterson Ridge trails and easy shopping!
- Trails close to town, easy access to great food
- school and we biked to our musical events on well maintained bike Well-organized folk festival. Very accommodating camping at the high
- attend. In 2018 I was finally able to attend this spectacular event. The quilt show and classes have been a lifelong dream of mine to

# **Quotes: Difficulties Visitors Faced**

- Too much traffic on Main Street. Noisy. Takes away from the charm of
- left at the intersections of town. started going through the residential streets to keep from having to turn TRAFFIC! Getting out onto the main road to go anywhere was crazy. We
- Bend and drive or ride my bike to Sisters Lodging is sparse and super expensive. that is the main reason I stay in
- I have never been able to actually stay in Sisters, during the Quilt Show week, because the hotels etc. fill up so quickly.
- stayed in Bend and drove over for the day. Affordable places to stay. Would've liked to stay in Sisters . Instead
- businesses and wish that we could've supported them Many closed restaurants due to staffing. We feel very sorry for local
- of a challenge main route through town makes turning around to back track somewhat Parking is somewhat limited / not clearly marked and traffic on the

# Quotes: Improvements Visitors Want

- More dining options and places to stay.
- Sadly, it's the inability to get accommodation. If I don't have a place to stay near Sisters, I have to day-trip it, and it's a punishingly long day trip from where I live.
- ...encourage hotels to not raise their rates so excessively during the festival. We would have stayed longer.
- Add more places for quick healthy food rather than sit down food. More affordable places to stay overnight. Getting too expensive so I typically make it a day event.
- More biking trail variety. Biking specific trails. Biking shuttle.
- More resorts/hotels near downtown similar to 5 Pines
- Another similar campground in the area, limiting vehicles to the when we weren't cycling) campground, businesses with broader hours (everything was closed
- I wish you could move the highway. I always worry about pedestrians crosswalks? Stop signs? when driving through. Maybe some way to slow down traffic, raised

# Word Cloud: What Visitors Enjoyed Most

Q15 What did you enjoy most about your visit?

Folk Festival Quiet area Sisters Stampede Music trails Visiting friends sister's Everything lovely friendly people river stores also atmosphere bakery weather amazing good riding small town variety Sisters Folk setting festival natural beauty Sisters Quilt Staying bike trails great parks friends Eating event outdoors local Scenery music festival Relaxing work enjoyed tamily community Hiking away beautiful shops restaurants quilt show place Sisters nature quilts fun love go Shopping Attending town Seeing quilts walk RV park Mountain bike Sisters Creekside Campground Peterson Ridge wonderful quality beauty surrounding VIEWS bike race friendly new beautiful scenery Camping Creekside Campground VISITING easy Outdoor Quilt Easy access Sisters Coffee mountains time coffee shop Walking around Black Butte nice Great music people local restaurants around town many beauty area Sisters Outdoor restaurants lots 100d road Seeing Beautiful area

# Word Cloud: Difficulties Visitors Faced

Q16 What was the main difficulty you and/or your group encountered during your trip?

restaurants open Crowded due Covid difficulties challenging Venues use Stayed dinner lot lunch hot many people Closed stay sisters available festival warm Na help reservations little event room Long outside places eat visit camping easy enough problem N Lack go Smoke fires town traffic main many Air quality Traffic town night lodging ry time much


Sisters housing Traffic expensive Nones

weather quilt show good place stay take area year day closed early drive accommodations seating Finding place wanted campground trip really big around Finding Finding restaurant Nothing local Smoke great Covid Parking walk restaurants stay Bend heat much traffic Folk Festival Make Long lines Shops weekend hotel way hard food places one availability restaurants closed cancelled quilt Waiting

# Word Cloud: Improvements Visitors Want

Q17 What improvements could be made to make you a repeat visitor to the Sisters area?

show downtown Sisters Folk Festival Dack repeat visitor OptionS please Keep around S fires event smaller find without accommodations move people definitely come longer Make Open love Sisters return Way Less always left Stay help Nice season Improve Year limited place access Camping much Shops IV parks great home None really Nothing places stay traffic work area Maybe housing go available close try improvements come back affordable sure live Will lodging Visit big think enjoy restaurants hours Better quilt parking one town see Sisters day stop quilt show things love already repeat visitor time know already Will back Bend need main street Campground venues N even food NA RV sitting hotels Covid



Gender: 68 percent female

Non-Binary Other

<1% <1%

68%

31%

Female

Male

Gender

Percent

Demographics

Age:	•
66 percent aged 51	
t aged	
51 8	
and over	
over	
21-3	

Ages	Percent
Under 20	9%
21-30	6%
31-40	10%
41-50	9%
51-60	18%
61+	48%

\$100 000	Income: 52 percent made over

Income	Percent
\$150,000+	27%
\$100,000-\$149,999	25%
\$75,000-\$99,999	19%
\$50,000-\$74,999	18%
\$20,000-\$49,999	8%
Less than \$20,000	2%

Household Status: 44 percent households with adult kids

Demographics

Race: 94 percent white

Ethnicity: 97 percent not Hispanic/Latino

Household Status	Percent
Single, no children	10%
Household (couple, no children)	27%
Household (single or couple)	
w/children living at home	19%
Household (single or couple)	
w/grown children not at home	44%
Race	Percent
Asian, Asian Indian or Pacific	
Islander	2%
Black or African American	<1%
Native American or Alaska Native	<1%
Write In	2%
Two or more races	2%
White/Caucasian	94%


Hispanic/Latino

Percent


Los Angeles







Seattle



Boise



ECONOMICS · FINANCE · PLANNING





1130 SW Morrison St., Suite 318 Portland, OR 97205 503.248.0313 lancastermobley.com

## Memorandum

To:

City of Sisters

From:

Melissa Webb, PE

Date:

December 20, 2023

Subject: 69013 Camp Polk Road Amendment

Trip Generation and Transportation Planning Rule Analysis



RENEWS: 06/30/24

## Introduction

This memorandum reports the findings of a trip generation analysis conducted for a text amendment to the Sisters Development Code for a property located at 69013 Camp Polk Road in Sisters, Oregon. The study reviews the morning peak hour, evening peak hour, and average daily trip generation potential of the site under both the existing allowable land uses and the proposed additional allowable land uses. This memorandum also addresses the Transportation Planning Rule (TPR) to demonstrate that the transportation system is capable of supporting any changes in traffic intensity resulting from the proposed amendment.

## Project Location & Description

The project site, zoned as TC (Tourist Commercial), is located north of E Barclay Drive and west of Camp Polk Road in Sisters, Oregon. The site includes a single tax lot, lot 1101 of map 151004000, which encompasses an approximate total of 4.61 acres. Currently there is one single-family dwelling located on the project site (often referred to as the "Conklin's Guest House").

The project involves leaving the property zoned as TC and including a text amendment to the Sisters Development Code (SDC) to include additional allowable uses in the TC zone. In addition to the parcel mentioned above, the TC zone applies to portions of two other tax lots: 151004BD01901 (currently undeveloped) and 151004BD01900 (currently developed with Cascade Distillery).

Figure 1 presents an aerial image of the nearby vicinity with the project site outlined in yellow.

site could include the development of a 50,200 square foot restaurant. A restaurant this size would be unlikely: for reference, the Sisters Bi-Mart is approximately 36,000 square feet. A review of similar high turnover sit-down restaurants in Sisters shows that the restaurant square footages range between 2,000 and 6,000 square feet. Given the large lot size, a restaurant square footage of 6,000 square feet was assumed, which would be a similar size to Three Creeks Brewing.

Under current zoning, land use code 932 is expected to attract pass-by and diverted trips. Pass-by trips are trips that leave the adjacent roadway to patronize a land use and then continue in their original direction of travel. Like pass-by trips, diverted trips are trips that divert from a nearby roadway not adjacent to the site to patronize a land use before continuing to their original destination. Pass-by trips do not add additional vehicles to the surrounding transportation system; however, they do add additional turning movements at site access intersections. Diverted trips may add turning movements at both site access and other nearby intersections.

Pass-by trip generation was determined by referencing data from the Pass-By and Data Rate Tables in the appendix of the Trip Generation Manual. The following rates were utilized for determining pass-by trip generation:

LUC 932 (High-Turnover (Sit-Down) Restaurant)

- Approximately 43 percent of evening peak hour site trips are assumed as pass-by trips; and
- The average weekday pass-by trip rate is assumed to match the evening peak hour rate.

## **Proposed Zoning Amendment**

To determine trip generation with the proposed zoning amendment, it is assumed that the proposed development following the text amendment may be considered the reasonable "worst-case" development scenario. For the purpose of this analysis, two proposed additional land uses to the TC zone were analyzed and the following assumptions made:

- LUC 411, Public Park it was assumed that the entire 4.61-acre site would be used as a public park.
- LUC 416, Campground/Recreational Vehicle Park it was assumed that a maximum of 80 campsites would be available.

## **Analysis Summary**

The trip generation calculations show that under existing conditions, the subject site could reasonably be developed to generate up to 57 morning peak hour trips, 31 evening peak hour trips, and 368 average weekday trips. Following the text amendment to the development code, looking at a worst-case development scenario, the site could be developed with a campground/recreational vehicle park that could generate up to 17 morning peak hour trips, 22 evening peak hour trips, and 220 average weekday trips.

The trip generation estimates are summarized in Table 2. Detailed trip generation calculations are included as an attachment to this memorandum.



**Table 2: Trip Generation Comparison** 

ITE Carla	land a series	Morning Peak Hour			Evening Peak Hour			D. H. T. C.
ITE Code	Intensity	ln	Out	Total	In	Out	Total	Daily Trips
Current Zoning – Allowed Land Use								
932 – High Turnover (Sit- Down) Restaurant	6,000 SF	31	26	57	33	21	54	644
Pass-By Rate	(-/43%/43%)	-			-14	-9	-23	-276
Total Net Site Trips		32	26	57	19	12	31	368
Proposed Zoning Amendment - Additional Land Uses								
416 – Campground/ Recreational Vehicle Park	80 campsites	6	11	17	14	8	22	220¹
411 – Public Park	4.6 Acres	0	0	0	0	1	1	4

## Table Notes:

Based on the above analysis, following the text amendment to the TC zone in the Sisters Development Code, the development of a campground/recreational vehicle park with a maximum of 80 campsites will not generate more trips than a 6,000 square foot restaurant that can be constructed under existing conditions. In addition, if the entire site acreage was developed as a public park, the estimated number of trips generated would also be fewer than the number of trips that could be generated with a 6,000 square foot restaurant. Furthermore, a restaurant use would only utilize a portion of the site; thus, the potential for trip generation under current zoning would be even greater than what is show in Table 2.

## **Additional Parcels**

The TC zoning district applies to portions of two other tax lots:

The first lot (151004BD01900) is currently developed with Cascade Distillery. Table 1 shows that a distillery is more trip-intensive than either a campground/recreational vehicle park or a public park. With the proposed text amendment changes, a distillery would still be a permitted land use in the TC zone.

The second lot (151004BD01901) is zoned North Sisters Business Park (NSBP) District except for a small corner that is zoned TC. The site is currently undeveloped and is considered "unbuildable" due to being in the runway protection zone associated with the nearby Sisters Eagle Airport.

If the site were ever to be developed in the future, the NSBP district has permitted land uses, such as restaurants and coffee shops, that are more trip-intensive than either of the uses proposed with the amendment to the TC zone (campground/recreation vehicle park or a public park). Furthermore, as demonstrated for the subject site, the proposed text amendment for the TC zone would only add uses that are lower trip generators than what is currently permitted.



<sup>1.</sup> No weekday rate data was provided; therefore, the weekday rate was estimated to be ten times the evening peak hour rate.

## Transportation Planning Rule

The Transportation Planning Rule (TPR) is in place to ensure that the transportation system is capable of supporting possible increases in traffic intensity that could result from changes to adopted plans and land-use regulations. The applicable elements of the TPR are each quote directly in italics below, with responses following.

## 660-012-0060 Plan and Land Use Regulation Amendments

- 1. If an amendment to a functional plan, an acknowledged comprehensive plan, or a land use regulation (including a zoning map) would significantly affect an existing or planned transportation facility, then the local government must put in place measures as provided in section (2) of this rule, unless the amendment is allowed under section (3), (9) or (10) of this rule. A plan or land use regulation amendment significantly affects a transportation facility if it would:
  - (a) Change the functional classification of an existing or planned transportation facility (exclusive of correction of map errors in an adopted plan);
  - (b) Change standards implementing a functional classification system; or
  - (c) Result in any of the effects listed in paragraphs (A) through (C) of this subsection based on projected conditions measured at the end of the planning period identified in the adopted TSP. As part of evaluating projected conditions, the amount of traffic projected to be generated within the area of the amendment may be reduced if the amendment includes an enforceable, ongoing requirement that would demonstrably limit traffic generation, including, but not limited to, transportation demand management. This reduction may diminish or completely eliminate the significant effect of the amendment.
    - (A) Types or levels of travel or access that are inconsistent with the functional classification of an existing or planned transportation facility;
    - (B) Degrade the performance of an existing or planned transportation facility such that it would not meet the performance standards identified in the TSP or comprehensive plan; or
    - (C) Degrade the performance of an existing or planned transportation facility that is otherwise projected to not meet the performance standards identified in the TSP or comprehensive plan.

<u>Response:</u> Subsections (a) and (b) are not triggered since the proposed land use action will not impact or alter the functional classification of any existing or planned facility and the proposal does not include a change to any functional classification standards.

Regarding subsection (c), the proposed text amendment is not projected to increase the morning peak hour, evening peak hour, or average daily trip generation potential of the site. Accordingly, the proposed text amendment is not expected to have a significant impact on the operation of area streets and intersections since there is no expected increase in the peak hour or daily trip generation potential of the site. Therefore, subsection (c) will not be triggered.



## Conclusions

A text amendment to the Sisters Development Code is proposed to include development of additional allowable land uses in the TC zone as well as clarify permissible uses in the zone. The proposed additional allowable land uses are consistent with the purpose of the TC zone shown in SDC 2.12.100.

The proposed text amendment to the Sisters Development Code will not degrade the performance of any existing or planned transportation facility. Accordingly, the TPR is satisfied, and no mitigation is necessary or recommended in conjunction with the proposed text amendment.

## **Attachments**

Trip Generation – Existing Conditions
Trip Generation – Proposed Conditions





## TRIP GENERATION CALCULATIONS Existing Conditions

Land Use: High-Turnover (Sit-Down) Restaurant

Land Use Code: 932 Land Use Subcategory: All Sites

Setting/Location General Urban/Suburban

Variable: 1000 SF GFA Trip Type: Vehicle

Formula Type: Rate

Variable Quantity: 6

## PM PEAK HOUR

*Trip Rate:* 9.05

## AM PEAK HOUR

Trip Rate: 9.57

	Enter	Exit	Lotal
Directional Split	55%	45%	
Trip Ends	31	26	57

	Enter	Exit	Total
Directional Split	61%	39%	
Trip Ends	33	21	54

## **WEEKDAY**

Trip Rate: 107.2

	Enter	Exit	Total
Directional Split	50%	50%	
Trip Ends	322	322	644

Source: Trip Generation Manual, 11th Edition



## TRIP GENERATION CALCULATIONS Proposed Use

Land Use: Public Park

Land Use Code: 411

Land Use Subcategory: All Sites

Setting/Location General Urban/Suburban

Variable: Acres Trip Type: Vehicle Formula Type: Rate

Variable Quantity: 4.6

## AM PEAK HOUR

Trip Rate: 0.02

	Enter	Exit	Total
Directional Split	59%	41%	
Trip Ends	0	0	0

## PM PEAK HOUR

Trip Rate: 0.11

	Enter	Exit	Total
Directional Split	55%	45%	
Trip Ends	0	1	1

## WEEKDAY

Trip Rate: 0.78

	Enter	Exit	Total
Directional Split	50%	50%	
Trip Ends	2	2	4

Source: Trip Generation Manual, 11th Edition



## TRIP GENERATION CALCULATIONS Proposed Use

Land Use: Campground/RV Park

Land Use Code: 416

Land Use Subcategory: All Sites

Setting/Location General Urban/Suburban

Variable: Occupied Campsites

Trip Type: Vehicle

Formula Type: Rate

Variable Quantity: 80

## **AM PEAK HOUR**

Trip Rate: 0.21

	Enter	Exit	Total
Directional Split	36%	64%	
Trip Ends	6	11	17

## PM PEAK HOUR

Trip Rate: 0.27

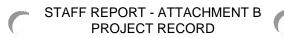
	Enter	Exit	Total
Directional Split	65%	35%	
Trip Ends	14	8	22

## **WEEKDAY**

Trip Rate: 0

	Enter	Exit	Total
Directional Split	50%	50%	
Trip Ends	NA	NA	NA

Source: Trip Generation Manual, 11th Edition




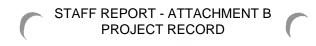
## AFFIDAVIT OF MAILING City of Sisters

STATE OF OREGON DESCHUTES COUNTY

Notice of Public Hame) Julie Pieper , mailed (describe or attach mailing) Notice of Public Her
for file no. TA 24-01 to owners of property in the Sun Ranch Tourist Commercial District
to the following person(s) at the following address(es) (describe or attach) see attached mailing list
The mailing was delivered via (hand, post office, UPS, etc.) United States Postal Service
by Julie Pieper on March 7, 2024
the mailing will be postmarked for (date) March 7, 2024 and will likely reach its
destination before (date) March 14, 2024 according to staff.
This instrument was acknowledged before me on March 8, 2024, by Julie A. Pieper
as Administrative Lead of the City of Sisters.

Notary Public, State of Oregon







## NOTICE OF PUBLIC HEARING

#### **MEASURE 56 NOTICE**

THIS IS TO NOTIFY YOU THAT THE CITY OF SISTERS HAS PROPOSED A LAND USE REGULATION THAT MAY AFFECT THE PERMISSIBLE USES OF YOUR PROPERTY AND OTHER PROPERTIES.

The City of Sisters has determined that adoption of this land use regulation may affect the permissible uses of your property and other properties in the affected zone(s), and may change the value of your property. Despite this cautionary language, which is provided to comply with Ballot Measure 56 (now ORS 227.186), the City of Sisters has not determined that property values will be affected in any way as a result of this action.

Notice is hereby given that the City of Sisters Planning Commission will conduct an in-person public hearing at Sisters City Hall, 520 E. Cascade Avenue, Sisters, on <u>March 21, 2024, at 5:30 PM</u> regarding the applications listed below. The hearing will be held according to SDC Chapter 4.1 and the rules of procedure adopted by the Council and available at City Hall.

Prior to the public hearing, written comments may be provided to Sisters City Hall at 520 E. Cascade Avenue, Sisters (mailing address PO Box 39, Sisters, OR 97759) or emailed to <a href="mailto:mmartin@ci.sisters.or.us">mmartin@ci.sisters.or.us</a>. Comments should be directed toward the criteria that apply to this request and <a href="mailto:must reference the file number">must reference the file number</a>. For additional information, please contact Matthew Martin, Principal Planner at (541) 323-5208 or <a href="mailto:mmartin@ci.sisters.or.us">mmartin@ci.sisters.or.us</a>.

The staff report and recommendation to the hearings body will be available for review at least seven (7) days before the hearing. All submitted evidence and materials related to the application are available for inspection at City Hall. Copies of all materials will be available on request at a reasonable cost. The Planning Commission meeting is accessible to the public either in person or via Zoom online meeting. Meeting information, including the Zoom link, can be found on <a href="https://www.ci.sisters.or.us/meetings">https://www.ci.sisters.or.us/meetings</a>.

PUBLIC HEARING: March 21, 2024 at 5:30 pm

FILE #: TA 24-01

APPLICANT: Ernie Larrabee - Lake House Inn, LLC

**LOCATION:** All of Sun Ranch Tourist Commercial District Including the Following Properties:

Address: 69013 Camp Polk Road / Tax Map and Lot: 15-10-4 1101 Address: 575 E. Sun Ranch Drive / Tax Map and Lot: 15-10-4BD 1900

Address: Unaddressed / Tax Map and Lot: 15-10-4BD 1901

REQUEST: Text Amendments to the Sisters Development Code Chapter 1.3 (Definitions) and

Chapters 2.12 (Sun Ranch Tourist Commercial District). The purpose is to expand and clarify the types of uses allowed in the Sun Ranch Tourist Commercial District and other edits for consistency with the Sisters Development Code. No land use is proposed with these amendments. Any subsequent land use is subject to the land use review process

required by the Sisters Development Code.

**APPLICABLE CRITERIA:** Sisters Development Code (SDC):

Chapter 1.3 - Definitions

Chapter 2.12 – Sun Ranch Tourist Commercial District Chapter 4.1 – Types of Applications and Review Procedures Chapter 4.7 – Land Use District Map and Text Amendments

City of Sisters Urban Area Comprehensive Plan

Oregon Statewide Land Use Goals

**PROJECT WEBSITE:** <a href="https://www.ci.sisters.or.us/community-development/page/text-amendments-sun-ranch-tourist-commercial-district-%C2%A0">https://www.ci.sisters.or.us/community-development/page/text-amendments-sun-ranch-tourist-commercial-district-%C2%A0</a>

Questions or concerns regarding this application should be directed to the Community Development Department at Sisters City Hall. The Planning Commission will consider the staff report all other written and oral testimony and forward a recommendation to the City Council for Council's ultimate approval. The decision criteria and process will occur according to Development Code Chapter 4.1 Procedures and all other applicable Development Code requirements. Failure to raise an issue in person, or by letter before or during the issuance of the decision, or failure to provide statements of sufficient evidence to afford the decision-makers an opportunity to respond to the issue, may preclude an appeal based on that issue with the State Land Use Board of Appeals. All evidence relied upon by staff to make this decision is in the public record and is available for public review at the Sisters City Hall, 520 E. Cascade Avenue, Sisters, Oregon. Copies of this evidence can be obtained at a reasonable cost from the City. TTY services can be made available. Please contact Assistant City Manager Kerry Prosser at 541-323-5213 for accommodations to be made. The Sisters City Hall building is a handicapped accessible facility.

\*Notice to mortgagee, lienholder, vendor or seller: City of Sisters Development Code requires that if you receive this notice it shall be promptly forwarded to the purchaser.



Jon Skidmore c/o Skidmore Consulting, LLC 211 NW Wilminton Ave Bend, OR 97703

Ernie Larrabee c/o Lake House Inn, LLC 160 S. Oak Street #147 Sisters, OR 97759

DUTCH PACIFIC PROPERTIES LP PO BOX 3500, PMB 303 Sisters, OR 97759

SWORDFISH CONSULTING LLC 10574 NW HARDING CT PORTLAND, OR 97229




## AFFIDAVIT OF MAILING City of Sisters

STATE OF OREGON DESCHUTES COUNTY

Votice of Public Hear I (name) Julie Pieper , mailed (describe or attach mailing) Notice of Public Hear
for file no. TA 24-01 to individuals that requested notice
to the following person(s) at the following address(es) (describe or attach) see attached mailing list
The mailing was delivered via (hand, post office, UPS, etc.) United States Postal Service
by Julie Pieper on March 7, 2024
the mailing will be postmarked for (date) March 7, 2024 and will likely reach its
destination before (date) March 14, 2024 according to staff.
This instrument was acknowledged before me on March 8, 2024, by Julie A. Pieper as Administrative Lead of the City of Sisters.

Notary Public, State of Oregon







## NOTICE OF PUBLIC HEARING

Notice is hereby given that the City of Sisters Planning Commission will conduct an in-person public hearing at Sisters City Hall, 520 E. Cascade Avenue, Sisters, on <u>March 21, 2024, at 5:30 PM</u> regarding the applications listed below. The hearing will be held according to SDC Chapter 4.1 and the rules of procedure adopted by the Council and available at City Hall.

Prior to the public hearing, written comments may be provided to Sisters City Hall at 520 E. Cascade Avenue, Sisters (mailing address PO Box 39, Sisters, OR 97759) or emailed to <a href="mailto:mmartin@ci.sisters.or.us">mmartin@ci.sisters.or.us</a>. Comments should be directed toward the criteria that apply to this request and <a href="mailto:must reference the file number">must reference the file number</a>. For additional information, please contact Matthew Martin, Principal Planner at (541) 323-5208 or <a href="mailto:mmartin@ci.sisters.or.us">mmartin@ci.sisters.or.us</a>.

The staff report and recommendation to the hearings body will be available for review at least seven (7) days before the hearing. All submitted evidence and materials related to the application are available for inspection at City Hall. Copies of all materials will be available on request at a reasonable cost. The Planning Commission meeting is accessible to the public either in person or via Zoom online meeting. Meeting information, including the Zoom link, can be found on <a href="https://www.ci.sisters.or.us/meetings">https://www.ci.sisters.or.us/meetings</a>.

PUBLIC HEARING: March 21, 2024 at 5:30 pm

FILE #: TA 24-01

APPLICANT: Ernie Larrabee - Lake House Inn, LLC

LOCATION: All of Sun Ranch Tourist Commercial District Including the Following Properties:

Address: 69013 Camp Polk Road / Tax Map and Lot: 15-10-4 1101 Address: 575 E. Sun Ranch Drive / Tax Map and Lot: 15-10-4BD 1900

Address: Unaddressed / Tax Map and Lot: 15-10-4BD 1901

REQUEST: Text Amendments to the Sisters Development Code Chapter 1.3 (Definitions) and

Chapters 2.12 (Sun Ranch Tourist Commercial District). The purpose is to expand and clarify the types of uses allowed in the Sun Ranch Tourist Commercial District and other edits for consistency with the Sisters Development Code. No land use is proposed with these amendments. Any subsequent land use is subject to the land use review process

required by the Sisters Development Code.

**APPLICABLE CRITERIA:** Sisters Development Code (SDC):

Chapter 1.3 – Definitions

Chapter 2.12 – Sun Ranch Tourist Commercial District Chapter 4.1 – Types of Applications and Review Procedures Chapter 4.7 – Land Use District Map and Text Amendments

City of Sisters Urban Area Comprehensive Plan

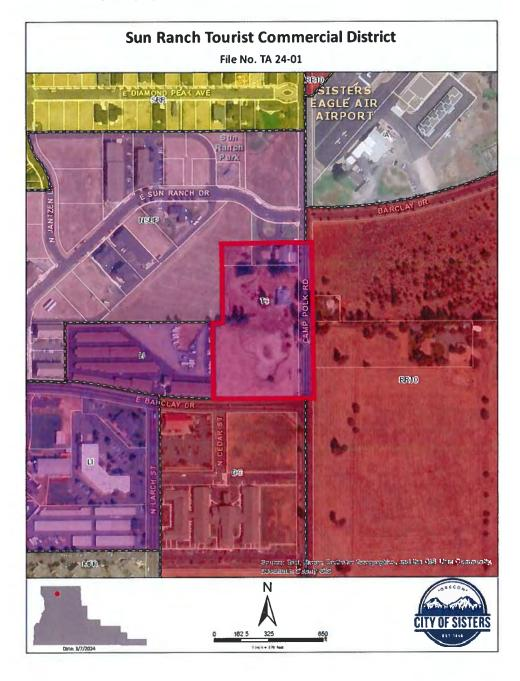
Oregon Statewide Land Use Goals

PROJECT WEBSITE: https://www.ci.sisters.or.us/community-development/page/text-amendments-sun-

ranch-tourist-commercial-district-%C2%A0

Questions or concerns regarding this application should be directed to the Community Development Department at Sisters City Hall. The Planning Commission will consider the staff report all other written and oral testimony and forward a recommendation to the City Council for Council's ultimate approval. The decision criteria and process will occur according to Development Code Chapter 4.1 Procedures and all other applicable Development Code requirements. Failure to raise an issue in person, or by letter before or during the issuance of the decision, or failure to provide statements of sufficient evidence to afford the decision-makers an opportunity to respond to the issue, may preclude an appeal based on that issue with the State Land Use Board of Appeals. All evidence relied upon by staff to make this decision is in the public record and is available for public review at the Sisters City Hall, 520 E. Cascade Avenue, Sisters, Oregon. Copies of this evidence can be obtained at a reasonable cost from the City. TTY services can be made available. Please contact Assistant City Manager Kerry Prosser at 541-323-5213 for accommodations to be made. The Sisters City Hall building is a handicapped accessible facility.

\*Notice to mortgagee, lienholder, vendor or seller: City of Sisters Development Code requires that if you receive this notice it shall be promptly forwarded to the purchaser.



Tom and Joy Newman P.O. Box 2271 Sisters, OR 97759

Lisa Nicol 69127 Chestnut Place Sisters, OR 97759

Luisa Stevens 69742 W Meadow Pkwy Sisters, OR 97759

Jeremy Davis 68880 Chestnut Dr Sisters, OR 97759

Tess Gardner PO Box 2117 Sisters, OR 97759

Craig Pfeiffer 68929 Bay Place Sisters, OR 97759

Craig & Wendy Rullman 69128 Bay Drive Sisters, OR 97759

Scott Hallenberg 15651 National Forest Ln Sisters, OR 97759

#### **Matt Martin**

From: Matt Martin

Sent: Thursday, March 14, 2024 3:52 PM

To: Matt Martin

**Subject:** COURTESY NOTICE - PUBLIC HEARING CANCELED/TO BE RESCHEDULED (FILE NO. TA

24-01)

Follow Up Flag: Follow up Flag Status: Flagged

#### Greetings,

The purpose of this courtesy notice is to inform you that the public hearing before the Sisters Planning Commission regarding Text Amendment file no. TA 24-01(Amendments to the Sisters Development Code Chapter 1.3 (Definitions) and Chapter 2.12 (Sun Ranch Tourist Commercial District)) originally scheduled on March 21, 2024, is **CANCELED** and will be rescheduled. You are receiving this notice because you are the applicant or previously submitted emailed comments on this matter.

On March 7, 2024, the Sisters Planning Commission held a workshop to discuss the proposal with staff in preparation for the public hearing. The Commission decided to cancel the public hearing on March 21 and, instead, hold another workshop to continue the overview of the proposal and review process before proceeding to the public hearing. Said workshop will be held on March 21, 2024, at 4:00pm. More information regarding this workshop can be found on the City of Sisters website at: https://www.ci.sisters.or.us/bc-pc/page/planning-commission-85.

The date for the new public hearing has not been determined. When the date is determined, notice of the public hearing will be provided in accordance with Sisters Development Code Section 4.1.600.

Additional project can be found on the City of Sisters website under Community Development Notable Projects at: <a href="https://www.ci.sisters.or.us/community-development/page/notable-active-projects">https://www.ci.sisters.or.us/community-development/page/notable-active-projects</a>.

For additional information, please contact Matthew Martin, Principal Planner, at (541) 323-5208 or mmartin@ci.sisters.or.us.

#### Thank you,

#### **Matthew Martin, AICP**

Principal Planner

City of Sisters | Community Development Dept. PO Box 39 | 520 E. Cascade Ave., Sisters, OR 97759 Desk: 541-323-5208 | City Hall: 541-549-6022 mmartin@ci.sisters.or.us | www.ci.sisters.or.us



This email is public record of the City of Sisters and is subject to public inspection unless exempt from disclosure under Oregon Public Records Law. This email is also subject to the City's Public Records Retention Schedule.

## **Matt Martin**

From:

jonski826@gmail.com

Sent:

Thursday, March 14, 2024 2:28 PM

To:

Matt Martin

Subject:

TA 24-01 Addendum Submittal

**Attachments:** 

031424 SRTC Text Amendment Memo.pdf; 031424 Exhibit A - Proposed Text

Amendment (Track Changes).pdf; 031424 Exhibit B - Proposed Text Amendments (Clean

Version).pdf; 031424 Text Amendment Detail and Explanation.pdf

Follow Up Flag:

Follow up

Flag Status:

Flagged

Hi Matt,

Please find the following attached to this email:

- 031424 SRTC Amendment Memo
- 031424 Exhibit A Proposed Text Amendments (Track Changes)
- 031424 Exhibit B Proposed Text Amendment (Clean Version)
- 031424 Exhibit C Text Amendment Detail and Explanation

These documents comprise Addendum 1 for this application. Please submit all documents to the record.

If you have any questions, please contact me.

Thank you!

Jon Skidmore 541-350-3783

## **Skidmore Consulting, LLC**

To: Matthew Martin, AICP, Principal Planner

Members of the City of Sisters Planning Commission

From: Jon Skidmore, Skidmore Consulting, LLC

Date: March 14, 2024

Subject: Addendum 1 for City of Sisters File TA 24-1

## <u>Addendum</u>

Please accept this memo and the attached addendum documents and add them to the record for City of Sisters file TA 24-1. The addendum is submitted to the record to help clarify what is proposed with the text amendment. The following items are part of the addendum:

- Addendum 1 Exhibit A Proposed Text Amendment (Track Changes)
- Addendum 1 Exhibit B Proposed Text Amendment (Clean Version)
- Addendum 1 Exhibit C Text Amendment Detail and Explanation

Exhibits A and B show the amendments proposed for the Sun Ranch Tourist Commercial zone in track changes form (Exhibit A) and in a clean format (Exhibit B). Exhibit C is a spreadsheet that contains a point-by-point description of what the existing language in the Sun Ranch Tourist Commercial zone is, what new language is proposed, and then the reasoning for the proposed change. All the documents have the date 03/14/24 in the header to assist with document/version control.

## Process

At the March 7, 2024, City of Sisters Planning Commission workshop, members of the commission asked questions regarding the text amendment process and about various components of the proposed text amendments to the Sun Ranch Tourist Commercial zone (SRTC). Below I address the text amendment process and provide a summary of why Lake House Inn, LLC has applied for the text amendments. Further below, I address some of the other key questions raised.

It was clear that the current Planning Commission has not reviewed an applicant-proposed text amendment. Although this commission hasn't reviewed applicant-initiated text amendments, these applications are quite common in the land use planning process. The entire Sun Ranch area – the North Sisters Business District, the Sun Ranch Residential District, and the Sun Ranch Tourist Commercial zones – were all proposed by the previous landowner. Comprehensive Plans and Zoning Codes are living documents. Routine adjustments to those documents, whether applicant- or municipally driven, are appropriate to reflect changes to communities, market conditions, new state regulations or other items. Some of central Oregon's most successful land development projects had custom zoning districts that were applicant-initiated. In addition to Sun Ranch, the Old Mill District and NorthWest Crossing in Bend

## **Skidmore Consulting, LLC**

are examples of development codes written by the landowners in coordination with the regulating bodies.

There were questions about why the text amendment is proposed. The answer lies in the fact that the property owners have a vision to develop the property in a mixed-use fashion consistent with the purpose of the SRTC but there was disagreement about what uses are permissible within the zone. The mix of uses envisioned includes various potential types of overnight accommodation to meet tourist demand, a tap house or similar, food carts, fire pits, a fishing pond, potentially a pickleball court, and other ideas. One of the key components of this vision is the concept of a boutique, higher-end RV Park that caters to the growing sector of the tourism industry that travels in RVs. The existing SRTC zone contains "Lodging Facilities" as a permitted use and the owner felt that term included an RV Park use.

The City was approached about whether an RV Park could be proposed under the "Lodging Facilities" use. Staff explained that because the "RV Park" use is defined in the Sisters Development Code and not listed specifically as a use in the SRTC, "Lodging Facilities" doesn't include the RV Park use. Staff suggested the applicant-initiated text amendment application route as the way to have the RV Park use considered for inclusion in the SRTC. After conversations with staff about the text amendment, there was support to propose other amendments that would clarify uses permissible on site and create a format that is more consistent with other sections of the code.

When looking at the pages of materials submitted, the changes may look to be substantial. However, there are only three new uses proposed (RV Park & Caretaker's Residence, Hostel, and Park). Another use – Retail Establishments limited to 1000 square feet – is more of a clarification of the amusement use that is in the current SRTC. The remainder of the changes are focused on updating the code language and format of the SRTC to be more consistent with the other sections of the Sisters Development Code. One other notable change is that the applicant seeks to remove the 1900 Rural Farm/Ranch House design standards and revert back to the 1880s Western Design Theme that applies in all other commercial zoning districts.

There were some additional questions asked about the proposal. I address those below.

## Proposed "Lodging Establishment" Term:

The applicant has proposed amending the Sisters Development code to add the term "Lodging Establishment" to provide a consistent, defined term for overnight accommodations in various zoning districts. This definition provides for various approaches to overnight accommodations – from individual cabins to more traditional hotel type structures to "Glamping" options. Other sections of the Sisters Development Code list "Hotel" and "Motel" as permitted uses. However, those terms are not defined in the Sisters Development Code. In initial conversations with staff, there was

## **Skidmore Consulting, LLC**

recognition that a consistent, defined term would be a benefit in the administration of the Sisters Development Code.

The Merriam-Webster Dictionary defines "Hotel" and "Motel" as such:

Hotel - an establishment that provides lodging and usually meals, entertainment, and various personal services for the public.

Motel - an establishment which provides lodging and parking and in which the rooms are usually accessible from an outdoor parking area.

The applicant is willing to discuss the best approach for resolving this issue so that consistent terms and definitions are used to cover various types of lodging accommodations. The proposed "Lodging Establishment" use and definition were proposed to provide clarity, not create confusion.

## RV Park and Length of Stay:

There were several questions related to the length of stay that would be permissible with an RV Park use. Although no specific park rules accompany the proposed text amendment, the applicant is willing to consider a length of stay limit as part of this process to address that concern.

This legislative proposal to amend the Sun Ranch Tourist Commercial district has been submitted to the City of Sisters recognizing that the original zoning district was tailored to a vision based on the market realities almost 20 years ago. The intent of the district, however, has not changed. The Sun Ranch Tourist Commercial zone was created to attract tourists, business travelers, and to create a gathering space for visitors to and members of the Sisters community. The proposed amendments seek to update the zone to better meet changing market and community conditions as well as to create a zoning district more consistent with the remainder of the Sisters Development Code.

I appreciate your questions about and your attention to this proposal. We are committed to working with the community to update the Sun Ranch Tourist Commercial zone in a manner that honors the intent of the district, assures compatibility with surrounding uses, and provides flexibility to meet changing market and community conditions.

Don't hesitate to contact me if you have any questions.

## City of Sisters Planning File TA-24-01 Sun Ranch Tourist Commercial District Text Amendment Application Text Amendment Summary Table

Section	Current Language	Proposed Language	Reason for Change
2.12.100 Purpose	The purposof the Sun Ranch Tourist Commercial district is to establish landmark lodging, dining, and recreation destinations and gathering places for business travelers, tourists and the residents of the area. The district is for commercial properties in transition areas between residential, light industrial and commercial areas. This district establishes commercial uses to complement adjacent mixed-use light industrial and residential districts. Special design standards apply to create a rural ranch setting separate from, but compatible with, the 1880s Western Frontier Architectural Design Theme. Another purpose of this district is to provide flexibility for expansion of lodging facilities and improve accessory components of the commercial lodging establishment such as meeting facilities, restaurant, bar, neighborhood market, etc.	overnight accommodations, dining, entertainment, and recreation and to provide gathering space and uses that attract business travelers, tourists and members of the Sisters community alike.	The purpose statement was edited to highlight the focus on tourismbased uses to attract the traveling public and also highlight the focus on creating gathering space for locals as well. The reference to the early 1900s Rural Farm/Ranch House special design standards was removed as the applicant is seeking to revert back to the 1880s Western Design Theme for any built structures.
2.12.200 Applicability	The standards of the Sun Ranch Tourist Commercial district, as provided for in this section, shall apply to those areas designated Sun Ranch Tourist Commercial district on the City's Zoning Map. All structures within the Sun Ranch Tourist Commercial district shall meet the design requirements contained in the Special/Limited Use Standards in this chapter.		The applicability section is not needed to define where the standards of the Sun Ranch Tourist Commercial district apply. Chapter 2.1 Land Use District Administration of the Sisters Development Code explains how regulations apply within the various zoning districts. This was done for consistency with the remainder of the Sisters Development Code. As a result, the numbering protocol for the remaining sections has changed (ie, 2.1.200 is proposed to be the section for "Uses.")
2.12.300 Permitted Uses	A. Permitted uses. Uses permitted in the TC District are listed in Table 2.12.300 with a "P." These uses are allowed if they comply with the development standards and other regulations of this Code. Being listed as a permitted use does not mean that the proposed use will be granted an exception or variance to other regulations of this Code.	2.12.200 Uses  A. Permitted uses. Uses permitted in the TC District are listed in Table 2.12.1 with a "P." These uses are allowed if they comply with the development standards and other regulations of this Code. Being listed as a permitted use does not mean that the proposed use will be granted an exception or variance to other regulations of this Code.	This section is now 2.12.200 versus 2.12.300 due to deletion of the Applicability section. The word "Permitted" was removed from the title for consistency with the rest of Sisters Development Code. The use-table was retitled as 2.12.1 as it is the first table in this section of the zoning district and was changed to contain the correct reference.
2.12.300 Permitted Uses	B. Special Provisions. Uses that are allowed in the TC District subject to special provisions are listed in Table 2.12.300 with an "SP." These uses are allowed if they comply with the special provisions in Chapter 2.15.	B. <u>Special Provisions.</u> Uses that are allowed in the TC District subject to special provisions are listed in Table 2.12.1 with an "SP." These uses are allowed if they comply with the special provisions in Chapter 2.15.	This section is now 2.12.200 versus 2.12.300 due to deletion of the Applicability section. The proposed language updates the table reference.
2.12.300 Permitted Uses	C. Conditional uses. Uses that are allowed in the TC District with approval of a conditional use permit are listed in Table 2.12.300 with either a Minor Conditional Use "MCU" or a Conditional Use "CU." These uses must comply with the criteria and procedures for approval of a conditional use set forth in Chapter 4.4 of this Code.	C. <u>Conditional uses.</u> Uses that are allowed in the TC District with approval of a conditional use permit are listed in Table 2.12.1 with either a Minor Conditional Use "MCU" or a Conditional Use "CU." These uses must comply with the criteria and procedures for approval of a conditional use set forth in Chapter 4.4 of this Code.	This section is now 2.12.200 versus 2.12.300 due to deletion of the Applicability section. The proposed language updates the table reference.
2.12.300 Permitted Uses	D. Similar uses. Similar use determinations shall be made in conformance with the procedures in Chapter 4.8 – Code Interpretations.	NO CHANGE	This section is now 2.12.200 versus 2.12.300.

## STAFF REPORT - ATTACHMENT B ADDENDEM RECOMM 4/24 Exhibit C

Section	Current Language	Proposed Language	Reason for Change
Table 2.12.1	Cottages. The types of cottages are: 1. Studio, one, and two bedroom detached cottage units. 2. Studio, one, and two bedroom attached cottage units (max. 3 units per building)	Deleted the language in this cell.	Removed the "Cottages" use. When the SRTC was initially proposed, the cottages were meant to be units of overnight accommodation. The City now has a specific definition for cottages that refers to small houses used as accessory dwelling units or in master planned cottage developments. The Hotel & Lodging Establishments use is proposed to allow various types of structures to be used for overnight accomodations - including cottage structures or others as explained below.
Table 2.12.1	Lodging Facilities	Hotel & Lodging Establishments	The Lodging Facilities use is not defined in the Sisters Development Code. The applicant proposes the "Hotel & Lodging Establishments" term to provide for the broad range of lodging options that the "Lodging Facilities" term sought to cover including things like traditional hotel structures, cabins, "glamping" type facilities and other types of lodging.
Table 2.12.1	Office	Hostel	The "Office" use is proposed to be deleted as explained further below. The Hostel use is proposed as it is consistent with the purpose statement and was considered to be covered by the Lodging Facilities use. However, "Hostel" is a defined use in the Sisters Development Code and is therefore added as a separate use.
Table 2.12.1	Office	Accessory Uses.	The proposed code language deletes the "Office" use as it was initially envisioned to be an accessory use to a lodging establishment or other permitted use. Offices in conjunction with permitted uses will still be permitted as an "Accessory Use." The zone was never intended to permit stand-alone office buildings. In keeping with the inter-related nature of the Sun Ranch area, office buildings and similar would be in the Sun Ranch Business Park.
Table 2.12.1	Restaurant, bar and food services.	Eating and Drinking Establishments.	The new language is proposed to provide language that is consistent with other sections of the Sisters Development Code. The City has interpretted the "Eating and Drinking Establishments" term to include a wide array of food service and drinking establishments including food carts, food cart lots, and more traditional "brick and morter" food and beverage establishments.
Table 2.12.1	Saunas, steam rooms, hot tubs, exercise equipment facilities and other spa-related facilities.	Accessory Uses.	The proposed updated code deletes the use listed and is replaced by "Accessory Use." The uses listed are accessory to and customary for Hotel & Lodging Establishments.
Table 2.12.1	Amusement Uses (e.g. game rooms and other entertainment) oriented uses primarily for enjoyment by guests staying in the cottages or lodging facilities within the Sun Ranch Tourist Commercial district including, but not limited to, bicycle rentals, canoe rentals and movie rentals, etc.	Retail sales establishment limited to 1000 square feet.	The Amusement Uses was intended to allow for facilities that would appeal to guests of the property - bike rentals, etc. Most amusement uses envisioned for the SRTC are Accessory Uses - like fire pits or seating areas. The retail sales establishment use was proposed to permit a smaller retail use that would appeal to visitors and would allow for rental and sales of recreational or other items.

# STAFF REPORT - ATTACHMENT B ADDENDUM 4EC03014/24 Exhibit C

Section	Current Language	Proposed Language	Reason for Change
Table 2.12.1	Neighborhood Market	Neighborhood Market	The change proposed is to delete the reference to section 2.12.1000 which contained specific regulations for such uses such as hours of operation and special setbacks. The proposed language deletes that section of the code and ties the use back to its definition in Section 1.3 of the Sisters Development Code.
Table 2.12.1	Laundry Establishment focusing on providing for needs of guests staying in the cottages or lodging facilities within the Sun Ranch Tourist Commercial district.	Accessory Uses.	The initial proposed use is a usual and customary accessory use associated with Hotel and Lodging Establishments, Hostels, and RV Parks.
Table 2.12.1	Multi-use trails and paths.	Accessory Uses.	Trails, paths, and walkways are customary and accessory to Hotel & Lodging Establishments, Hostels, RV Parks and commercial zones in general.
Table 2.12.1	Small chapels, ceremonial pavilions and outdoor seating areas. Such uses designed to accommodate occupancies of 300 persons or more shall require a Conditional Use Review.	Accessory Uses.	The applicant is not seeking to permit a chapel onsite (or other houses of worship). Other uses listed as ceremonial pavilions or outdoor seating areas are accessory and customary uses associated with Hotel & Lodging Establishments, Eating and Drinking Establishments and other permissible uses on site.
Table 2.12.1	Decks, docks and other areas to provide enjoyment of the ponds.	Accessory Uses.	The existing language was focused on minor, recreational use of the ponds onsite. The property posesses certificated water rights. These uses are accessory uses customary to properties that contain water features.
Table 2.12.1	Special events/meeting facility, reception hall or community center. Such uses designed to accommodate occupancies of 300 persons or more shall require a Conditional Use Review.	Community Centers and similar uses.	The proposed language uses the same language that is used in other portions of and is defined within the Sisters Development Code. The Conditional Use review is proposed to be removed as community centers are not required to be reviewed through a conditional use process in other commercial districts.
Table 2.12.1	Cideries, Distilleries, Wineries and Breweries	NO CHANGE	
Table 2.12.1	Similar Uses.	NO CHANGE	
Table 2.12.1	Accessory Uses.	NO CHANGE	
Table 2.12.1	Utility Service Lines.	Deleted the use in this cell. No replacement is proposed.	The term was deleted as utility service lines for infrastructure and dry utility services are customary and appurtenant with development of property. There is no reason to call this out as a permissible use nor would it be appropriate to list building foundations or framing as permissible uses.
Table 2.12.1	Prohibited Uses	Prohibited Uses - auto-dependent uses and drive-through facilities.	The Prohibited Uses section of Table 2.12.1 was updated to be consistent with the Use table in the Downtown Commercial District. The existing SRTC zone prohibits "Auto-oriented uses and drive-through uses." Those terms are not defined. The Prohibited Uses section of table 2.12.1 now contains "auto-dependent uses and drive-through uses" both of which are defined in the Sisters Development Code.
Table 2.12.1	Auto-oriented and drive-through uses.	Deleted the language and replaced with better defined terms as explained above.	See the explanation in the cell above.
Table 2.12.1	Telecommunications equipment, other than telecommunication service lines and cell towers.	Deleted the use in this cell. No replacement is proposed.	If the use isn't contained in the permissible uses section of Table 2.12.1 it isn't permissible.
Table 2.12.1	Industrial, residential, and public and institutional uses except as allowed in Table 2.12.300	Deleted the use in this cell. No replacement is proposed.	If the use isn't contained in the permissible uses section of Table 2.12.1 it isn't permissible.

# STAFF REPORT - ATTACHMENT B ADDENDEM RECOMM 4/24 Exhibit C

Section	Current Language	Proposed Language	Reason for Change
2.1.400 Lot Requirements	Lot requirements for the Sun Ranch Tourist Commercial district will be determined by the spatial requirements for that use, associated landscape areas, and off-street parking requirements.	Lot size determined by spatial requirements for proposed use and associated landscaping and parking.	The language was edited to be more concise. The regulations contained in sections 2.12.400 through 2.12.900 are now contained in proposed table 2.12.2.
2.1.500 Height Regulations	No building or structure shall be hereafter erected, enlarged or structurally altered to exceed a height of 30 feet.	30 feet.	The language was edited to be more concise. The Runway Protection Zone regulations are now referenced as such in the Comments/Other Requirements column: "Compliance with the requirements of the Runway Protection Zone is required (See section 2.11)." The regulations contained in sections 2.12.400 through 2.12.900 are now contained in table 2.12.2.
2.1.600 Setbacks and Buffering	All building setbacks within the Sun Ranch Tourist Commercial district shall be measured from the property line to the building wall or foundation, whichever is less. Decks and/or porches greater than 30" in height that require a building permit are not exempt from setback standards. Setbacks for decks and porches are measured from the edge of the deck or porch to the property line. The setback standards listed below apply to primary structures as well as accessory structures. A Variance is required in accordance with Chapter 5.1 to modify any setback standard.	standards.	This language is proposed to be deleted for various reasons. Setbacks are defined in the Sisters Development Code which includes direction on how they are measured. The building code contains regulations about what portions of structures are subject to setbacks. There is no need to reference the variance process here or elsewhere in the Sun Ranch Tourist Commercial district. The regulations contained in sections 2.12.400 through 2.12.900 are now contained in table 2.12.2.
2.12.700 Lot Coverage	There is no maximum lot coverage requirement, except that complying with other sections of this code (landscape and pedestrian circulation, parking, etc.) may preclude full lot coverage for some land uses.		Simplified the language without losing the intent. The regulations contained in sections 2.12.400 through 2.12.900 are now contained in table 2.12.2
2.12.800 Off Street Parking	The off-street parking requirements for uses in the Sun Ranch Tourist Commercial district may be satisfied by off-site parking lots or garages per Chapter 3.3. Parking Location and Shared Parking. Parking requirements for uses are established by Chapter 3.3 – Vehicle and Bicycle Parking, of the Sisters Development Code.	The off-street parking requirements for uses in the Sun Ranch Tourist Commercial district shall meet the standards in Chapter 3.3 – Vehicle and Bicycle Parking.	The language was edited to be more concise. The regulations contained in sections 2.12.400 through 2.12.900 are now contained in table 2.12.2.
2.12.900 Landscape Standards	A minimum of 10 percent of the gross site area of proposed developments shall be landscaped according to Chapter 3.2 of the Sisters Development Code.	No proposed change.	The regulations contained in sections 2.12.400 through 2.12.900 are now contained in table 2.12.2.

# STAFF REPORT - ATTACHMENT B PROJECT RECORD Addendum 1 March 14, 2024

**Exhibit A** 

## Chapter 2.12 – Sun Ranch Tourist Commercial (TC)

#### Sections:

2.12.100	Purpose
2.12.200	<b>ApplicabilityUses</b>
2.12.300	Permitted Uses Development Standards
2.12.400	Lot Requirements Off-Street Parking
2.12.500	Height Regulations
<del>2.12.600</del>	Setbacks and Buffering
2.12.700	Lot Coverage
2.12.800	Off-Street Parking
2.12.900	Landscape Area Standards
2.12.1000	Special Standards for Certain Uses
2 12 1100	Design Thome

#### 2.12.100 Purpose

The purpose of the Sun Ranch Tourist Commercial district is to establish landmark lodging a variety of uses associated with tourism such as options for overnight accommodations, dining, entertainment, and recreation destinations and and to provide gathering places space and uses that attract for business travelers, tourists, and the residents of the areamembers of the Sisters community alike. The district is for commercial properties in transition areas between residential, light industrial and commercial areas. This district establishes commercial uses to complement adjacent mixed use light industrial and residential districts. Special design standards apply to create a rural ranch setting separate from, but compatible with, the 1880s Western Frontier Architectural Design Theme. Another purpose of this district is to provide flexibility for expansion of lodging facilities and improve accessory components of the commercial lodging establishment such as meeting facilities, restaurant, bar, neighborhood market, etc.

#### 2.12.200 Applicability

The standards of the Sun Ranch Tourist Commercial district, as provided for in this section, shall apply to those areas designated Sun Ranch Tourist Commercial district on the City's Zoning Map. All structures within the Sun Ranch Tourist Commercial district shall meet the design requirements contained in the Special/Limited Use Standards in this chapter.

#### 2.12.300-200 Permitted Uses

## Addendum 1 March 14, 2024 Exhibit A

- A. <u>Permitted uses</u>. Uses permitted in the TC District are listed in Table 2.12.300-1 with a "P." These uses are allowed if they comply with the development standards and other regulations of this Code. Being listed as a permitted use does not mean that the proposed use will be granted an exception or variance to other regulations of this Code.
- B. <u>Special Provisions</u>. Uses that are allowed in the TC District subject to special provisions are listed in Table 2.12.300-1 with an "SP." These uses are allowed if they comply with the special provisions in Chapter 2.15.
- C. <u>Conditional uses</u>. Uses that are allowed in the TC District with approval of a conditional use permit are listed in Table 2.12.300-1 with either a Minor Conditional Use "MCU" or a Conditional Use "CU." These uses must comply with the criteria and procedures for approval of a conditional use set forth in Chapter 4.4 of this Code.
- D. <u>Similar uses</u>. Similar use determinations shall be made in conformance with the procedures in Chapter <u>4.8</u> Code Interpretations.

Table 2.12.300-1_Use Table for the Sun Ranch Tourist Commercial District			
	Permitted/Special Provisions/Conditional Uses	Special Use References	
Commercial			
Cottages. The types of cottages are:  1. Studio, one, and two bedroom detached cottage units.  2. Studio, one, and two bedroom attached cottage units (max. 3 units per building).	<b>P</b>	Section <u>2.12.1000</u>	
Lodging facilities Hotel & Lodging Establishments.	P	-	
Office Hostel	Р	-	
Restaurant, bar and food services. Eating and Drinking Establishments	Р	-	

# Addendum 1 March 14, 2024 Exhibit A

## Table 2.12.300-1 Use Table for the Sun Ranch Tourist Commercial District

Land Use Category	Permitted/Special Provisions/Conditional Uses	Special Use References
Saunas, steam rooms, hot tubs, exercise equipment facilities and other spa-related uses.	P	-
Amusement Uses (e.g. game rooms and other entertainment) oriented uses primarily for enjoyment by guests staying in the cottages or lodging facilities within the Sun Ranch Tourist Commercial district including, but not limited to, bicycle rentals, canoe rentals and movie rentals, etc.Retail sales establishment limited to 1000 square feet.	P	_
Neighborhood Market	P See section 1.3	See Section <u>2.12.1000</u>
Laundry Establishment focusing on providing for needs of guests staying in the cottages or lodging facilities within the Sun Ranch Tourist Commercial district.	₽	See Section <u>2.12.1000</u>
Multi-use trails and paths.	P	-
Small chapels, ceremonial pavilions and outdoor seating areas. Such uses designed to accommodate occupancies of 300 persons or more shall require a Conditional Use Review.	P/CU	-
Decks, docks and other areas to provide enjoyment of the ponds.	₽	-
Special events/meeting facility, reception hall or community center. Such uses designed to accommodate occupancies of 300 persons or more	P <del>/CU</del>	-

# Addendum 1 March 14, 2024 Exhibit A

## Table 2.12.300-1 Use Table for the Sun Ranch Tourist Commercial District

Land Use Category	Permitted/Special	Special Use
	Provisions/Conditional Uses	References
shall require a Conditional Use Review. Community Centers and similar uses.		
Cideries, Distilleries, Wineries and Breweries	Р	_
RV Park, including caretaker's residence.	P See Section 2.15.1700	
<u>Park</u>	<u>P</u>	
Similar uses.	P See section 4.8 Code Interpretations.	-
Accessory uses.	Р	_
Utility service lines.	P	-
Prohibited Uses <u>– auto-dependent uses and drive</u>	-through facilities.	
Auto-oriented uses and drive-through uses.	Р	
Telecommunications equipment, other than telecommunication service lines and cell towers.	Р	
Industrial, residential, and public and institutional uses except as allowed in Table 2.12.300	Р	

Key: P = Permitted SP = Special Provisions

MCU = Minor Conditional Use Permit CU = Conditional Use Permit

E. <u>Formula Food Establishments</u>. The City of Sisters has developed a unique community character in its commercial districts. The City desires to maintain this unique character and protect the community's economic vitality by ensuring a diversity of businesses with sufficient opportunities for independent entrepreneurs. To meet these objectives, the City does not permit Formula Food Establishments within this zone.

# Addendum 1 March 14, 2024 Exhibit A

## 2.12.400 300 Lot Requirements Development Standards

Lot requirements for the Sun Ranch Tourist Commercial district will be determined by the spatial requirements for that use, associated landscape areas, and off-street parking requirements The following property development standards shall apply to all land, buildings, structures, and uses in the Sun Ranch Tourist Commercial District.

## **Table 2.12.2**

Development Standard	Tourist Commercial District	Comments/Other Requirements
Minimum Lot Area	Lot size determined by spatial requirements for proposed use and associated landscaping and parking.	
Height Regulations	30 feet	Compliance with the requirements of the Runway Protection Zone is required  (See section 2.11).
Front Yard Setbacks	At least 10 feet from front property line.	
Side Yard Setbacks	No minimum side yard setback.	
Rear Yard Setbacks	No minimum rear yard setback.	
Lot Coverage	No maximum lot coverage standard but must comply with landscape, parking, and circulation standards.	
Buffering	Any outside storage area including trash/recycling receptables shall be buffered by masonry wall, site obscuring fence or other materials	

## Addendum 1

## March 14, 2024

## **Exhibit A**

	compatible with color of primary structures on site.	
Off-Street Parking	The off-street parking requirements for uses in the Sun Ranch Tourist Commercial district shall meet the standards in Chapter 3.3 – Vehicle and Bicycle Parking.	
Landscaping	A minimum of 10 percent of the gross site area shall be landscaped according to section 3.2 Landscaping and Screening.	

#### 2.12.500 Height Regulations

No building or structure shall be hereafter erected, enlarged or structurally altered to exceed a height of 30 feet.

#### 2.12.600 Setbacks and Buffering

All building setbacks within the Sun Ranch Tourist Commercial district shall be measured from the property line to the building wall or foundation, whichever is less.

Decks and/or porches greater than 30" in height that require a building permit are not exempt from setback standards. Setbacks for decks and porches are measured from the edge of the deck or porch to the property line. The setback standards listed below apply to primary structures as well as accessory structures. A Variance is required in accordance with Chapter 5.1 to modify any setback standard.

#### A. Front Yard Setback

New buildings shall be at least ten feet from the front property line except buildings and structures adjacent to Camp Polk Road or Barclay Drive shall have a minimum of a 20 foot setback from the edge of the right of way.

#### B. Side Yard Setback

## Addendum 1 March 14, 2024

## **Exhibit A**

There is no minimum side yard setback required except where clear vision standards apply. However, structures adjacent to Camp Polk Road or Barclay Drive shall have a minimum of a 20 foot setback from the edge of the right of way. Buildings shall conform to applicable fire and building codes.

#### C. Rear Yard Setback

There is no minimum rear yard setback required except where clear vision standards apply. However, structures adjacent to Camp Polk Road or Barclay Drive shall have a minimum of a 20 foot setback from the edge of the right of way. Buildings shall conform to applicable fire and building codes.

#### D. Buffering

Any outside storage area (including trash/recycling receptacles) associated with a use on any site shall be buffered by masonry wall, site obscuring fencing or other measures using materials that are compatible with the color and materials of the primary buildings on site.

#### 2.12.700 Lot Coverage

There is no maximum lot coverage requirement, except that complying with other sections of this code (landscape and pedestrian circulation, parking, etc.) may preclude full lot coverage for some land uses.

#### 2.12.800 Off-Street Parking

The off-street parking requirements for uses in the Sun Ranch Tourist Commercial district may be satisfied by off-site parking lots or garages per Chapter 3.3. Parking Location and Shared Parking. Parking requirements for uses are established by Chapter 3.3.—Vehicle and Bicycle Parking, of the Sisters Development Code.

#### 2.12.900 Landscape Area Standards

A minimum of 10 percent of the gross site area of proposed developments shall be landscaped according to Chapter 3.2 of the Sisters Development Code.

#### 2.12.1000 Special Standards for Certain Uses

A. Neighborhood Market and Laundry Establishment

A neighborhood market and self-serve laundry establishment shall:

1. Be focused on meeting the needs of the Sun Ranch Mixed Use Community residents, workers and guests.

## Addendum 1

## March 14, 2024 Exhibit A

- Such uses shall not operate past 10:00 p.m.
- 3. Structures housing such uses shall be setback from Camp Polk Road and Barclay Drive by at least 50 feet.
- 4. Structures housing such uses shall not exceed 1000 square feet, excluding storerooms.

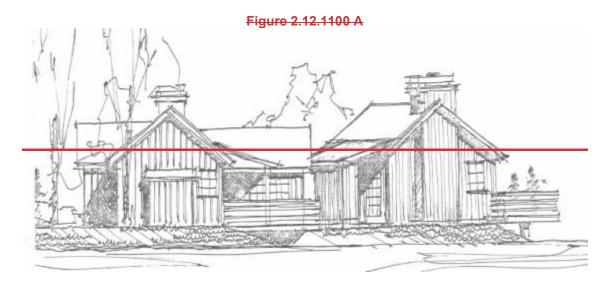
#### B. Cottages

1. A maximum of 30 cottage units are permitted in the Sun Ranch Tourist Commercial Zone.

#### 2.12.1100 Design Theme

A. All structures proposed within the Sun Ranch Tourist Commercial district shall be consistent with the early 1900's Rural Farm/Ranch House design standards outlined below. Figures 2.12.1100 A and B provide illustrations of examples of architectural styles that are consistent with the theme.

- 1. Era. Rural farm and ranches of the early 1900s.
- 2. <u>Architecture</u>. Buildings shall be designed to emulate rural farm and ranch outbuildings of the era. Such buildings typically have simple gable and shed roof forms, small pane wood windows and wooden doors.
- 3. <u>Exterior Materials</u>. Rough sawn boards and/or board and batten walls, rough stone and brick. Dimensional composition shingle roofs.
- 4. Roof Pitches. A majority of 8:12 pitched main roof forms, with 6:12 and 4:12 sheds.



Addendum 1
March 14, 2024
Exhibit A

Figure 2.12.1100 B



## Addendum 1 March 14, 2024

## **Exhibit A**

Addition to Chapter 1.3.300 Meaning of Specific Words and Terms

<u>Lodging establishment</u> - any hotel, motel, resort, building, or structure that is used to provide sleeping accommodations to the public for charge.

## Chapter 2.12 – Sun Ranch Tourist Commercial (TC)

#### Sections:

2.12.100 Purpose2.12.200 Uses2.12.300 Development Standards2.12.400 Off-Street Parking

## 2.12.100 Purpose

The purpose of the Sun Ranch Tourist Commercial district is to establish a variety of uses associated with tourism such as options for overnight accommodations, dining, entertainment, and recreation and to provide gathering space and uses that attract business travelers, tourists, and members of the Sisters community alike.

#### 2.12.200 Uses

- A. <u>Permitted uses</u>. Uses permitted in the TC District are listed in Table 2.12.1 with a "P." These uses are allowed if they comply with the development standards and other regulations of this Code. Being listed as a permitted use does not mean that the proposed use will be granted an exception or variance to other regulations of this Code.
- B. <u>Special Provisions</u>. Uses that are allowed in the TC District subject to special provisions are listed in Table 2.12.1 with an "SP." These uses are allowed if they comply with the special provisions in Chapter 2.15.
- C. <u>Conditional uses</u>. Uses that are allowed in the TC District with approval of a conditional use permit are listed in Table 2.12.1 with either a Minor Conditional Use "MCU" or a Conditional Use "CU." These uses must comply with the criteria and procedures for approval of a conditional use set forth in Chapter <u>4.4</u> of this Code.
- D. <u>Similar uses</u>. Similar use determinations shall be made in conformance with the procedures in Chapter <u>4.8</u> Code Interpretations.

## **Table 2.12.1 Use Table for the Sun Ranch Tourist Commercial District**

Land Use Category	Permitted/Special Provisions/Conditional Uses
Commercial	
Hotel & Lodging Establishments.	Р
Hostel	P
Eating and Drinking Establishments	P
Retail sales establishment limited to 1000 square feet.	P
Neighborhood Market	P See section 1.3
Community Centers and similar uses.	P
Cideries, Distilleries, Wineries and Breweries	P
RV Park, including caretaker's residence.	P See Section 2.15.1700
Park	P
Similar uses.	P See section 4.8 Code Interpretations.
Accessory uses.	Р

**Key:** P = Permitted SP = Special Provisions

MCU = Minor Conditional Use Permit CU = Conditional Use Permit

E. <u>Formula Food Establishments</u>. The City of Sisters has developed a unique community character in its commercial districts. The City desires to maintain this unique character and protect the community's economic vitality by ensuring a diversity of businesses with sufficient opportunities for independent entrepreneurs. To meet these objectives, the City does not permit Formula Food Establishments within this zone.

## 2.12.300 Development Standards

The following property development standards shall apply to all land, buildings, structures, and uses in the Sun Ranch Tourist Commercial District.

**Table 2.12.2** 

Development Standard	Tourist Commercial District	Comments/Other Requirements
Minimum Lot Area	Lot size determined by spatial requirements for proposed use and associated landscaping and parking.	
Height Regulations	30 feet	Compliance with the requirements of the Runway Protection Zone is required (See section 2.11).
Front Yard Setbacks	At least 10 feet from front property line.	
Side Yard Setbacks	No minimum side yard setback.	
Rear Yard Setbacks	No minimum rear yard setback.	
Lot Coverage	No maximum lot coverage standard but must comply with landscape, parking, and circulation standards.	
Buffering	Any outside storage area including trash/recycling receptables shall be buffered by masonry wall, site obscuring fence or other materials compatible with color of primary structures on site.	

## Addendum 1 March 14, 2024 Exhibit B

Off-Street Parking	The off-street parking requirements for uses in the Sun Ranch Tourist Commercial district shall meet the standards in Chapter 3.3 – Vehicle and Bicycle Parking.	
Landscaping	A minimum of 10 percent of the gross site area shall be landscaped according to section 3.2 Landscaping and Screening.	

.

Addition to Chapter 1.3.300 Meaning of Specific Words and Terms

<u>Lodging establishment</u> - any hotel, motel, resort, building, or structure that is used to provide sleeping accommodations to the public for charge.

#### **Matt Martin**

**From:** Joe Bessman <Joe@transightconsulting.com>

**Sent:** Thursday, March 14, 2024 12:08 PM

To: Matt Martin

**Subject:** RE: Reguest for Agency Comments - Text Amendments to the Sun Ranch Tourist

Commercial District (File No. TA 24-01)

Follow Up Flag: Follow up Flag Status: Flagged

Hi Matt,

I agree with the December 2023 Lancaster Mobley assessment, my opinion is that, as outlined, the proposed text amendment remains compliant with the Transportation Planning Rule. The types of uses allowed with the amendment are lower in intensity than those already permitted within the zoning.

Thanks, Joe

Joe Bessman, PE Principal, Owner

Transight Consulting, LLC

Bend, Oregon

office: (458) 202-5565 cell: (503) 997-4473

email: joe@transightconsulting.com web: https://transightconsulting.net/

From: Matt Martin <mmartin@ci.sisters.or.us> Sent: Thursday, March 14, 2024 8:19 AM

To: Joe Bessman < Joe@transightconsulting.com>

Subject: RE: Request for Agency Comments - Text Amendments to the Sun Ranch Tourist Commercial District (File No.

TA 24-01)

#### Good Morning Joe-

I wanted to touch base with you to see if you had any comments on these proposed amendments as it relates to transportation analysis. The application included a Trip Generation and Transportation Planning Rule Analysis Memorandum (Exhibit F, Page 131 of the application materials. Please let me know if you have any questions or comments to consider in the staff report.

#### Thank you,

#### Matthew Martin, AICP

Principal Planner

City of Sisters | Community Development Dept. PO Box 39 | 520 E. Cascade Ave., Sisters, OR 97759 Desk: 541-323-5208 | City Hall: 541-549-6022 mmartin@ci.sisters.or.us | www.ci.sisters.or.us



This email is public record of the City of Sisters and is subject to public inspection unless exempt from disclosure under Oregon Public Records Law. This email is also subject to the City's Public Records Retention Schedule.

From: Matt Martin

Sent: Wednesday, February 14, 2024 12:13 PM

**To:** Paul Bertagna c\_isisters.or.us; ehuffman@beconeng.com; pperkins@cec.coop; Randy Scheid
<Randy.Scheid@deschutes.org</pre>; Joe Bessman Joe@transightconsulting.com; Jeff Puller JPuller@sistersfire.com;
Clara Butler clara.butler@osp.oregon.gov; PIKE Brandon Brandon.PIKE@odav.oregon.gov;
ABurkus@republicservices.com

**Cc:** Carol Jenkins <<u>cjenkins@ci.sisters.or.us</u>>; Emelia Shoup <<u>eshoup@ci.sisters.or.us</u>>; Scott Woodford <swoodford@ci.sisters.or.us>

**Subject:** Request for Agency Comments - Text Amendments to the Sun Ranch Tourist Commercial District (File No. TA 24-01)

#### Good Afternoon All,

The City of Sisters Community Development Department has received the land use application described below. The supporting documents submitted with the application and Notice of Application are attached. Please send your comments and recommended conditions of approval to Matthew Martin at <a href="mainto:mmartin@ci.sisters.or.us">mmartin@ci.sisters.or.us</a> by <a href="mainto:Friday">Friday</a>, March 1, 2024, for consideration in the staff report. Please note that public hearings before the Planning Commission and City Council are required for these legislative amendments that will provide additional opportunities to participate.

**File #:** TA 24-01

**Applicant:** Ernie Larrabee - Lake House Inn, LLC

Applicant's

Consultant: John Skidmore - Skidmore Consulting, LLC

**Location:** All of Sun Ranch Tourist Commercial District Including the Following Properties:

Address: 69013 Camp Polk Road / Tax Map and Lot: 15-10-4 1101 Address: 575 E. Sun Ranch Drive / Tax Map and Lot: 15-10-4BD 1900

Address: Unaddressed / Tax Map and Lot: 15-10-4BD 1901

**Request:** Text Amendments to the Sisters Development Code Chapter 1.3 (Definitions) and Chapters

2.12 (Sun Ranch Tourist Commercial District). The purpose is to expand and clarify the types of uses allowed in the Sun Ranch Tourist Commercial District and other edits for consistency with the Sisters Development Code. No land use is proposed with these amendments. Any subsequent land use is subject to the land use review process required by the Sisters

Development Code.

**Applicable Criteria:** Sisters Development Code (SDC):

Chapter 1.3 – Definitions

Chapter 2.12 – Sun Ranch Tourist Commercial District Chapter 4.1 – Types of Applications and Review Procedures Chapter 4.7 – Land Use District Map and Text Amendments

City of Sisters Urban Area Comprehensive Plan.

Oregon Statewide Land Use Goals

Please let me know if you have any questions or need for additional information.

Thank you,

#### **Matthew Martin, AICP**

Principal Planner

City of Sisters | Community Development Dept. PO Box 39 | 520 E. Cascade Ave., Sisters, OR 97759

Desk: 541-323-5208 | City Hall: 541-549-6022 mmartin@ci.sisters.or.us | www.ci.sisters.or.us




This email is public record of the City of Sisters and is subject to public inspection unless exempt from disclosure under Oregon Public Records Law. This email is also subject to the City's Public Records Retention Schedule.

## AFFIDAVIT OF MAILING City of Sisters

STATE OF OREGON DESCHUTES COUNTY

I (name) Matthew Martin	, mailed (describe or attach mailing) Courtesy Notice of
Canceled / To Be Rescheduled Public Hearing (F	ile No. TA 24-01)
to the following person(s) at the following	g address(es) (describe or attach) see attached mailing list
The mailing was delivered via (hand, post	t office, UPS, etc.) United States Postal Service
by Matthew Martin	on 3/14/24
the mailing will be postmarked for (date)	3/14/24 and will likely reach its
destination before (date) 3/19/24	according to staff.
This instrument was acknowledged before	e me on 3/15/24 , by Matthew Martin
as Principal Planner of	the City of Sisters.

Notary Public, State of Oregon





#### COMMUNITY DEVELOPMENT DEPARTMENT

## COURTESY NOTICE PUBLIC HEARING CANCELED/TO BE RESCHEDULED - FILE NO. TA 24-01

March 14, 2024

#### Greetings,

The purpose of this courtesy notice is to inform you that the public hearing before the Sisters Planning Commission regarding Text Amendment file no. TA 24-01¹ originally scheduled on March 21, 2024, is CANCELED. You are receiving this notice because you were previously mailed a notice of public hearing on this matter.

On March 7, 2024, the Sisters Planning Commission held a workshop to discuss the proposal with staff in preparation for the public hearing. The Commission decided to cancel the public hearing on March 21 and, instead, hold another workshop to continue discussing the scope of the proposal and review process before proceeding to the public hearing. Said workshop will be held on March 21, 2024, at 4:00pm. More information regarding this workshop can be found on the City of Sisters website at: <a href="https://www.ci.sisters.or.us/bc-pc/page/planning-commission-85">https://www.ci.sisters.or.us/bc-pc/page/planning-commission-85</a>.

The date for the new public hearing has not been determined. Notice of the public hearing will be provided in accordance with Sisters Development Code Section 4.1.600. Because you are an owner of property in the Sun Ranch Tourist District or have requested mailed notice, the notice of the rescheduled public hearing will be mailed to you 14 days prior the hearing date.

Additional project can be found on the City of Sisters website under Community Development Notable Projects at: <a href="https://www.ci.sisters.or.us/community-development/page/notable-active-projects">https://www.ci.sisters.or.us/community-development/page/notable-active-projects</a>.

For additional information, please contact Matthew Martin, Principal Planner, at (541) 323-5208 or mmartin@ci.sisters.or.us.

<sup>&</sup>lt;sup>1</sup> TA 24-01: Text Amendments to the Sisters Development Code Chapter 1.3 (Definitions) and Chapter 2.12 (Sun Ranch Tourist Commercial District).

#### STAFF REPORT - ATTACHMENT B PROJECT RECORD Mailing List 3/14/24 File No. TA 24-01

Jon Skidmore Skidmore Consulting, LLC 211 NW Wilminton Ave Bend, OR 97703

Ernie Larrabee Lake House Inn, LLC 160 S. Oak Street #147 Sisters, OR 97759

DUTCH PACIFIC PROPERTIES LP PO BOX 3500, PMB 303 Sisters, OR 97759

SWORDFISH CONSULTING LLC 10574 NW HARDING CT PORTLAND, OR 97229

Tom and Joy Newman P.O. Box 2271 Sisters, OR 97759

Lisa Nicol 69127 Chestnut Place Sisters, OR 97759 Luisa Stevens 69742 W Meadow Pkwy Sisters, OR 97759

Jeremy Davis 68880 Chestnut Dr Sisters, OR 97759

Tess Gardner PO Box 2117 Sisters, OR 97759

Craig Pfeiffer 68929 Bay Place Sisters, OR 97759

Craig & Wendy Rullman 69128 Bay Drive Sisters, OR 97759

Scott Hallenberg 15651 National Forest Ln Sisters, OR 97759

#### **Matt Martin**

From:

Linda Warnholtz < llwarnholtz@gmail.com>

Sent:

Saturday, March 16, 2024 4:47 PM

To:

Matt Martin

**Subject:** 

TA 24-01 Sun Ranch

**Follow Up Flag:** 

Follow up

Flag Status:

Completed

#### Matt,

A gentleman on NEXTDOOR recommended this area be used for a tiny home community which is not only a great idea but affordable to young individuals AND couples who can't afford Sunset Meadow as it was supposed to be.

I was at that meeting where George Hale said they would start @ \$350k, Not so.

I have the latest cost information from their realtor with start prices @ \$499k.

What young couple can afford that?

Linda Warnholtz 269 N Wheeler Loop 503-515-4678 Sent from my iPhone

#### **Matt Martin**

From:

Charles Stephens <cmstephens14@icloud.com>

Sent:

Thursday, March 21, 2024 1:09 PM

To:

Matt Martin TA24-01 Input

Subject: Attachments:

TA24-01 Comments\_ Final\_032124.docx.pdf

**Follow Up Flag:** 

Follow up

Flag Status:

Flagged

Good afternoon, Matt. Attached are some initial comments on this docket from the group of folks who used to be known as CATS. I'm sorry it's later than we wanted it to be, but it takes a little while to grasp what's going on and respond appropriately. See you later this afternoon. Charlie

Charlie Stephens
1086 W COLLIER GLACIER DR
SISTERS OR 97759
cmstephens14@icloud.com

#### Memo for the Record

Date: March 21st, 2024

To: Matt Martin, Principal Planner, City of Sisters

From: Dave Bachtel, Zenia Kuzma, Therese Kollerer, Mercedes Murillo, Cathy Russell, Charlie Stephens, Monica Tomosy, and Linda Warnholtz

Re: TA24-01; Proposed Amendments to the Sun Ranch Tourist Commercial Zone regulations in the Sisters Development Code (SDC); Community Input

After a review of the City's public records in this docket and after consideration of the Planning Commission's and City Council's discussion with regard to this docket so far, we offer the following observations, concerns, and questions, while strongly recommending approval of the proposed changes to the SDC.

One can characterize the applicant's proposed SDC changes as making the rules less specific about the types of development the City and presumably its citizens wish to see there. The current code provisions have nothing to do with "the market" (whatever that may be). They are expressions of what the City wishes to see developed in that particular part of the community.

The current Section 2.12.100 is quite clear about certain things.

The term "landmark" in the first sentence is not an accident - it has a specific meaning. According to the American Heritage Dictionary, it means "a prominent identifying feature of a landscape. While a landfill can be a prominent identifying feature of a landscape, when applied to term lodging or dining or recreation, we believe it was meant to have more positive connotations.

This section also notes that this plot is a "transition" property, at the boundary between commercial and light industrial uses and residential uses. It is highly likely that all of the land to the south and east of this property will be developed as residential neighborhoods, as was the land to the north of this property. Based on the proposed SDC changes and applicant's discussion from the Commission's March 7<sup>th</sup> workshop, the developer proposes to plop a luxury RV park into the middle of all of this.

The current language also states an intent for new development in this zone to "complement" adjacent residential, light industrial and commercial uses. An RV park, no matter how upscale the RVs, in no way complements the existing development or that likely to occur to the south and east.

This section also highlights special design standards, expressing a desire of the community for the type of design that would complement nearby uses while lending itself to commercial use. The listed examples of favored accessory uses are clear enough to express the community's desired accessory uses. So there is no reason to remove Section 2.12.200 (Applicability).

If one looks at the uses allowed in the existing SDC, from Table 2.12.300, one finds there almost all of the kinds of development desires for this Zone. The only, and most pertinent, omission is a category that would allow some or all of it to become a park, which should probably be an allowed use in every zone, except perhaps industrial zones. Many of the permitted or conditional uses are a far better use of this land than anything resembling a "lodging establishment" that is an RV park. If a project would in any way resemble an RV park, no matter how much development accessory lipstick is applied, it would be a tragic use of this important piece of Sisters ground.

The proposed change in definition from "Lodging Facilities" to "Lodging Establishments" seems subtle but is problematic. A "facility" implies a permanent physical structure. An "establishment" simply implies a "business," leaving the type of physical facility wide open, a situation that Section 2.12.100 was written to prevent. We presume that is intentional. We read this change as absolutely contrary to the current stated community development intent in Section 2.12.100.

An RV park and related uses are problematic for the City and its citizens in a number of ways:

- 1) Any development that does not build and use permanent structures, that are used year-round, is an exceedingly poor use of the property or contrary to current SDC rules, or both:
  - a) RVs (and food trucks, or any portable vehicle) provide no property tax revenue for the City. They are taxed as chattel property, not a part of the land they sit on.
  - b) RVs cannot be used as rental property or as an STR (see SDC Section 2.15.2700(D)) and cannot be used as a permanent residence (whether this is a desirable regulation or not). Lodging permits require the owners to provide services that protect the public from unsafe or unsanitary conditions (e.g., maintenance, cleaning, and laundry services). These services are not typically provided in commercial RV parks.
  - c) Any development that does not have some substantial permanent structure(s) as its anchor (such as The Barn development downtown) will be at most a 3-season operation, resulting in serious under-utilization of the property and contributing to a lack of winter amenities for the citizens of Sisters, in the heart of what will likely be a surrounding area of residential development. At least some of the allowed retail uses would serve both tourists and the community. Assuming the new language designating a "lodging establishment" doesn't technically exempt the development from paying the City's lodging taxes because of language incompatibility, the amount of lodging tax collected would be very limited, both by the number "lodgings" being leased (each RV is a small house on wheels, taking up considerably more space than a hotel or motel room, all necessarily at ground level), but also because the use would be highly seasonal. One only

has to observe the amount of winter use at the RV park adjacent to the fairgrounds to grasp the highly seasonal nature of such uses.

- d) An RV park development will create almost no new employment, as opposed to many of the desired uses listed in Section 2.12.100.
- e) Under what regulations will the City apply its lodging tax in this case, given that RVs are not licensable as an STR (by current regulations), and they are not a hotel or motel? How does a luxury RV owner who spends winters in Arizona and summers in Sisters at such an RV park development pay the lodging tax when they bring their own lodging?
- 2) There are far better and more appropriate uses for the property, most of which are allowed by current language. In the best of all possibilities, the Conklin home would be restored and house something like the following:
  - a) Cafe
  - b) Museum/gift store with an area for coffee/food.
  - c) Multiple, independently owned stalls or rooms for various goods, preferably locally made.

With the right amenities, it would be a great community resource for the nearby neighborhoods, the airport, and the commercial and industrial businesses in the Sun Ranch development and along Barclay Drive, and a useful stop for travelers along the "alternate route" envisioned for Barclay Drive.)

- d) d) Create an Agrihood (<a href="https://agrihoodliving.com">https://agrihoodliving.com</a>), which would provide homes and a mini-farm, with produce for sale from a store at the Conklin house.
- e) A Cottage development is already allowed, and the property is large enough to accommodate cottages on part of it. As tiny homes, they are a good way for singles or a couple to actually own a home. There are Tiny Home communities in several states. Bend even has one (https://www.hiatushomes.com).

So in summary, any sort of RV park development would be entirely contrary to the expressed desires of the citizens of Sisters in the current SDCs (Section 2.12.100), would not be a transition type of development relative to the surrounding uses, would provide the City and local schools very little tax revenue, would be almost entirely a fair weather use and so grossly underutilize this important property, and adds very little of permanent value to the City. The current zones where RV parks are allowed make some sense. As one can observe in the RV park at the east end of town, RV parks can be made to be compatible with saving our forest canopy if done well. For all of the reasons cited here, this type of development has no place in the Sun Ranch Tourist Commercial District, and so the proposed changes to the SDC are subversive of the intent of the current language – the expressed desires of the citizens of Sisters, which we support. While the proposed use of this property may benefit the developer and owners, it would provide very limited benefit to the City or

its community members. It wouldn't even provide that much of a benefit to the City's tourist trade, compared to a development conducted under the present SDC rules.

We strongly recommend that the Planning Commission and City Council reject all of the proposed TA24-01 changes to the SDC as contrary to the intent of the current Code language, which we support.

Meeting Date: March 21, 2024 Staff: Martin

Type: Workshop Dept: CDD

Subject: Sun Ranch Tourist Commercial Text Amendments - File No. TA 24-01

**Action Requested:** Workshop to continue an overview of the proposed text amendments and review process in preparation for public hearing before the Planning Commission. The workshop is for informational purposes only and is not a forum for deliberating the merits of the proposal.

#### **SUMMARY POINTS**

The Community Development Department has received an application proposing text amendments to Chapters 1.3 and 2.12 of the Sisters Development Code (File No. TA 24-01). The purpose of this workshop is to continue an overview of the proposal and review process in preparation for a public hearing. This staff report includes the following:

- I. BACKGROUND
- II. APPLICATION OVERVIEW
- III. REVIEW PROCESS OVERVIEW
- IV. OTHER RELEVANT INFORMATION
- V. PROJECT RECORD
- VI. NEXT STEPS

#### I. BACKGROUND

The Planning Commission (Commission) held a workshop on March 7,2024<sup>1</sup>, to prepare for a public hearing originally scheduled for March 21, 2024. At the workshop, the Commission expressed interest in more time to understand the details of proposal and review process before initiating the formal public hearing process. Therefore, the public hearing on March 21 is cancelled. When the date of the rescheduled public hearing is determined, notice of the public hearing will be provided as specified in Sisters Development Code (SDC) 4.1.600.

<sup>&</sup>lt;sup>1</sup> 3/7/24 Planning Commission Workshop: <a href="https://www.ci.sisters.or.us/bc-pc/page/planning-commission-74">https://www.ci.sisters.or.us/bc-pc/page/planning-commission-74</a>

#### II. APPLICATION OVERVIEW

The Applicant, Skidmore Consulting, LLC (Jon Skidmore), on behalf of Lake House Inn, LLC (Ernie Larrabee), filed a land use application for Text Amendments to Sisters Development Code Chapter 1.3 - Definitions and Chapter 2.12 - Sun Ranch Tourist Commercial (TC) District. Lake House Inn, LLC is the owner of 69013 Camp Polk Road, a property located in the TC District. The applicant indicates the purpose of the amendments is to expand and clarify the types of uses allowed in the TC District and make other edits for consistency with the Sisters Development Code. In summary, the proposed text amendments include but are not limited to the following key items:

- Define the term "Lodging Establishment" in Chapter 1.3.
- Update the Purpose Statement in Chapter 2.12.
- Add uses permissible in Chapter 2.12 including Lodging Establishment, Hostel, RV Park including caretaker's residence, and Park.
- Remove many listed uses that qualify as "Accessory uses." Examples of this include "Saunas,"
  "Laundry establishment focusing on providing for the needs of guests", and "Multi-use trails and
  paths."
- Remove special standards for neighborhood market, laundry establishment, and cottages.
- Remove the 1900s Rural Farm/Ranch House design theme and by default, implement the City's Western Frontier Architectural Design Theme.
- Changes to the setback requirements.
- Format Chapter 2.12 for consistency with most district chapters of the SDC.

Attached is Addendum 1 to the application as submitted by the applicant on March 14, 2024 (Attachment A). Included as Exhibit C to the addendum is a summary table that details current language, proposed language, and their reason for the amendment. While there are a significant number of changes proposed, staff notes that many are not substantive and only changes to the formatting of the chapter. Staff will provide a detailed overview of this table at the workshop and highlight the substantive changes. Also included in the addendum are track changes and clean versions of the proposed text amendments (Exhibits A and B to Addendum 1). The track changes version identifies removed text with strikethrough and added text with underline.

#### III. REVIEW PROCESS OVERVIEW

The types of applications and review procedures for all land use and development permit applications are outlined in SDC Chapter 4.1<sup>2</sup>. Pursuant to SDC 4.1.200(D), the subject text amendment proposal is a legislative matter subject to the Type IV procedures as outlined in SDC 4.1.600. This is the same process used for city initiated legislative amendments (e.g. Dark Skies Lighting Ordinance). This means there will first be a public hearing before the Commission. At the conclusion of the public hearing, the Commission will provide a recommendation for consideration by the City Council at a required subsequent public hearing. The City Council makes the final decision via adoption of an ordinance. Throughout the review process there is opportunity for the public to provide comments, either in writing at any time or orally at the public hearings.

<sup>&</sup>lt;sup>2</sup> SDC Chapter 4.1: https://www.codepublishing.com/OR/Sisters/#!/SistersDevCode04/SistersDevCode0401.html#4.1

While the review process is the same for applicant and city initiated legislative amendments, the timing of the opportunity for the Planning Commission to evaluate and refine the amendments is different. The Commission has likely become familiar with the city-initiated process that can involve a lengthy process of developing, drafting, and refining the amendments prior to the public hearing. In contrast, for applicant-initiated amendments the applicant has completed the initial steps of developing and drafting the amendments prior to the public hearing. This does not mean the Commission recommendation is limited to an approval or denial of the amendments as drafted. To the contrary, the Commission has the opportunity to recommend refinement of or changes to the amendments they see appropriate. The difference is that instead of discussing refinement or changes before the hearing, the discussion will take place during deliberations following the close of the public hearing.

#### IV. OTHER RELEVANT INFORMATION

At the previous workshop, questions and comments were expressed regarding topics that staff believes are worth addressing in this report. Those topics include:

- Meaning of Specific Words and Terms
- Districts Allowing RV Parks
- No Historic Designation

#### **Meaning of Specific Words and Terms**

The Commission asked about the meaning of several terms used in the SDC and proposal. There are many words and terms used is the SDC that have specific meanings other than as generally defined in the dictionary. The meaning of these specific words and terms are defined in SDC Chapter 1.3<sup>3</sup>. While there may be other specific definitions applicable to this project, staff offers the following for quick reference:

**Accessory use** -A use or activity which is a subordinate part of a primary use and which is clearly incidental to a primary use on a site.

**Auto-Dependent Use** – The use services motor vehicles and would not exist without them, such as vehicle repair, gas station, quick lube/service facilities, car wash, auto and truck sales.

**Formula Food Establishment** – An eating or drinking establishment that: (a) is required by contractual or other arrangements to offer standardized menus, ingredients, food preparation, employee uniforms, interior decor, signage or exterior design; or (b) adopts a name, appearance or food presentation format that causes it to be substantially identical to thirteen or more other establishments regardless of ownership or location.

**Park** – Public or privately owned land set apart and devoted to the purposes of pleasure, recreation, ornament, light and air for the general public. Parks may include picnic areas, playgrounds, indoor recreation facilities, athletic fields, courts, amphitheatres and open space.

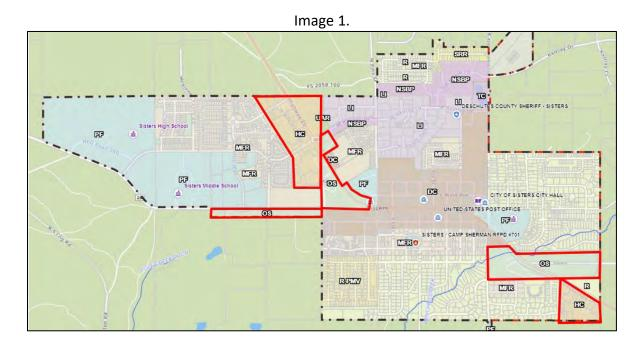
<sup>&</sup>lt;sup>3</sup> SDC Chapter 1.3: <a href="https://www.codepublishing.com/OR/Sisters/#!/SistersDevCode01/SistersDevCode0103.html#1.3">https://www.codepublishing.com/OR/Sisters/#!/SistersDevCode01/SistersDevCode0103.html#1.3</a>

**Recreational Vehicle** – A vehicular type portable structure without permanent foundation, which can be towed, hauled or driven and primarily designed as temporary living accommodation for recreational, camping and travel use and including but not limited to travel trailers, truck campers, camping trailers and self-propelled motor homes.

**Recreational Vehicle Park** – Two or more recreational vehicles located on one lot and as permitted by the underlying zoning district.

#### **Districts Allowing RV Parks**

The Commission inquired about where RV Parks are currently allowed in the City of Sisters. RV Parks are allowed in the Highway Commercial (HC) District and Open Space (OS) District. For reference, Image 1 is a map of the City of Sisters with the HC and OS Districts highlighted in red.



#### **No Historic Designation**

Public comment asserted the applicant's property (69013 Camp Polk Road, Sisters) is a historic property requiring protection and preservation. That is not true. The property contains old structures or may have a history of significance to the community, but this alone does not make it a protected historic resource requiring preservation. To be a protected resource it must be designated on the local (Oregon Land Use Goal 5) historic resource inventory or the National Register of Historic Places. The subject property is not listed on either. Therefore, there are no requirements or standards for preservation that are applicable to the subject property.

#### III. PROJECT RECORD

The complete record for the project will be formally presented to the Commission prior to the public hearing in the packet for that meeting. The record is also available for review at Sisters City Hall and on the project specific page on the City of Sisters webpage.<sup>4</sup>

#### IV. NEXT STEPS

As previously noted, the Commission was scheduled to conduct a public hearing on March 21, 2024, but that hearing has since been canceled. When the date of the public hearing is determined, notice of the public hearing will be provided as specified in Sisters Development Code (SDC) 4.1.600. The staff report will be prepared in advance of the public hearing and available no less than seven (7) prior to the public hearing.

#### **Attachments**

- Attachment A: Application Addendum 1 to City of Sisters File TA 21-01 Dated: 3/14/24
  - Exhibit A Proposed Text Amendment (Track Changes)
  - Exhibit B Proposed Text Amendment (Clean Version)
  - ② Exhibit C Text Amendment Detail and Explanation

<sup>&</sup>lt;sup>4</sup> Project Webpage: <u>www.ci.sisters.or.us/community-development/page/space-age-service-station-proposal</u>

#### **Skidmore Consulting, LLC**

To: Matthew Martin, AICP, Principal Planner

Members of the City of Sisters Planning Commission

From: Jon Skidmore, Skidmore Consulting, LLC

Date: March 14, 2024

Subject: Addendum 1 for City of Sisters File TA 24-1

#### <u>Addendum</u>

Please accept this memo and the attached addendum documents and add them to the record for City of Sisters file TA 24-1. The addendum is submitted to the record to help clarify what is proposed with the text amendment. The following items are part of the addendum:

- Addendum 1 Exhibit A Proposed Text Amendment (Track Changes)
- Addendum 1 Exhibit B Proposed Text Amendment (Clean Version)
- Addendum 1 Exhibit C Text Amendment Detail and Explanation

Exhibits A and B show the amendments proposed for the Sun Ranch Tourist Commercial zone in track changes form (Exhibit A) and in a clean format (Exhibit B). Exhibit C is a spreadsheet that contains a point-by-point description of what the existing language in the Sun Ranch Tourist Commercial zone is, what new language is proposed, and then the reasoning for the proposed change. All the documents have the date 03/14/24 in the header to assist with document/version control.

#### Process

At the March 7, 2024, City of Sisters Planning Commission workshop, members of the commission asked questions regarding the text amendment process and about various components of the proposed text amendments to the Sun Ranch Tourist Commercial zone (SRTC). Below I address the text amendment process and provide a summary of why Lake House Inn, LLC has applied for the text amendments. Further below, I address some of the other key questions raised.

It was clear that the current Planning Commission has not reviewed an applicant-proposed text amendment. Although this commission hasn't reviewed applicant-initiated text amendments, these applications are quite common in the land use planning process. The entire Sun Ranch area – the North Sisters Business District, the Sun Ranch Residential District, and the Sun Ranch Tourist Commercial zones – were all proposed by the previous landowner. Comprehensive Plans and Zoning Codes are living documents. Routine adjustments to those documents, whether applicant- or municipally driven, are appropriate to reflect changes to communities, market conditions, new state regulations or other items. Some of central Oregon's most successful land development projects had custom zoning districts that were applicant-initiated. In addition to Sun Ranch, the Old Mill District and NorthWest Crossing in Bend

#### **Skidmore Consulting, LLC**

are examples of development codes written by the landowners in coordination with the regulating bodies.

There were questions about why the text amendment is proposed. The answer lies in the fact that the property owners have a vision to develop the property in a mixed-use fashion consistent with the purpose of the SRTC but there was disagreement about what uses are permissible within the zone. The mix of uses envisioned includes various potential types of overnight accommodation to meet tourist demand, a tap house or similar, food carts, fire pits, a fishing pond, potentially a pickleball court, and other ideas. One of the key components of this vision is the concept of a boutique, higher-end RV Park that caters to the growing sector of the tourism industry that travels in RVs. The existing SRTC zone contains "Lodging Facilities" as a permitted use and the owner felt that term included an RV Park use.

The City was approached about whether an RV Park could be proposed under the "Lodging Facilities" use. Staff explained that because the "RV Park" use is defined in the Sisters Development Code and not listed specifically as a use in the SRTC, "Lodging Facilities" doesn't include the RV Park use. Staff suggested the applicant-initiated text amendment application route as the way to have the RV Park use considered for inclusion in the SRTC. After conversations with staff about the text amendment, there was support to propose other amendments that would clarify uses permissible on site and create a format that is more consistent with other sections of the code.

When looking at the pages of materials submitted, the changes may look to be substantial. However, there are only three new uses proposed (RV Park & Caretaker's Residence, Hostel, and Park). Another use – Retail Establishments limited to 1000 square feet – is more of a clarification of the amusement use that is in the current SRTC. The remainder of the changes are focused on updating the code language and format of the SRTC to be more consistent with the other sections of the Sisters Development Code. One other notable change is that the applicant seeks to remove the 1900 Rural Farm/Ranch House design standards and revert back to the 1880s Western Design Theme that applies in all other commercial zoning districts.

There were some additional questions asked about the proposal. I address those below.

#### Proposed "Lodging Establishment" Term:

The applicant has proposed amending the Sisters Development code to add the term "Lodging Establishment" to provide a consistent, defined term for overnight accommodations in various zoning districts. This definition provides for various approaches to overnight accommodations – from individual cabins to more traditional hotel type structures to "Glamping" options. Other sections of the Sisters Development Code list "Hotel" and "Motel" as permitted uses. However, those terms are not defined in the Sisters Development Code. In initial conversations with staff, there was

#### **Skidmore Consulting, LLC**

recognition that a consistent, defined term would be a benefit in the administration of the Sisters Development Code.

The Merriam-Webster Dictionary defines "Hotel" and "Motel" as such:

Hotel - an establishment that provides lodging and usually meals, entertainment, and various personal services for the public.

Motel - an establishment which provides lodging and parking and in which the rooms are usually accessible from an outdoor parking area.

The applicant is willing to discuss the best approach for resolving this issue so that consistent terms and definitions are used to cover various types of lodging accommodations. The proposed "Lodging Establishment" use and definition were proposed to provide clarity, not create confusion.

#### RV Park and Length of Stay:

There were several questions related to the length of stay that would be permissible with an RV Park use. Although no specific park rules accompany the proposed text amendment, the applicant is willing to consider a length of stay limit as part of this process to address that concern.

This legislative proposal to amend the Sun Ranch Tourist Commercial district has been submitted to the City of Sisters recognizing that the original zoning district was tailored to a vision based on the market realities almost 20 years ago. The intent of the district, however, has not changed. The Sun Ranch Tourist Commercial zone was created to attract tourists, business travelers, and to create a gathering space for visitors to and members of the Sisters community. The proposed amendments seek to update the zone to better meet changing market and community conditions as well as to create a zoning district more consistent with the remainder of the Sisters Development Code.

I appreciate your questions about and your attention to this proposal. We are committed to working with the community to update the Sun Ranch Tourist Commercial zone in a manner that honors the intent of the district, assures compatibility with surrounding uses, and provides flexibility to meet changing market and community conditions.

Don't hesitate to contact me if you have any questions.

### City of Sisters Planning File TA-24-01 Sun Ranch Tourist Commercial District Text Amendment Application Text Amendment Summary Table

Section	Current Language	Proposed Language	Reason for Change
2.12.100 Purpose	The purposof the Sun Ranch Tourist Commercial district is to establish landmark lodging, dining, and recreation destinations and gathering places for business travelers, tourists and the residents of the area. The district is for commercial properties in transition areas between residential, light industrial and commercial areas. This district establishes commercial uses to complement adjacent mixed-use light industrial and residential districts. Special design standards apply to create a rural ranch setting separate from, but compatible with, the 1880s Western Frontier Architectural Design Theme. Another purpose of this district is to provide flexibility for expansion of lodging facilities and improve accessory components of the commercial lodging establishment such as meeting facilities, restaurant, bar, neighborhood market, etc.	overnight accommodations, dining, entertainment, and recreation and to provide gathering space and uses that attract business travelers, tourists and members of the Sisters community alike.	The purpose statement was edited to highlight the focus on tourismbased uses to attract the traveling public and also highlight the focus on creating gathering space for locals as well. The reference to the early 1900s Rural Farm/Ranch House special design standards was removed as the applicant is seeking to revert back to the 1880s Western Design Theme for any built structures.
2.12.200 Applicability	The standards of the Sun Ranch Tourist Commercial district, as provided for in this section, shall apply to those areas designated Sun Ranch Tourist Commercial district on the City's Zoning Map. All structures within the Sun Ranch Tourist Commercial district shall meet the design requirements contained in the Special/Limited Use Standards in this chapter.		The applicability section is not needed to define where the standards of the Sun Ranch Tourist Commercial district apply. Chapter 2.1 Land Use District Administration of the Sisters Development Code explains how regulations apply within the various zoning districts. This was done for consistency with the remainder of the Sisters Development Code. As a result, the numbering protocol for the remaining sections has changed (ie, 2.1.200 is proposed to be the section for "Uses.")
2.12.300 Permitted Uses	A. Permitted uses. Uses permitted in the TC District are listed in Table 2.12.300 with a "P." These uses are allowed if they comply with the development standards and other regulations of this Code. Being listed as a permitted use does not mean that the proposed use will be granted an exception or variance to other regulations of this Code.	2.12.200 Uses  A. Permitted uses. Uses permitted in the TC District are listed in Table 2.12.1 with a "P." These uses are allowed if they comply with the development standards and other regulations of this Code. Being listed as a permitted use does not mean that the proposed use will be granted an exception or variance to other regulations of this Code.	This section is now 2.12.200 versus 2.12.300 due to deletion of the Applicability section. The word "Permitted" was removed from the title for consistency with the rest of Sisters Development Code. The use-table was retitled as 2.12.1 as it is the first table in this section of the zoning district and was changed to contain the correct reference.
2.12.300 Permitted Uses	B. Special Provisions. Uses that are allowed in the TC District subject to special provisions are listed in Table 2.12.300 with an "SP." These uses are allowed if they comply with the special provisions in Chapter 2.15.	B. <u>Special Provisions.</u> Uses that are allowed in the TC District subject to special provisions are listed in Table 2.12.1 with an "SP." These uses are allowed if they comply with the special provisions in Chapter 2.15.	This section is now 2.12.200 versus 2.12.300 due to deletion of the Applicability section. The proposed language updates the table reference.
2.12.300 Permitted Uses	C. Conditional uses. Uses that are allowed in the TC District with approval of a conditional use permit are listed in Table 2.12.300 with either a Minor Conditional Use "MCU" or a Conditional Use "CU." These uses must comply with the criteria and procedures for approval of a conditional use set forth in Chapter 4.4 of this Code.	C. <u>Conditional uses.</u> Uses that are allowed in the TC District with approval of a conditional use permit are listed in Table 2.12.1 with either a Minor Conditional Use "MCU" or a Conditional Use "CU." These uses must comply with the criteria and procedures for approval of a conditional use set forth in Chapter 4.4 of this Code.	This section is now 2.12.200 versus 2.12.300 due to deletion of the Applicability section. The proposed language updates the table reference.
2.12.300 Permitted Uses	D. Similar uses. Similar use determinations shall be made in conformance with the procedures in Chapter 4.8 – Code Interpretations.	NO CHANGE	This section is now 2.12.200 versus 2.12.300.

## STAFF REPORT - ATTACHMENT B ADDENDEM RECOMM 4/24 Exhibit C

Section	Current Language	Proposed Language	Reason for Change
Table 2.12.1	Cottages. The types of cottages are: 1. Studio, one, and two bedroom detached cottage units. 2. Studio, one, and two bedroom attached cottage units (max. 3 units per building)	Deleted the language in this cell.	Removed the "Cottages" use. When the SRTC was initially proposed, the cottages were meant to be units of overnight accommodation. The City now has a specific definition for cottages that refers to small houses used as accessory dwelling units or in master planned cottage developments. The Hotel & Lodging Establishments use is proposed to allow various types of structures to be used for overnight accomodations - including cottage structures or others as explained below.
Table 2.12.1	Lodging Facilities	Hotel & Lodging Establishments	The Lodging Facilities use is not defined in the Sisters Development Code. The applicant proposes the "Hotel & Lodging Establishments" term to provide for the broad range of lodging options that the "Lodging Facilities" term sought to cover including things like traditional hotel structures, cabins, "glamping" type facilities and other types of lodging.
Table 2.12.1	Office	Hostel	The "Office" use is proposed to be deleted as explained further below. The Hostel use is proposed as it is consistent with the purpose statement and was considered to be covered by the Lodging Facilities use. However, "Hostel" is a defined use in the Sisters Development Code and is therefore added as a separate use.
Table 2.12.1	Office	Accessory Uses.	The proposed code language deletes the "Office" use as it was initially envisioned to be an accessory use to a lodging establishment or other permitted use. Offices in conjunction with permitted uses will still be permitted as an "Accessory Use." The zone was never intended to permit stand-alone office buildings. In keeping with the inter-related nature of the Sun Ranch area, office buildings and similar would be in the Sun Ranch Business Park.
Table 2.12.1	Restaurant, bar and food services.	Eating and Drinking Establishments.	The new language is proposed to provide language that is consistent with other sections of the Sisters Development Code. The City has interpretted the "Eating and Drinking Establishments" term to include a wide array of food service and drinking establishments including food carts, food cart lots, and more traditional "brick and morter" food and beverage establishments.
Table 2.12.1	Saunas, steam rooms, hot tubs, exercise equipment facilities and other spa-related facilities.	Accessory Uses.	The proposed updated code deletes the use listed and is replaced by "Accessory Use." The uses listed are accessory to and customary for Hotel & Lodging Establishments.
Table 2.12.1	Amusement Uses (e.g. game rooms and other entertainment) oriented uses primarily for enjoyment by guests staying in the cottages or lodging facilities within the Sun Ranch Tourist Commercial district including, but not limited to, bicycle rentals, canoe rentals and movie rentals, etc.	Retail sales establishment limited to 1000 square feet.	The Amusement Uses was intended to allow for facilities that would appeal to guests of the property - bike rentals, etc. Most amusement uses envisioned for the SRTC are Accessory Uses - like fire pits or seating areas. The retail sales establishment use was proposed to permit a smaller retail use that would appeal to visitors and would allow for rental and sales of recreational or other items.

## STAFF REPORT - ATTACHMENT B ADDENDUM 4EC03014/24 Exhibit C

Section	Current Language	Proposed Language	Reason for Change
Table 2.12.1	Neighborhood Market	Neighborhood Market	The change proposed is to delete the reference to section 2.12.1000 which contained specific regulations for such uses such as hours of operation and special setbacks. The proposed language deletes that section of the code and ties the use back to its definition in Section 1.3 of the Sisters Development Code.
Table 2.12.1	Laundry Establishment focusing on providing for needs of guests staying in the cottages or lodging facilities within the Sun Ranch Tourist Commercial district.	Accessory Uses.	The initial proposed use is a usual and customary accessory use associated with Hotel and Lodging Establishments, Hostels, and RV Parks.
Table 2.12.1	Multi-use trails and paths.	Accessory Uses.	Trails, paths, and walkways are customary and accessory to Hotel & Lodging Establishments, Hostels, RV Parks and commercial zones in general.
Table 2.12.1	Small chapels, ceremonial pavilions and outdoor seating areas. Such uses designed to accommodate occupancies of 300 persons or more shall require a Conditional Use Review.	Accessory Uses.	The applicant is not seeking to permit a chapel onsite (or other houses of worship). Other uses listed as ceremonial pavilions or outdoor seating areas are accessory and customary uses associated with Hotel & Lodging Establishments, Eating and Drinking Establishments and other permissible uses on site.
Table 2.12.1	Decks, docks and other areas to provide enjoyment of the ponds.	Accessory Uses.	The existing language was focused on minor, recreational use of the ponds onsite. The property posesses certificated water rights. These uses are accessory uses customary to properties that contain water features.
Table 2.12.1	Special events/meeting facility, reception hall or community center. Such uses designed to accommodate occupancies of 300 persons or more shall require a Conditional Use Review.	Community Centers and similar uses.	The proposed language uses the same language that is used in other portions of and is defined within the Sisters Development Code. The Conditional Use review is proposed to be removed as community centers are not required to be reviewed through a conditional use process in other commercial districts.
Table 2.12.1	Cideries, Distilleries, Wineries and Breweries	NO CHANGE	
Table 2.12.1	Similar Uses.	NO CHANGE	
Table 2.12.1	Accessory Uses.	NO CHANGE	
Table 2.12.1	Utility Service Lines.	Deleted the use in this cell. No replacement is proposed.	The term was deleted as utility service lines for infrastructure and dry utility services are customary and appurtenant with development of property. There is no reason to call this out as a permissible use nor would it be appropriate to list building foundations or framing as permissible uses.
Table 2.12.1	Prohibited Uses	Prohibited Uses - auto-dependent uses and drive-through facilities.	The Prohibited Uses section of Table 2.12.1 was updated to be consistent with the Use table in the Downtown Commercial District. The existing SRTC zone prohibits "Auto-oriented uses and drive-through uses." Those terms are not defined. The Prohibited Uses section of table 2.12.1 now contains "auto-dependent uses and drive-through uses" both of which are defined in the Sisters Development Code.
Table 2.12.1	Auto-oriented and drive-through uses.	Deleted the language and replaced with better defined terms as explained above.	See the explanation in the cell above.
Table 2.12.1	Telecommunications equipment, other than telecommunication service lines and cell towers.	Deleted the use in this cell. No replacement is proposed.	If the use isn't contained in the permissible uses section of Table 2.12.1 it isn't permissible.
Table 2.12.1	Industrial, residential, and public and institutional uses except as allowed in Table 2.12.300	Deleted the use in this cell. No replacement is proposed.	If the use isn't contained in the permissible uses section of Table 2.12.1 it isn't permissible.

## STAFF REPORT - ATTACHMENT B ADDENDEM RECOMM 4/24 Exhibit C

Section	Current Language	Proposed Language	Reason for Change
2.1.400 Lot Requirements	Lot requirements for the Sun Ranch Tourist Commercial district will be determined by the spatial requirements for that use, associated landscape areas, and off-street parking requirements.	Lot size determined by spatial requirements for proposed use and associated landscaping and parking.	The language was edited to be more concise. The regulations contained in sections 2.12.400 through 2.12.900 are now contained in proposed table 2.12.2.
2.1.500 Height Regulations	No building or structure shall be hereafter erected, enlarged or structurally altered to exceed a height of 30 feet.	30 feet.	The language was edited to be more concise. The Runway Protection Zone regulations are now referenced as such in the Comments/Other Requirements column: "Compliance with the requirements of the Runway Protection Zone is required (See section 2.11)." The regulations contained in sections 2.12.400 through 2.12.900 are now contained in table 2.12.2.
2.1.600 Setbacks and Buffering	All building setbacks within the Sun Ranch Tourist Commercial district shall be measured from the property line to the building wall or foundation, whichever is less. Decks and/or porches greater than 30" in height that require a building permit are not exempt from setback standards. Setbacks for decks and porches are measured from the edge of the deck or porch to the property line. The setback standards listed below apply to primary structures as well as accessory structures. A Variance is required in accordance with Chapter 5.1 to modify any setback standard.	standards.	This language is proposed to be deleted for various reasons. Setbacks are defined in the Sisters Development Code which includes direction on how they are measured. The building code contains regulations about what portions of structures are subject to setbacks. There is no need to reference the variance process here or elsewhere in the Sun Ranch Tourist Commercial district. The regulations contained in sections 2.12.400 through 2.12.900 are now contained in table 2.12.2.
2.12.700 Lot Coverage	There is no maximum lot coverage requirement, except that complying with other sections of this code (landscape and pedestrian circulation, parking, etc.) may preclude full lot coverage for some land uses.		Simplified the language without losing the intent. The regulations contained in sections 2.12.400 through 2.12.900 are now contained in table 2.12.2
2.12.800 Off Street Parking	The off-street parking requirements for uses in the Sun Ranch Tourist Commercial district may be satisfied by off-site parking lots or garages per Chapter 3.3. Parking Location and Shared Parking. Parking requirements for uses are established by Chapter 3.3 – Vehicle and Bicycle Parking, of the Sisters Development Code.	The off-street parking requirements for uses in the Sun Ranch Tourist Commercial district shall meet the standards in Chapter 3.3 – Vehicle and Bicycle Parking.	The language was edited to be more concise. The regulations contained in sections 2.12.400 through 2.12.900 are now contained in table 2.12.2.
2.12.900 Landscape Standards	A minimum of 10 percent of the gross site area of proposed developments shall be landscaped according to Chapter 3.2 of the Sisters Development Code.	No proposed change.	The regulations contained in sections 2.12.400 through 2.12.900 are now contained in table 2.12.2.

## STAFF REPORT - ATTACHMENT B PROJECT RECORD Addendum 1 March 14, 2024

**Exhibit A** 

## Chapter 2.12 – Sun Ranch Tourist Commercial (TC)

#### Sections:

2.12.100	Purpose
2.12.200	<b>ApplicabilityUses</b>
2.12.300	Permitted Uses Development Standards
2.12.400	Lot Requirements Off-Street Parking
2.12.500	Height Regulations
<del>2.12.600</del>	Setbacks and Buffering
2.12.700	Lot Coverage
2.12.800	Off-Street Parking
2.12.900	Landscape Area Standards
2.12.1000	Special Standards for Certain Uses
2 12 1100	Design Thome

#### 2.12.100 Purpose

The purpose of the Sun Ranch Tourist Commercial district is to establish landmark lodging a variety of uses associated with tourism such as options for overnight accommodations, dining, entertainment, and recreation destinations and and to provide gathering places space and uses that attract for business travelers, tourists, and the residents of the areamembers of the Sisters community alike. The district is for commercial properties in transition areas between residential, light industrial and commercial areas. This district establishes commercial uses to complement adjacent mixed use light industrial and residential districts. Special design standards apply to create a rural ranch setting separate from, but compatible with, the 1880s Western Frontier Architectural Design Theme. Another purpose of this district is to provide flexibility for expansion of lodging facilities and improve accessory components of the commercial lodging establishment such as meeting facilities, restaurant, bar, neighborhood market, etc.

#### 2.12.200 Applicability

The standards of the Sun Ranch Tourist Commercial district, as provided for in this section, shall apply to those areas designated Sun Ranch Tourist Commercial district on the City's Zoning Map. All structures within the Sun Ranch Tourist Commercial district shall meet the design requirements contained in the Special/Limited Use Standards in this chapter.

#### 2.12.300-200 Permitted Uses

## Addendum 1 March 14, 2024 Exhibit A

- A. <u>Permitted uses</u>. Uses permitted in the TC District are listed in Table 2.12.300-1 with a "P." These uses are allowed if they comply with the development standards and other regulations of this Code. Being listed as a permitted use does not mean that the proposed use will be granted an exception or variance to other regulations of this Code.
- B. <u>Special Provisions</u>. Uses that are allowed in the TC District subject to special provisions are listed in Table 2.12.300-1 with an "SP." These uses are allowed if they comply with the special provisions in Chapter 2.15.
- C. <u>Conditional uses</u>. Uses that are allowed in the TC District with approval of a conditional use permit are listed in Table 2.12.300-1 with either a Minor Conditional Use "MCU" or a Conditional Use "CU." These uses must comply with the criteria and procedures for approval of a conditional use set forth in Chapter 4.4 of this Code.
- D. <u>Similar uses</u>. Similar use determinations shall be made in conformance with the procedures in Chapter <u>4.8</u> Code Interpretations.

Table 2.12.300-1_Use Table for the Sun Ranch Tourist Commercial District			
	Permitted/Special Provisions/Conditional Uses	Special Use References	
Commercial			
Cottages. The types of cottages are:  1. Studio, one, and two bedroom detached cottage units.  2. Studio, one, and two bedroom attached cottage units (max. 3 units per building).	<b>P</b>	Section <u>2.12.1000</u>	
Lodging facilities Hotel & Lodging Establishments.	P	-	
Office Hostel	Р	-	
Restaurant, bar and food services. Eating and Drinking Establishments	Р	-	

## Addendum 1 March 14, 2024 Exhibit A

#### Table 2.12.300-1 Use Table for the Sun Ranch Tourist Commercial District

Land Use Category	Permitted/Special Provisions/Conditional Uses	Special Use References
Saunas, steam rooms, hot tubs, exercise equipment facilities and other spa-related uses.	P	-
Amusement Uses (e.g. game rooms and other entertainment) oriented uses primarily for enjoyment by guests staying in the cottages or lodging facilities within the Sun Ranch Tourist Commercial district including, but not limited to, bicycle rentals, canoe rentals and movie rentals, etc.Retail sales establishment limited to 1000 square feet.	P	_
Neighborhood Market	P See section 1.3	See Section <u>2.12.1000</u>
Laundry Establishment focusing on providing for needs of guests staying in the cottages or lodging facilities within the Sun Ranch Tourist Commercial district.	₽	See Section <u>2.12.1000</u>
Multi-use trails and paths.	P	-
Small chapels, ceremonial pavilions and outdoor seating areas. Such uses designed to accommodate occupancies of 300 persons or more shall require a Conditional Use Review.	P/CU	-
Decks, docks and other areas to provide enjoyment of the ponds.	₽	-
Special events/meeting facility, reception hall or community center. Such uses designed to accommodate occupancies of 300 persons or more	P <del>/CU</del>	-

## Addendum 1 March 14, 2024 Exhibit A

#### Table 2.12.300-1 Use Table for the Sun Ranch Tourist Commercial District

Land Use Category	Permitted/Special	Special Use
	Provisions/Conditional Uses	References
shall require a Conditional Use Review. Community Centers and similar uses.		
Cideries, Distilleries, Wineries and Breweries	Р	_
RV Park, including caretaker's residence.	P See Section 2.15.1700	
<u>Park</u>	<u>P</u>	
Similar uses.	P See section 4.8 Code Interpretations.	-
Accessory uses.	Р	_
Utility service lines.	P	-
Prohibited Uses <u>– auto-dependent uses and drive</u>	-through facilities.	
Auto-oriented uses and drive-through uses.	Р	
Telecommunications equipment, other than telecommunication service lines and cell towers.	Р	
Industrial, residential, and public and institutional uses except as allowed in Table 2.12.300	Р	

Key: P = Permitted SP = Special Provisions

MCU = Minor Conditional Use Permit CU = Conditional Use Permit

E. <u>Formula Food Establishments</u>. The City of Sisters has developed a unique community character in its commercial districts. The City desires to maintain this unique character and protect the community's economic vitality by ensuring a diversity of businesses with sufficient opportunities for independent entrepreneurs. To meet these objectives, the City does not permit Formula Food Establishments within this zone.

## Addendum 1 March 14, 2024 Exhibit A

#### 2.12.400 300 Lot Requirements Development Standards

Lot requirements for the Sun Ranch Tourist Commercial district will be determined by the spatial requirements for that use, associated landscape areas, and off-street parking requirements The following property development standards shall apply to all land, buildings, structures, and uses in the Sun Ranch Tourist Commercial District.

#### **Table 2.12.2**

Development Standard	Tourist Commercial District	Comments/Other Requirements
Minimum Lot Area	Lot size determined by spatial requirements for proposed use and associated landscaping and parking.	
Height Regulations	30 feet	Compliance with the requirements of the Runway Protection Zone is required  (See section 2.11).
Front Yard Setbacks	At least 10 feet from front property line.	
Side Yard Setbacks	No minimum side yard setback.	
Rear Yard Setbacks	No minimum rear yard setback.	
Lot Coverage	No maximum lot coverage standard but must comply with landscape, parking, and circulation standards.	
Buffering	Any outside storage area including trash/recycling receptables shall be buffered by masonry wall, site obscuring fence or other materials	

#### Addendum 1

### March 14, 2024

#### **Exhibit A**

	compatible with color of primary structures on site.	
Off-Street Parking	The off-street parking requirements for uses in the Sun Ranch Tourist Commercial district shall meet the standards in Chapter 3.3 – Vehicle and Bicycle Parking.	
Landscaping	A minimum of 10 percent of the gross site area shall be landscaped according to section 3.2 Landscaping and Screening.	

#### 2.12.500 Height Regulations

No building or structure shall be hereafter erected, enlarged or structurally altered to exceed a height of 30 feet.

#### 2.12.600 Setbacks and Buffering

All building setbacks within the Sun Ranch Tourist Commercial district shall be measured from the property line to the building wall or foundation, whichever is less.

Decks and/or porches greater than 30" in height that require a building permit are not exempt from setback standards. Setbacks for decks and porches are measured from the edge of the deck or porch to the property line. The setback standards listed below apply to primary structures as well as accessory structures. A Variance is required in accordance with Chapter 5.1 to modify any setback standard.

#### A. Front Yard Setback

New buildings shall be at least ten feet from the front property line except buildings and structures adjacent to Camp Polk Road or Barclay Drive shall have a minimum of a 20 foot setback from the edge of the right of way.

#### B. Side Yard Setback

### Addendum 1 March 14, 2024

#### **Exhibit A**

There is no minimum side yard setback required except where clear vision standards apply. However, structures adjacent to Camp Polk Road or Barclay Drive shall have a minimum of a 20 foot setback from the edge of the right of way. Buildings shall conform to applicable fire and building codes.

#### C. Rear Yard Setback

There is no minimum rear yard setback required except where clear vision standards apply. However, structures adjacent to Camp Polk Road or Barclay Drive shall have a minimum of a 20 foot setback from the edge of the right of way. Buildings shall conform to applicable fire and building codes.

#### D. Buffering

Any outside storage area (including trash/recycling receptacles) associated with a use on any site shall be buffered by masonry wall, site obscuring fencing or other measures using materials that are compatible with the color and materials of the primary buildings on site.

#### 2.12.700 Lot Coverage

There is no maximum lot coverage requirement, except that complying with other sections of this code (landscape and pedestrian circulation, parking, etc.) may preclude full lot coverage for some land uses.

#### 2.12.800 Off-Street Parking

The off-street parking requirements for uses in the Sun Ranch Tourist Commercial district may be satisfied by off-site parking lots or garages per Chapter 3.3. Parking Location and Shared Parking. Parking requirements for uses are established by Chapter 3.3.—Vehicle and Bicycle Parking, of the Sisters Development Code.

#### 2.12.900 Landscape Area Standards

A minimum of 10 percent of the gross site area of proposed developments shall be landscaped according to Chapter 3.2 of the Sisters Development Code.

#### 2.12.1000 Special Standards for Certain Uses

A. Neighborhood Market and Laundry Establishment

A neighborhood market and self-serve laundry establishment shall:

1. Be focused on meeting the needs of the Sun Ranch Mixed Use Community residents, workers and guests.

### Addendum 1

#### March 14, 2024 Exhibit A

- Such uses shall not operate past 10:00 p.m.
- 3. Structures housing such uses shall be setback from Camp Polk Road and Barclay Drive by at least 50 feet.
- 4. Structures housing such uses shall not exceed 1000 square feet, excluding storerooms.


#### B. Cottages

1. A maximum of 30 cottage units are permitted in the Sun Ranch Tourist Commercial Zone.

#### 2.12.1100 Design Theme

A. All structures proposed within the Sun Ranch Tourist Commercial district shall be consistent with the early 1900's Rural Farm/Ranch House design standards outlined below. Figures 2.12.1100 A and B provide illustrations of examples of architectural styles that are consistent with the theme.

- 1. Era. Rural farm and ranches of the early 1900s.
- 2. <u>Architecture</u>. Buildings shall be designed to emulate rural farm and ranch outbuildings of the era. Such buildings typically have simple gable and shed roof forms, small pane wood windows and wooden doors.
- 3. <u>Exterior Materials</u>. Rough sawn boards and/or board and batten walls, rough stone and brick. Dimensional composition shingle roofs.
- 4. Roof Pitches. A majority of 8:12 pitched main roof forms, with 6:12 and 4:12 sheds.



Addendum 1
March 14, 2024
Exhibit A

Figure 2.12.1100 B



#### Addendum 1 March 14, 2024

#### **Exhibit A**

Addition to Chapter 1.3.300 Meaning of Specific Words and Terms

<u>Lodging establishment</u> - any hotel, motel, resort, building, or structure that is used to provide sleeping accommodations to the public for charge.

# STAFF REPORT - ATTACHMENT B PROJECT RECORD Addendum 1 March 14, 2024 Exhibit B

## Chapter 2.12 – Sun Ranch Tourist Commercial (TC)

#### Sections:

2.12.100 Purpose2.12.200 Uses2.12.300 Development Standards2.12.400 Off-Street Parking

#### 2.12.100 Purpose

The purpose of the Sun Ranch Tourist Commercial district is to establish a variety of uses associated with tourism such as options for overnight accommodations, dining, entertainment, and recreation and to provide gathering space and uses that attract business travelers, tourists, and members of the Sisters community alike.

#### 2.12.200 Uses

- A. <u>Permitted uses</u>. Uses permitted in the TC District are listed in Table 2.12.1 with a "P." These uses are allowed if they comply with the development standards and other regulations of this Code. Being listed as a permitted use does not mean that the proposed use will be granted an exception or variance to other regulations of this Code.
- B. <u>Special Provisions</u>. Uses that are allowed in the TC District subject to special provisions are listed in Table 2.12.1 with an "SP." These uses are allowed if they comply with the special provisions in Chapter 2.15.
- C. <u>Conditional uses</u>. Uses that are allowed in the TC District with approval of a conditional use permit are listed in Table 2.12.1 with either a Minor Conditional Use "MCU" or a Conditional Use "CU." These uses must comply with the criteria and procedures for approval of a conditional use set forth in Chapter <u>4.4</u> of this Code.
- D. <u>Similar uses</u>. Similar use determinations shall be made in conformance with the procedures in Chapter <u>4.8</u> Code Interpretations.

# STAFF REPORT - ATTACHMENT B PROJECT RECORD Addendum 1 March 14, 2024 Exhibit B

#### **Table 2.12.1 Use Table for the Sun Ranch Tourist Commercial District**

Land Use Category	Permitted/Special Provisions/Conditional Uses
Commercial	
Hotel & Lodging Establishments.	Р
Hostel	P
Eating and Drinking Establishments	P
Retail sales establishment limited to 1000 square feet.	P
Neighborhood Market	P See section 1.3
Community Centers and similar uses.	P
Cideries, Distilleries, Wineries and Breweries	P
RV Park, including caretaker's residence.	P See Section 2.15.1700
Park	P
Similar uses.	P See section 4.8 Code Interpretations.
Accessory uses.	Р

**Key:** P = Permitted SP = Special Provisions

MCU = Minor Conditional Use Permit CU = Conditional Use Permit

E. <u>Formula Food Establishments</u>. The City of Sisters has developed a unique community character in its commercial districts. The City desires to maintain this unique character and protect the community's economic vitality by ensuring a diversity of businesses with sufficient opportunities for independent entrepreneurs. To meet these objectives, the City does not permit Formula Food Establishments within this zone.

# STAFF REPORT - ATTACHMENT B PROJECT RECORD Addendum 1 March 14, 2024 Exhibit B

#### 2.12.300 Development Standards

The following property development standards shall apply to all land, buildings, structures, and uses in the Sun Ranch Tourist Commercial District.

**Table 2.12.2** 

Development Standard	Tourist Commercial District	Comments/Other Requirements
Minimum Lot Area	Lot size determined by spatial requirements for proposed use and associated landscaping and parking.	
Height Regulations	30 feet	Compliance with the requirements of the Runway Protection Zone is required (See section 2.11).
Front Yard Setbacks	At least 10 feet from front property line.	
Side Yard Setbacks	No minimum side yard setback.	
Rear Yard Setbacks	No minimum rear yard setback.	
Lot Coverage	No maximum lot coverage standard but must comply with landscape, parking, and circulation standards.	
Buffering	Any outside storage area including trash/recycling receptables shall be buffered by masonry wall, site obscuring fence or other materials compatible with color of primary structures on site.	

# STAFF REPORT - ATTACHMENT B PROJECT RECORD

#### Addendum 1 March 14, 2024 Exhibit B

Off-Street Parking	The off-street parking requirements for uses in the Sun Ranch Tourist Commercial district shall meet the standards in Chapter 3.3 – Vehicle and Bicycle Parking.	
Landscaping	A minimum of 10 percent of the gross site area shall be landscaped according to section 3.2 Landscaping and Screening.	

.

# STAFF REPORT - ATTACHMENT B PROJECT RECORD Addendum 1 March 14, 2024 Exhibit B

Addition to Chapter 1.3.300 Meaning of Specific Words and Terms

<u>Lodging establishment</u> - any hotel, motel, resort, building, or structure that is used to provide sleeping accommodations to the public for charge.

## STATE OF OREGON, COUNTY OF DESCHUTES, -ss.

I, JAMES CORNELIUS, being first duly sworn, depose and say that I am the principal clerk of the publication. The Nugget, a newspaper of general circulation printed and published at Sisters in the Aforesaid county and state as defined by ORS 193.010 and ORS 193.020, that the CITY OF SISTERS

a printed copy of which is hereto annexed, was published in the entire issue of said newspaper for / consecutive weeks in the following issues:

Subscribed and sworn to before this

Serving Sisters area since 1976 **Strictly Quality** CCB #16891 • CCB #159020 541-280-9764

John Pierce jpierce@bendbroadband.com

Uncompromising quality. Local and personal. You can trust me. All projects: From new construction to those little projects you don't seem to get to. My team of local subcontractors and I will get it done right, fair, and pain-free so you can make your spouse happy.

#### Call Jared 503-949-9719

HIGH DESERT WOOD CARE Power wash/clean • Complete sanding • Stain & finish • Log home chinking • 10% military discount • Specializing in log home and deck refinishing 541-948-2303

\$100 off decks • \$500 off log homes until April 30



From Ground to Finish Accurate and Efficient 541-604-5169 CCB#233074



Pat Burke LOCALLY OWNED **CRAFTSMAN BUILT** 

CCB: 288388 • 541-588-2062 www.sistersfencecompany.com



Custom Homes Additions - Remodels Residential Building Projects **Becke William Pierce** CCB# 190689 • 541-647-0384 Beckewpcontracting@gmail.com - Advertise with The Nugget -541-549-9941

.com

541-549-1472 • CCB #76888 Drainfield

- Minor & Major Septic Repair
- All Septic Needs/Design & Install

#### **General Excavation**

- Site Preparation
- Rock & Stump Removal
- Pond & Driveway Construction Preparation
- Building Demolition

#### Trucking

- Deliver Top Soil, Sand, Gravel,
- Boulders, Water • Dump Trucks, Transfer Trucks,
- Belly The Whole 9 Yards or 24
- Whatever You Want!

**BANR Enterprises, LLC** Earthwork, Utilities, Grading, Hardscape, Rock Walls Residential & Commercial CCB #165122 • 541-549-6977 www.BANR.net

#### **ROBINSON & OWEN** Heavy Construction, Inc. All your excavation needs

- \*General excavation
- \*Site Preparation
- \*Sub-Divisions
- \*Road Building
- \*Sewer and Water Systems
- \*Underground Utilities
- \*Grading
- \*Sand-Gravel-Rock

Licensed • Bonded • Insured CCB #124327 541-549-1848

> THE NUGGET NEWSPAPER 541.549.9941

#### **604 Heating & Cooling ACTION AIR**

**Heating & Cooling, LLC** Retrofit • New Const • Remodel Consulting, Service & Installs actionairheatingandcooling.com CCB #195556

541-549-6464

### 605 Painting

**EMPIRE PAINTING** 

Interior and Exterior Painting and Staining CCB#180042

541-613-1530 • Geoff Houk **METOLIUS PAINTING LLC** 

Meticulous, Affordable Interior & Exterior 541-280-7040 • CCB# 238067

RONTIER PAINTING ~ ality Painting, Ext. & Int. Refurbishing Decks #131560 • **541-771-5620** ww.frontier-painting.com

#### 6 Landscaping & Yard **Maintenance**

**Landscaping Services** wing, Thatching, Hauling bel Ortega, 541-815-6740



ete landscape construction, g, irrigation installation & 1, pavers/outdoor kitchens, cleanups, fertility & water servation management, excavation.

3 #188594 • LCB #9264 w.vohslandscaping.com 541-515-8462

#### **Alpine** Landscapes

Alpine Landscape Maintenance Walk & driveway snow removal, yard maintenance and cleanup. Text/Call Paul 541.485.2837 alpine.landscapes@icloud.com



**Keeping Sisters Country Beautiful Since 2006** candenursery@gmail.com 541-549-2345

- All You Need Maintenance -Pine needle removal, hauling, mowing, moss removal, edging, raking, weeding, pruning, roofs, gutters, pressure washing. Lic/Bonded/Ins. CCB# 218169

> Need some earth moved? Check out the Nugget's CLASSIFIEDS for professionals to get the job done!

Austin • 541-419-5122

#### **701 Domestic Services**

I & I Crystal Cleaning, LLC Specializing in Commercial, Residential & Vacation Rentals. Licensed, Bonded & Insured. 541-977-1051

**House Cleaning** Sisters & Black Butte Free Consult 503-750-3033

BLAKE & SON - Commercial, **Home & Rentals Cleaning** WINDOW CLEANING! Lic. & Bonded • 541-549-0897

#### **802 Help Wanted**

ShipMate, Inc., a hazardous materials training and consulting company is looking to hire 2 part-time employees to work in our shipping and warehouse department in Sisters. Each position would work 25-30 hours a week. There is some flexibility in hours/days. The job includes working in a small company environment, a positive team-oriented attitude, working with power tools and equipment, and you need to be able to lift 40 pounds. The wage range is \$20 -\$25 per hour depending on experience. Please send an email to laurie@shipmate.com with your resume.

Seeking experienced salesperson who absolutely loves hats and is willing to learn our brands! Please inquire if you meet the following: Outgoing, retail experience, ability to multitask, and eye for detail. Part-time, must be willing to work some weekends. Starting pay is \$18, raise will be considered after 30 days if selling performance shows.

stacey@sistershatsandco.com

**Metolius Meadows in Camp** Sherman is seeking a reliable self-motivated individual to assist in the care and maintenance of our common area grounds and facilities. A good candidate will

have some mechanical knowledge, and carpentry skills. Be a self-starter and willing to work in a variety of daily duties. We offer a competitive starting wage with opportunities to develop a professional skill set. Contact our office at 541-595-2101

#### THREE SISTERS IRRIGATION DISTRICT **Financial Administration** Manager

Full-time with benefits, to oversee District's financials & manage office operations www.tsidweb.org for info admin1@tsidweb.org to apply

#### 803 Work Wanted

**POSITION WANTED;** for Companion Caregiver. Looking for part-time; must be close to Sisters downtown. References upon request. Please call 503-274-0214

SISTERS OREGON NEWS SOURCE www.nuggetnews.com

Breaking News / Road Reports Weather / Letters Editorials / Commentary . . . . .

#### 999 Public Notice NOTICE OF PUBLIC **HEARING**

NOTICE IS HEREBY GIVEN that the Black Butte Ranch Rural Fire Protection District will hold a joint public hearing of its Board of Directors and its Local

Contract Review Board regarding adoption of Public Contracting Rules on the 28th day of March, 2024, at 9:00 a.m. The meeting will be held at the Black Butte Ranch RFPD Fire Station located at 13511 Hawks Beard, Black Butte Ranch, Oregon. To attend the hearing virtually or for questions, contact Jamie Vohs at (541) 595-2288 or

jvohs@blackbutteranchfire.com. The proposed Resolution will replace and update the District's current Public Contracting Rules and exemptions.

The public hearing will be held for the purpose of taking comments on the District's draft findings supporting the exemption of certain classes of special procurements and public improvement contracts from competitive bidding requirements.

#### **NOTICE OF PUBLIC HEARING**

Notice is hereby given that the

City of Sisters Planning

Commission will conduct an

in-person public hearing at

Sisters City Hall, 520 E. Cascade Avenue, Sisters, on March 21, 2024, at 5:30 PM regarding the applications listed below. The hearing will be held in accordance with Sisters Development Code (SDC) Chapter 4.1 and the rules of procedure adopted by the Council and available at City Hall. Prior to the public hearing, written comments may be provided to Sisters City Hall at 520 E. Cascade Avenue, Sisters (mailing address PO Box 39, Sisters, OR 97759) or emailed to mmartin@ci.sisters.or.us. Comments should be directed toward the criteria that apply to this request and must reference the file number. For additional information, please contact Matthew Martin, Principal Planner at (541) 323-5208 or mmartin@ci.sisters.or.us.

The staff report and recommendation to the hearings body will be available for review at least seven (7) days before the hearing. All submitted evidence and materials related to the application are available for inspection at City Hall. Copies of all materials will be available on request at a reasonable cost. The Planning Commission meeting is accessible to the public either in

person or via Zoom online meeting. Meeting information, including the Zoom link, can be found on https:/

/www.ci.sisters.or.us/meetings. PUBLIC HEARING: March 21, 2024, at 5:30 pm FILE #: TA 24-01

APPLICANT: Ernie Larrabee -Lake House Inn, LLC **REQUEST:** Text Amendments to SDC Chapter 1.3 - Definitions and Chapters 2.12 - Sun Ranch Tourist Commercial District. The purpose is to expand and clarify the types of uses allowed in the Sun Ranch Tourist Commercial District and other edits for consistency with the Sisters Development Code.

**APPLICABLE CRITERIA:** 

SDC Chapter 1.3 - Definitions, Chapter 2.12 - Sun Ranch Tourist Commercial District, Chapter 4.1 - Types of Applications and Review Procedures, Chapter 4.7 - Land Use District Map and Text Amendments; City of Sisters Urban Area Comprehensive Plan; and Oregon's Statewide Land Use Goals

### SUDOKU SOLUTION

for puzzle on page 20

П	7	3	6	8	4	9	2	5	1	
П	9	8	5	3	1	2	7	4	6	
P	4	1	2	7	5	6	3	8	9	
	1	9	3	6	2	4	8	7	5	
	2	4	8	5	7	1	9	6	3	
Е	5	6	7	9	8	3	1	2	4	
П	3	5	1	2	6	8	4	9	7	
ŀ	6	2	9	4	3	7	5	1	8	
	8	7	4	1	9	5	6	3	2	

# STAFF REPORT - ATTACHMENT B PROJECT RECORD

# AFFIDAVIT OF MAILING City of Sisters

STATE OF OREGON DESCHUTES COUNTY

I (name) Matthew Martin	, mailed (describe or attach mailing) Measure 56 Notice
of Public Hearing before the Planning Commissic	on for File No. TA 24-01
to the following person(s) at the following	address(es) (describe or attach) See attached list
The mailing was delivered via (hand, post	office, UPS, etc.) Post Office
by N/A	on N/A
the mailing will be postmarked for (date)	April 4, 2024 and will likely reach its
destination before (date) April 9, 2024	according to Matthew Martin .
This instrument was acknowledged before	me on April 4, 2024 , by Matthew Martin
as Principal Planner of	the City of Sisters.

OFFICIAL STAMP
KIMBERLY KEETON
NOTARY PUBLIC - OREGON
COMMISSION NO. 1005034
MY COMMISSION SAPIRES NOVEMBER 04, 2024

Notary Public, State of Oregon

## STAFF REPORT - ATTACHMENT B PROJECT RECORD

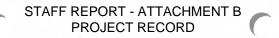
Property Owner Mailing List – 4/18/24 NOPH Measure 56 File No. TA 24-01

Jon Skidmore Skidmore Consulting, LLC 211 NW Wilmington Avenue Bend, OR 97703

Ernie Larrabee Lake House Inn, LLC 160 S Oak Street #147 Sisters, OR 97759

DUTCH PACIFIC PROPERTIES LP PO BOX 3500, PMB 303 Sisters, OR 97759

SWORDFISH CONSULTING LLC 10574 NW HARDING CT PORTLAND, OR 97229





#### NOTICE OF PUBLIC HEARING

#### **MEASURE 56 NOTICE**

THIS IS TO NOTIFY YOU THAT THE CITY OF SISTERS HAS PROPOSED A LAND USE REGULATION THAT MAY AFFECT THE PERMISSIBLE USES OF YOUR PROPERTY AND OTHER PROPERTIES.

The City of Sisters has determined that adoption of this land use regulation may affect the permissible uses of your property and other properties in the affected zone(s), and may change the value of your property. Despite this cautionary language, which is provided to comply with Ballot Measure 56 (now ORS 227.186), the City of Sisters has not determined that property values will be affected in any way as a result of this action.

Notice is hereby given that the City of Sisters Planning Commission will conduct an in-person public hearing at Sisters City Hall, 520 E. Cascade Avenue, Sisters, on <u>April 18, 2024, at 5:30 PM</u> regarding the applications listed below. The hearing will be held according to SDC Chapter 4.1 and the rules of procedure adopted by the Council and available at City Hall.

Prior to the public hearing, written comments may be provided to Sisters City Hall at 520 E. Cascade Avenue, Sisters (mailing address PO Box 39, Sisters, OR 97759) or emailed to <a href="mailto:mmartin@ci.sisters.or.us">mmartin@ci.sisters.or.us</a>. Comments should be directed toward the criteria that apply to this request and <a href="mailto:must reference the file number">must reference the file number</a>. For additional information, please contact Matthew Martin, Principal Planner at (541) 323-5208 or <a href="mailto:mmartin@ci.sisters.or.us">mmartin@ci.sisters.or.us</a>.

The staff report and recommendation to the hearings body will be available for review at least seven (7) days before the hearing. All submitted evidence and materials related to the application are available for inspection at City Hall. Copies of all materials will be available on request at a reasonable cost. The Planning Commission meeting is accessible to the public either in person or via Zoom online meeting. Meeting information, including the Zoom link, can be found on <a href="https://www.ci.sisters.or.us/meetings">https://www.ci.sisters.or.us/meetings</a>.

**PUBLIC HEARING:** April 18, 2024, at 5:30 pm

FILE #: TA 24-01

**APPLICANT:** Ernie Larrabee - Lake House Inn, LLC

LOCATION: All of Sun Ranch Tourist Commercial District Including the Following Properties:

Address: 69013 Camp Polk Road / Tax Map and Lot: 15-10-4 1101 Address: 575 E. Sun Ranch Drive / Tax Map and Lot: 15-10-4BD 1900

Address: Unaddressed / Tax Map and Lot: 15-10-4BD 1901

REQUEST: Text Amendments to the Sisters Development Code Chapter 1.3 (Definitions) and

Chapters 2.12 (Sun Ranch Tourist Commercial District). The purpose is to expand and clarify the types of uses allowed in the Sun Ranch Tourist Commercial District and other edits for consistency with the Sisters Development Code. No land use development is proposed with these amendments. Any subsequent land use development is subject to

the land use review process required by the Sisters Development Code.

**APPLICABLE CRITERIA:** Sisters Development Code (SDC):

Chapter 1.3 - Definitions

Chapter 2.12 – Sun Ranch Tourist Commercial District Chapter 4.1 – Types of Applications and Review Procedures Chapter 4.7 – Land Use District Map and Text Amendments

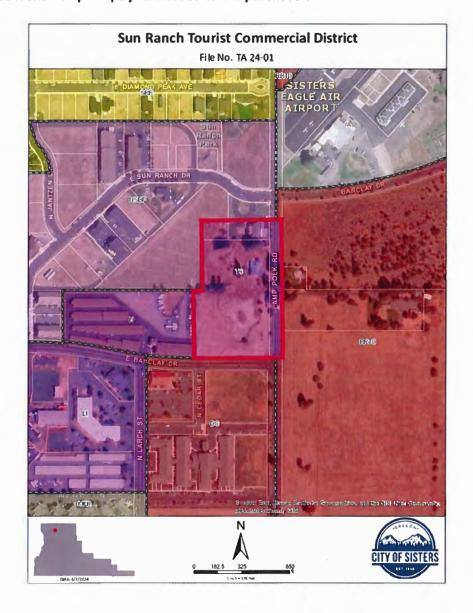
City of Sisters Urban Area Comprehensive Plan

Oregon Statewide Land Use Goals

**PROJECT WEBSITE:** <a href="https://www.ci.sisters.or.us/community-development/page/text-amendments-sun-ranch-tourist-commercial-district-%C2%A0">https://www.ci.sisters.or.us/community-development/page/text-amendments-sun-ranch-tourist-commercial-district-%C2%A0</a>

Questions or concerns regarding this application should be directed to the Community Development Department at Sisters City Hall. The Planning Commission will consider the staff report all other written and oral testimony and forward a recommendation to the City Council for Council's ultimate approval. The decision criteria and process will occur according to Development Code Chapter 4.1 Procedures and all other applicable Development Code requirements. Failure to raise an issue in person, or by letter before or during the issuance of the decision, or failure to provide statements of sufficient evidence to afford the decision-makers an opportunity to respond to the issue, may preclude an appeal based on that issue with the State Land Use Board of Appeals. All evidence relied upon by staff to make this decision is in the public record and is available for public review at the Sisters City Hall, 520 E. Cascade Avenue, Sisters, Oregon. Copies of this evidence can be obtained at a reasonable cost from the City. TTY services can be made available. Please contact Assistant City Manager Kerry Prosser at 541-323-5213 for accommodations to be made. The Sisters City Hall building is a handicapped accessible facility.

\*Notice to mortgagee, lienholder, vendor or seller: City of Sisters Development Code requires that if you receive this notice it shall be promptly forwarded to the purchaser.





# **AFFIDAVIT OF MAILING City of Sisters**

STATE OF OREGON DESCHUTES COUNTY

I (name) Matthew Martin	, mailed (describe or attach mailing)Notice
of Public Hearing before the Planning Commissi	on for File No. TA 24-01
to the following person(s) at the following	g address(es) (describe or attach) See attached list
The mailing was delivered via the release	Post Office
The mailing was delivered via (hand, post	on N/A
the mailing will be postmarked for (date)	April 4, 2024 and will likely reach its
destination before (date) April 9, 2024	according to Matthew Martin .
This instrument was acknowledged before	e me on April 4, 2024 by Matthew Martin
as Principal Planner of	the City of Sisters.

OFFICIAL STAMP
KIMBERLY KEETON
NOTARY PUBLIC - OREGON
COMMISSION NO. 1008034
MY COMMISSION EXPIRES NOVEMBER 04, 2024

Notary Public, State of Oregon

# STAFF REPORT - ATTACHMENT B PROJECT RECORD Participant Mailing List - 4/18/24 NOPh File No. TA 24-01

Tom and Joy Newman P.O. Box 2271 Sisters, OR 97759

Lisa Nicol 69127 Chestnut Place Sisters, OR 97759

Luisa Stevens 69742 W Meadow Pkwy Sisters, OR 97759

Jeremy Davis 68880 Chestnut Dr Sisters, OR 97759

Tess Gardner PO Box 2117 Sisters, OR 97759

Craig Pfeiffer 68929 Bay Place Sisters, OR 97759

Craig & Wendy Rullman 69128 Bay Drive Sisters, OR 97759

Scott Hallenberg 15651 National Forest Ln Sisters, OR 97759

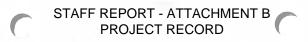
Jim Greer 527 S Fir Street Sisters, OR 97759

Charlie Stephens 1086 W Collier Glacier Drive Sisters, OR 97759

Linda Warnholtz 269 N Wheeler Loop Sisters, OR 97759

David Bachtel 1310 W. Hill Avenue Sisters, OR 97759 Zenia Kuzma 914 E. Horseback Trail Sisters, OR 97759

Elsie Wolf 69700 Lake Dr. Sisters, OR 97759





#### NOTICE OF PUBLIC HEARING

Notice is hereby given that the City of Sisters Planning Commission will conduct an in-person public hearing at Sisters City Hall, 520 E. Cascade Avenue, Sisters, on <u>April 18, 2024, at 5:30 PM</u> regarding the applications listed below. The hearing will be held according to SDC Chapter 4.1 and the rules of procedure adopted by the Council and available at City Hall.

Prior to the public hearing, written comments may be provided to Sisters City Hall at 520 E. Cascade Avenue, Sisters (mailing address PO Box 39, Sisters, OR 97759) or emailed to <a href="mailto:mmartin@ci.sisters.or.us">mmartin@ci.sisters.or.us</a>. Comments should be directed toward the criteria that apply to this request and <a href="mailto:must reference the file number">must reference the file number</a>. For additional information, please contact Matthew Martin, Principal Planner at (541) 323-5208 or <a href="mailto:mmartin@ci.sisters.or.us">mmartin@ci.sisters.or.us</a>.

The staff report and recommendation to the hearings body will be available for review at least seven (7) days before the hearing. All submitted evidence and materials related to the application are available for inspection at City Hall. Copies of all materials will be available on request at a reasonable cost. The Planning Commission meeting is accessible to the public either in person or via Zoom online meeting. Meeting information, including the Zoom link, can be found on <a href="https://www.ci.sisters.or.us/meetings">https://www.ci.sisters.or.us/meetings</a>.

PUBLIC HEARING: April 18, 2024 at 5:30 pm

FILE #: TA 24-01

APPLICANT: Ernie Larrabee - Lake House Inn, LLC

**LOCATION:** All of Sun Ranch Tourist Commercial District Including the Following Properties:

Address: 69013 Camp Polk Road / Tax Map and Lot: 15-10-4 1101 Address: 575 E. Sun Ranch Drive / Tax Map and Lot: 15-10-4BD 1900

Address: Unaddressed / Tax Map and Lot: 15-10-4BD 1901

Address: Offaddressed / Tax Map and Lot: 15-10-48D 1901

**REQUEST:** Text Amendments to the Sisters Development Code Chapter 1.3 (Definitions) and Chapter

2.12 (Sun Ranch Tourist Commercial District). The purpose is to expand and clarify the types of uses allowed in the Sun Ranch Tourist Commercial District and other edits for consistency with the Sisters Development Code. No land use development is proposed with these amendments. Any subsequent land use development is subject to the land use

review process required by the Sisters Development Code.

**APPLICABLE CRITERIA:** Sisters Development Code (SDC):

Chapter 1.3 – Definitions

Chapter 2.12 – Sun Ranch Tourist Commercial District Chapter 4.1 – Types of Applications and Review Procedures Chapter 4.7 – Land Use District Map and Text Amendments

City of Sisters Urban Area Comprehensive Plan

Oregon Statewide Land Use Goals

PROJECT WEBSITE: <a href="https://www.ci.sisters.or.us/community-development/page/text-amendments-sun-">https://www.ci.sisters.or.us/community-development/page/text-amendments-sun-</a>

ranch-tourist-commercial-district-%C2%A0

## STAFF REPORT - ATTACHMENT B PROJECT RECORD

Questions or concerns regarding this application should be directed to the Community Development Department at Sisters City Hall. The Planning Commission will consider the staff report all other written and oral testimony and forward a recommendation to the City Council for Council's ultimate approval. The decision criteria and process will occur according to Development Code Chapter 4.1 Procedures and all other applicable Development Code requirements. Failure to raise an issue in person, or by letter before or during the issuance of the decision, or failure to provide statements of sufficient evidence to afford the decision-makers an opportunity to respond to the issue, may preclude an appeal based on that issue with the State Land Use Board of Appeals. All evidence relied upon by staff to make this decision is in the public record and is available for public review at the Sisters City Hall, 520 E. Cascade Avenue, Sisters, Oregon. Copies of this evidence can be obtained at a reasonable cost from the City. TTY services can be made available. Please contact Assistant City Manager Kerry Prosser at 541-323-5213 for accommodations to be made. The Sisters City Hall building is a handicapped accessible facility.

\*Notice to mortgagee, lienholder, vendor or seller: City of Sisters Development Code requires that if you receive this notice it shall be promptly forwarded to the purchaser.

